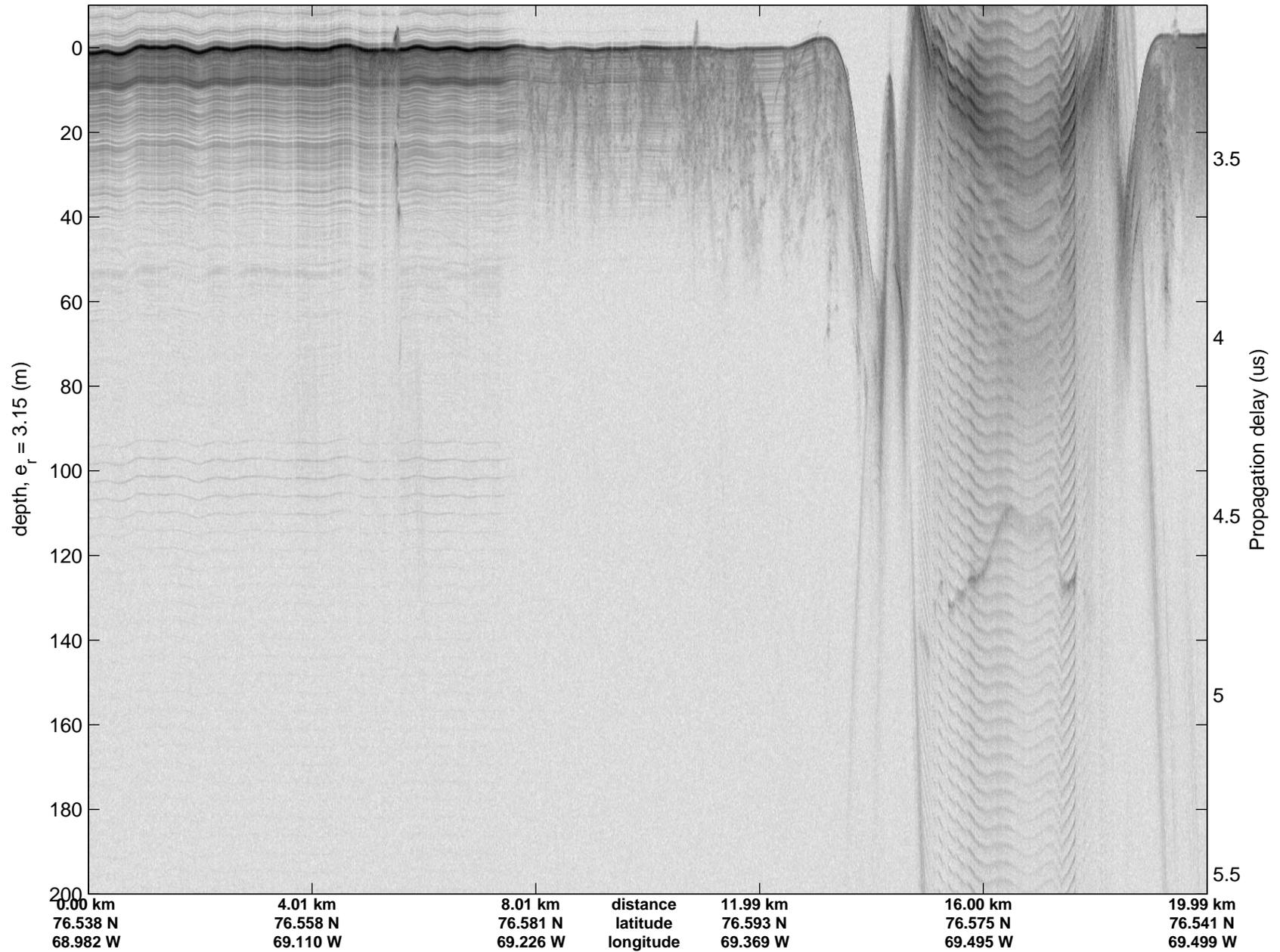
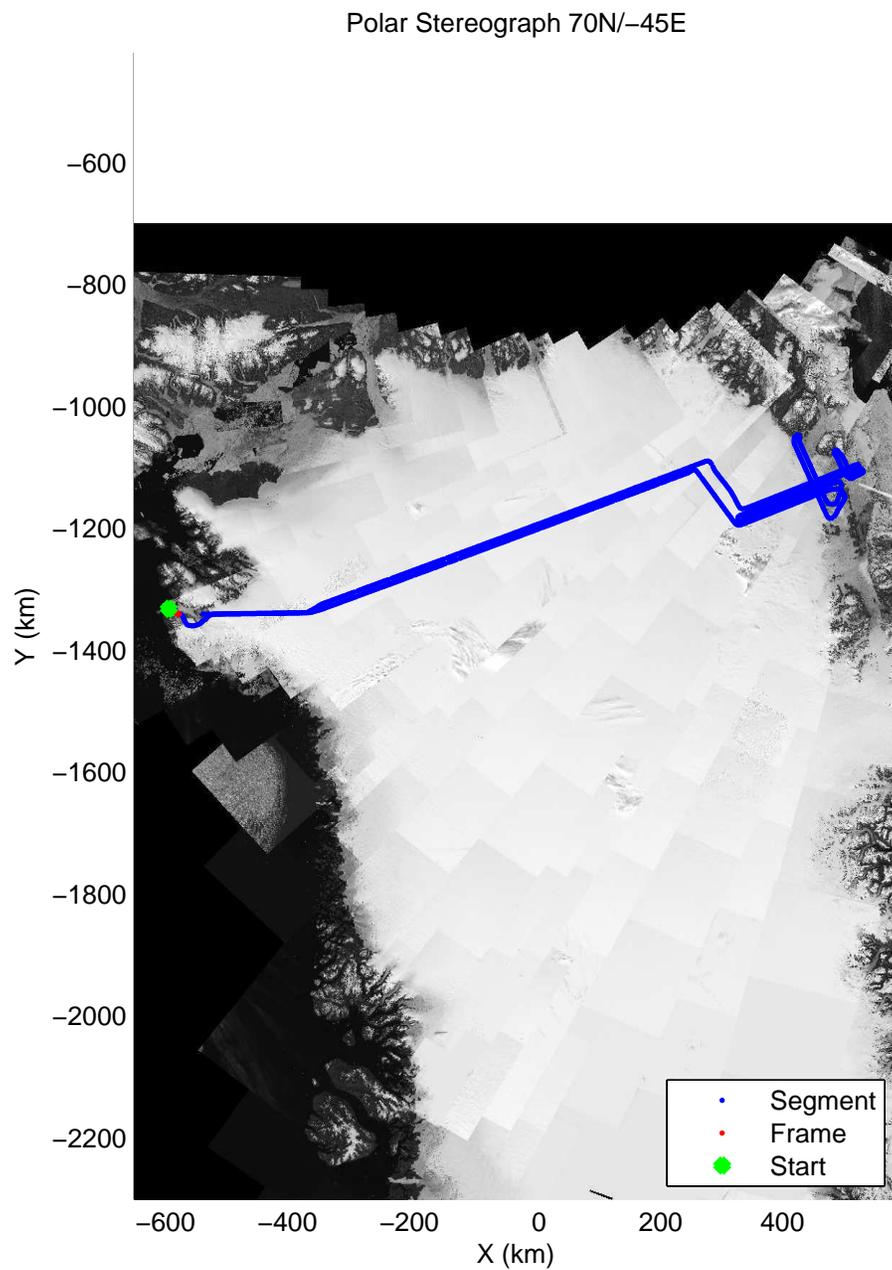

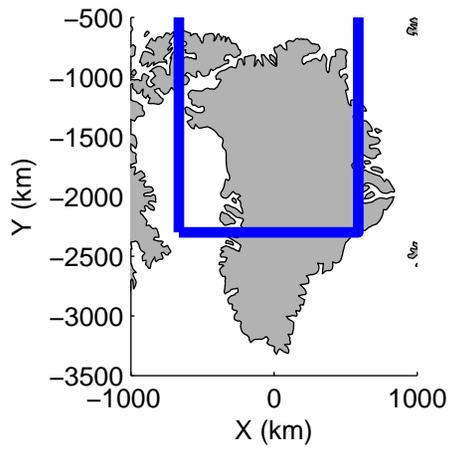



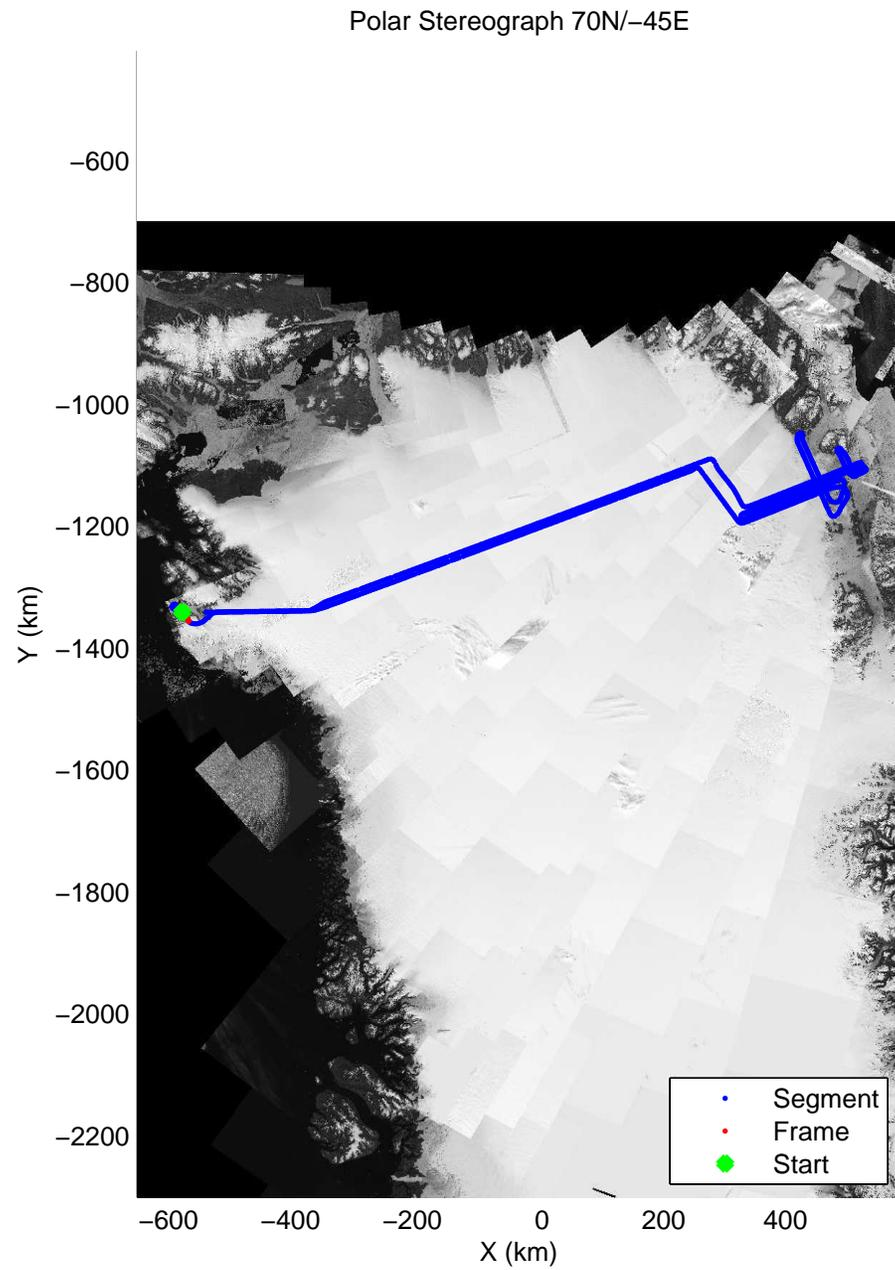

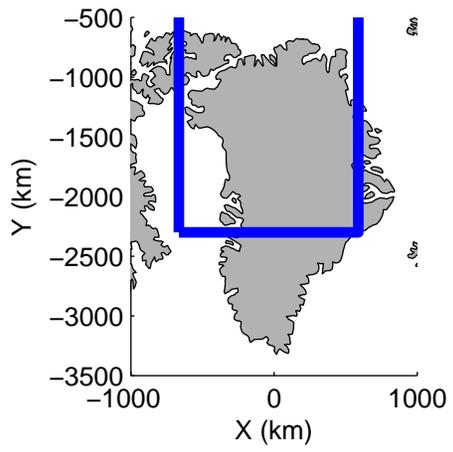
accum 2011_Greenland_P3: "NEIS 04" 20110502_01_001: 11:02:52.1 to 11:05:52.1 GPS






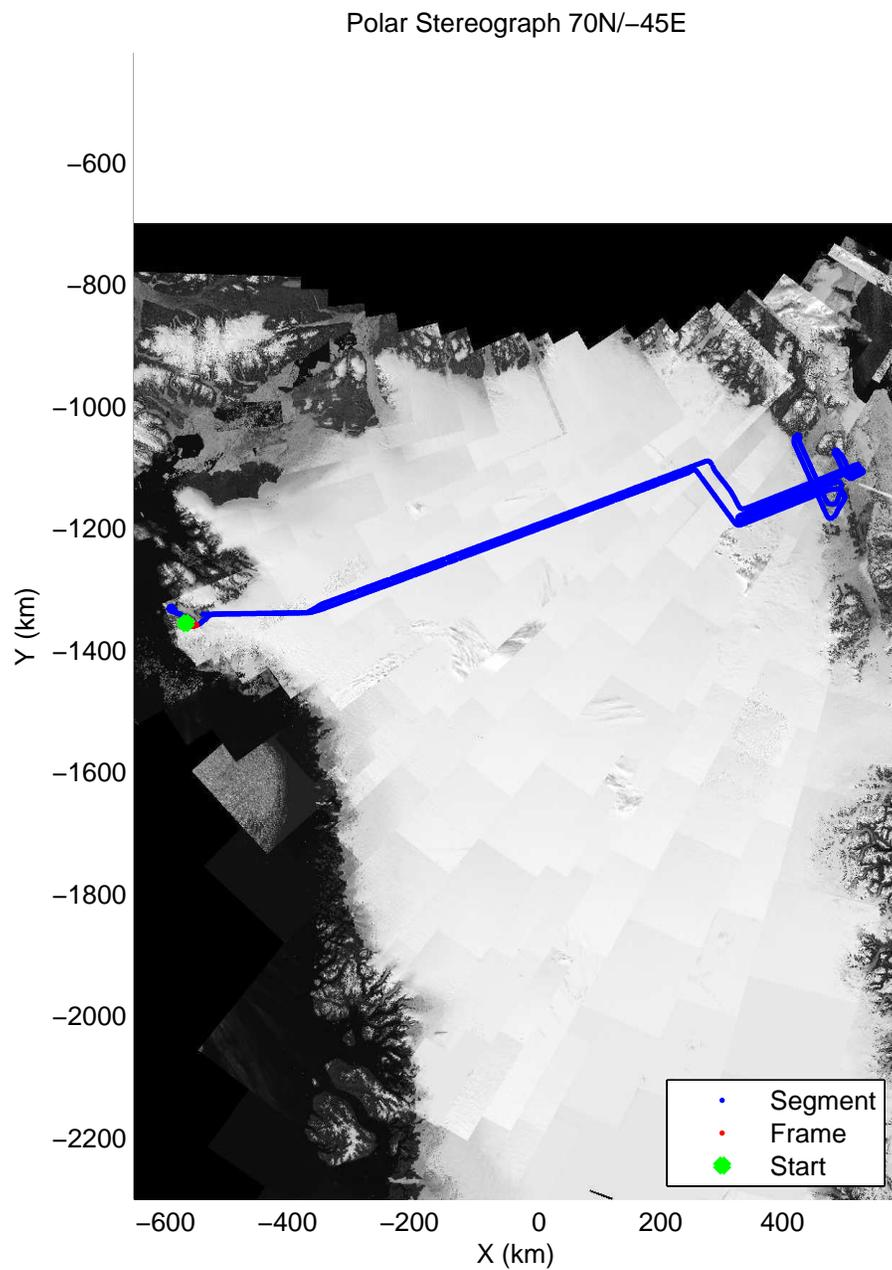
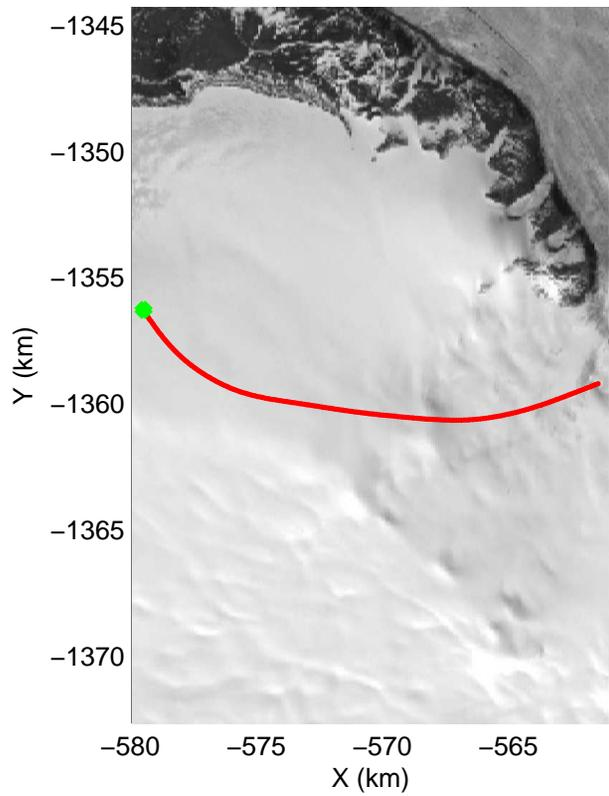
accum 2011_Greenland_P3: "NEIS 04" 20110502_01_002: 11:05:52.3 to 11:09:03.9 GPS






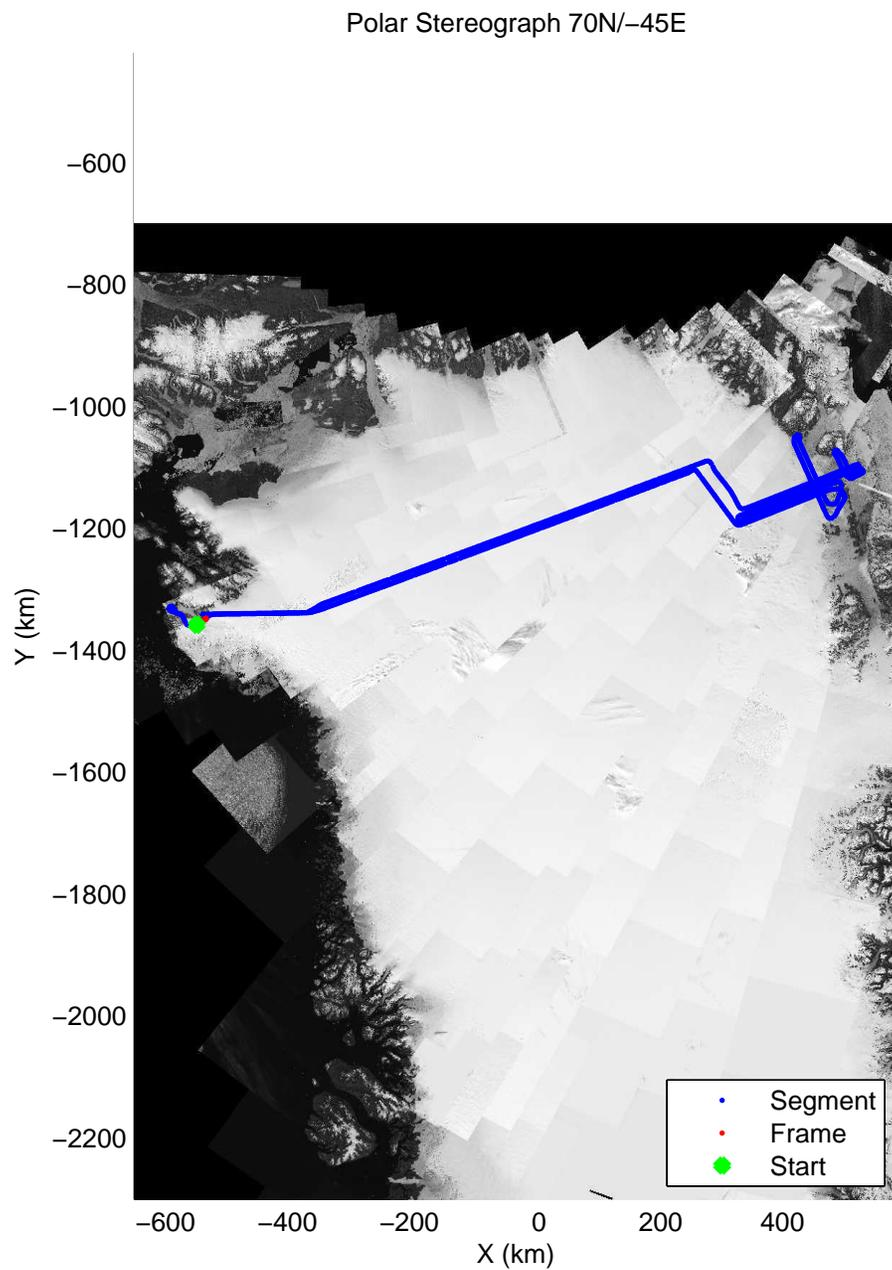
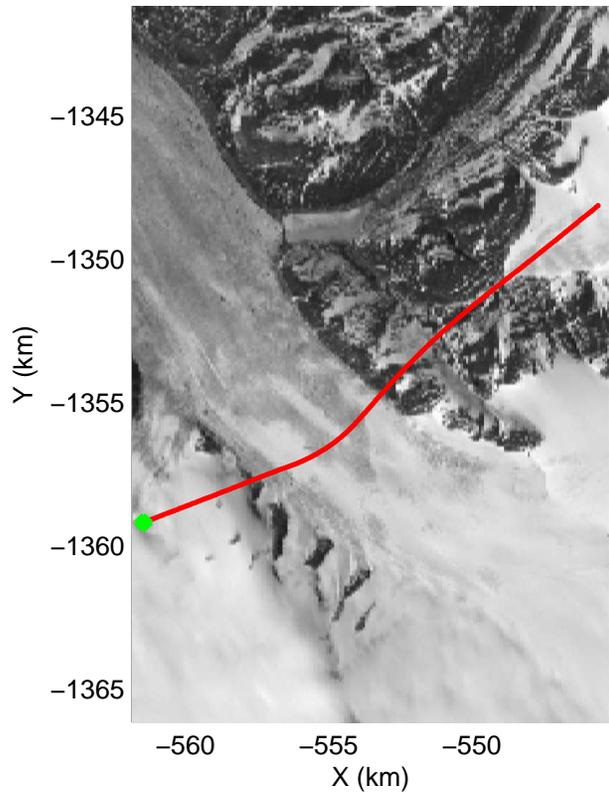
accum 2011_Greenland_P3: "NEIS 04" 20110502_01_003: 11:09:04.1 to 11:12:09.4 GPS






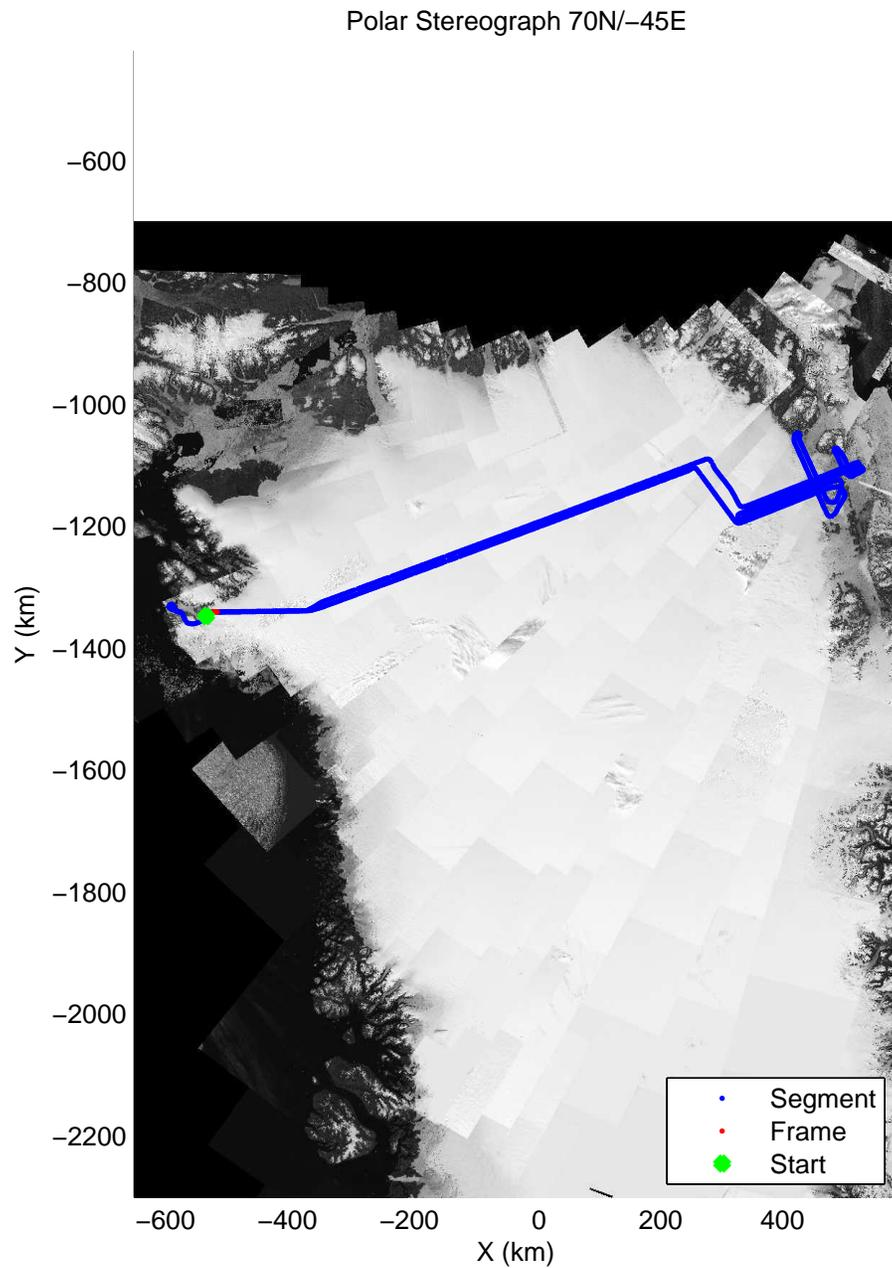

accum 2011_Greenland_P3: "NEIS 04" 20110502_01_004: 11:12:09.5 to 11:14:59.5 GPS






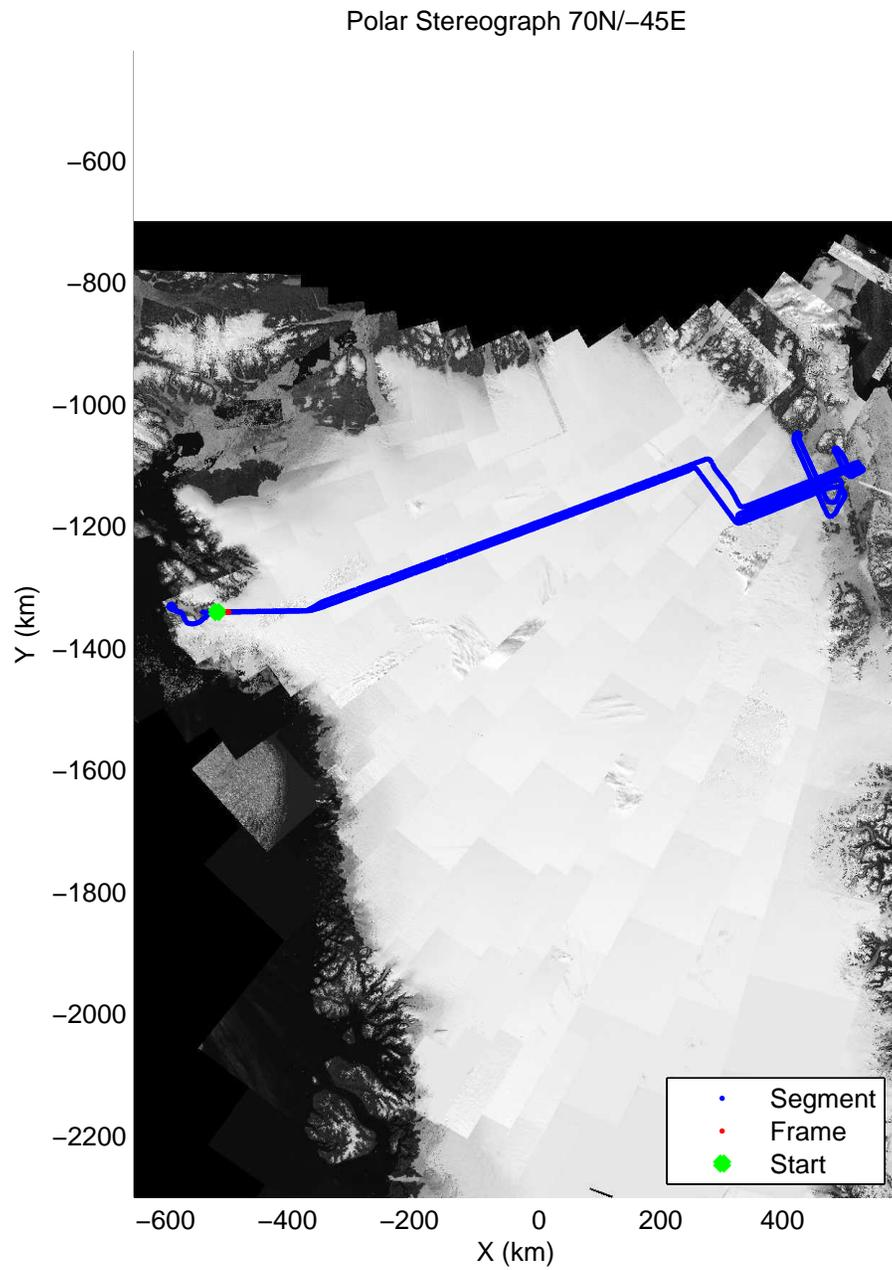

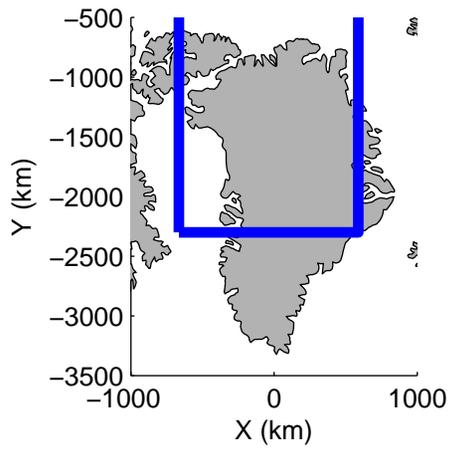
accum 2011_Greenland_P3: "NEIS 04" 20110502_01_005: 11:14:59.7 to 11:17:39.9 GPS






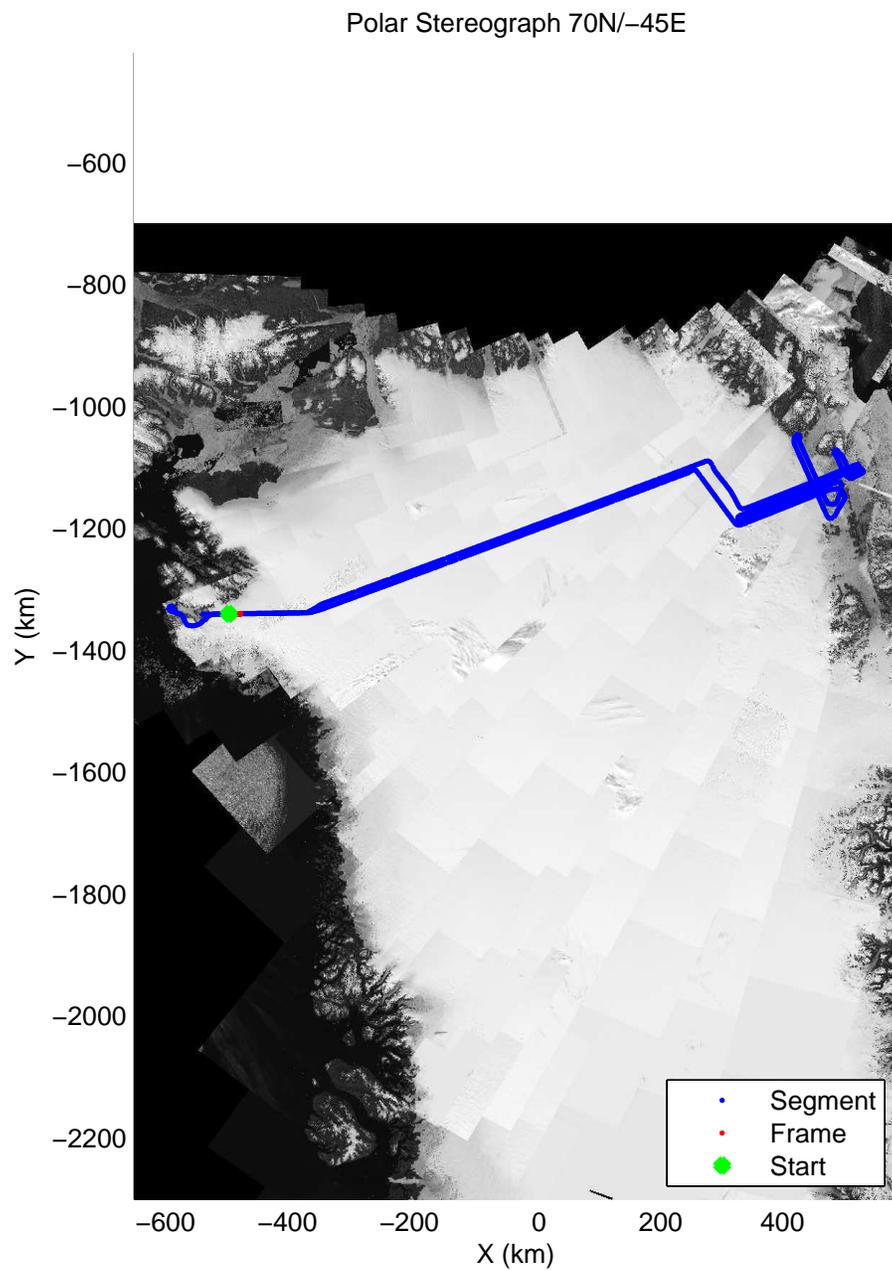

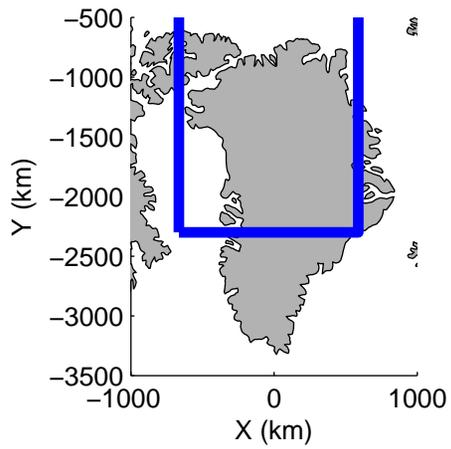
accum 2011_Greenland_P3: "NEIS 04" 20110502_01_006: 11:17:40.0 to 11:20:15.8 GPS






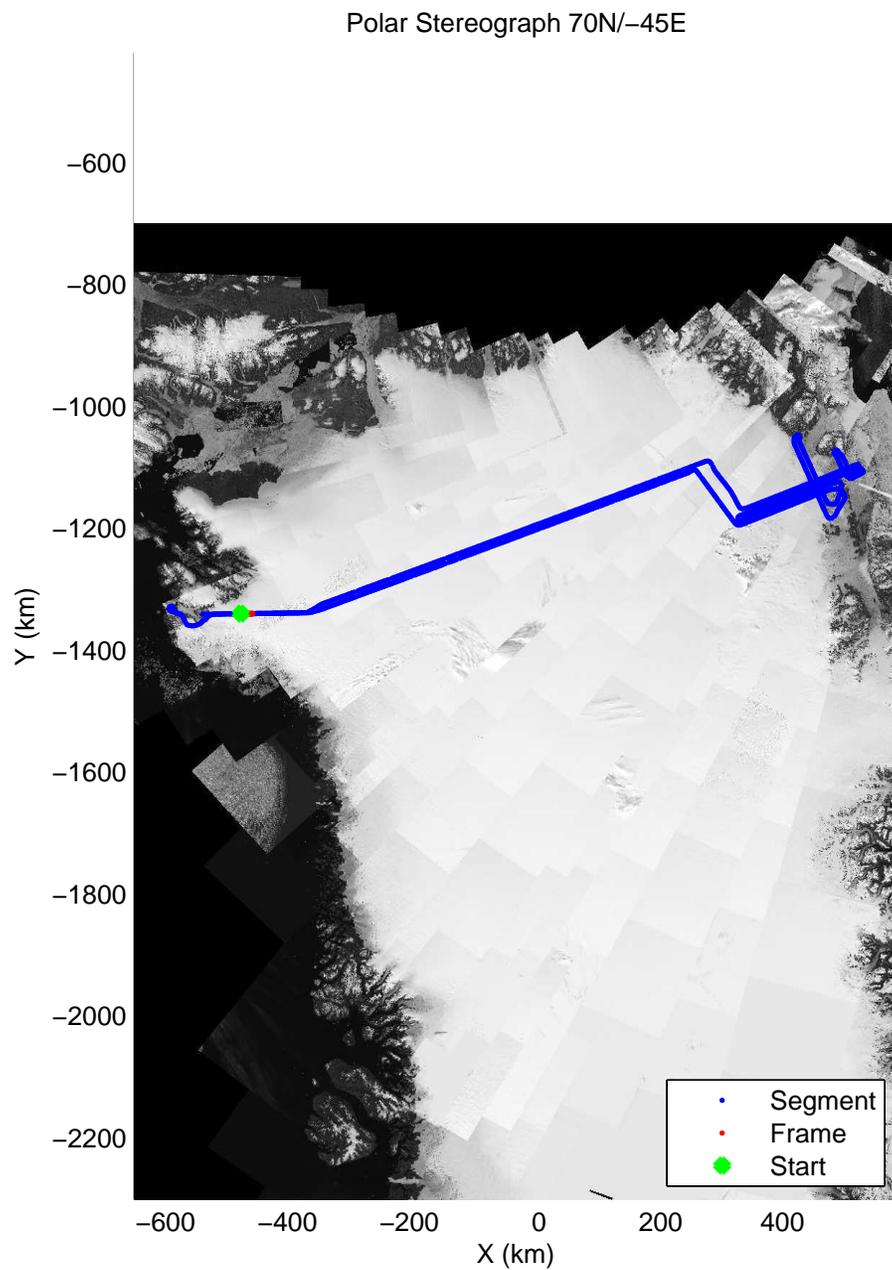

accum 2011_Greenland_P3: "NEIS 04" 20110502_01_007: 11:20:16.0 to 11:22:40.8 GPS






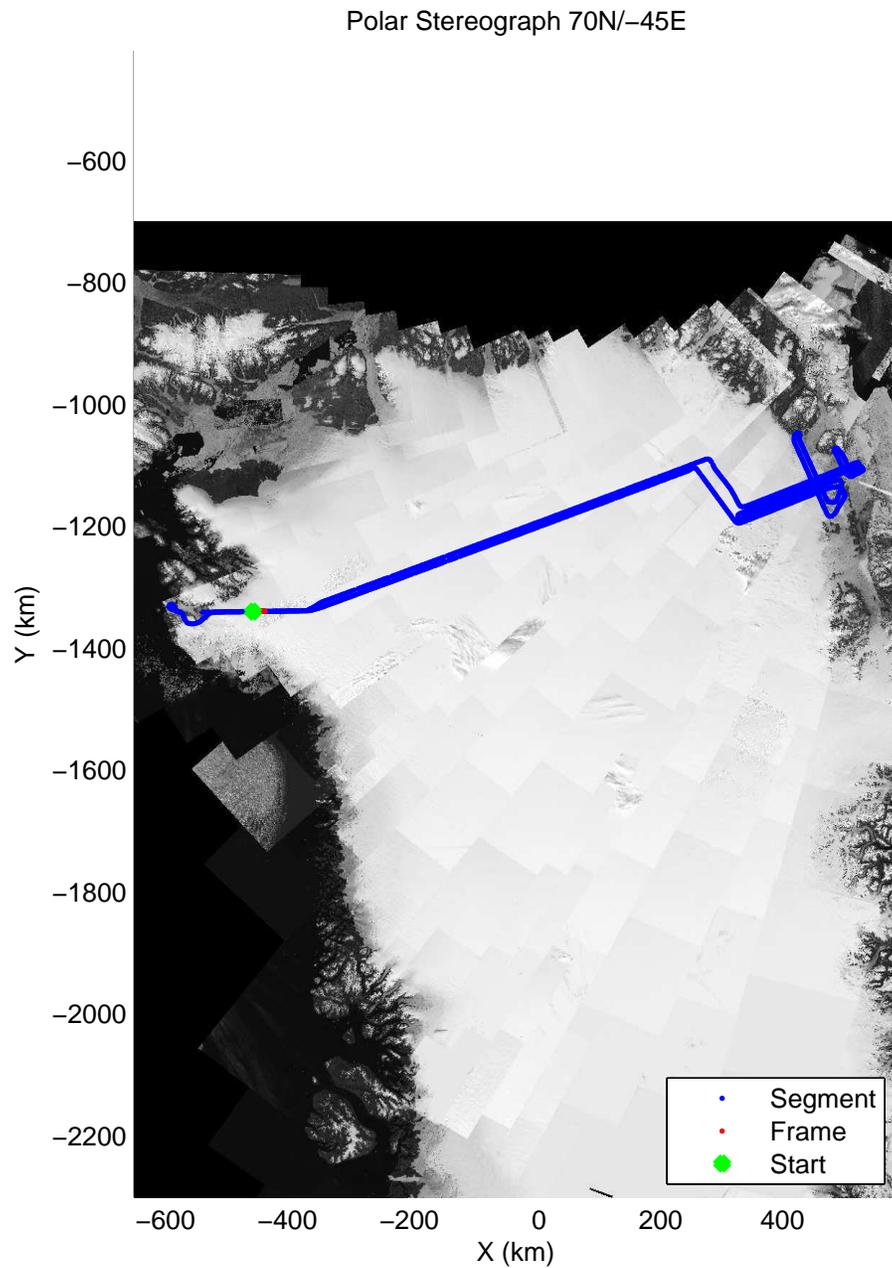
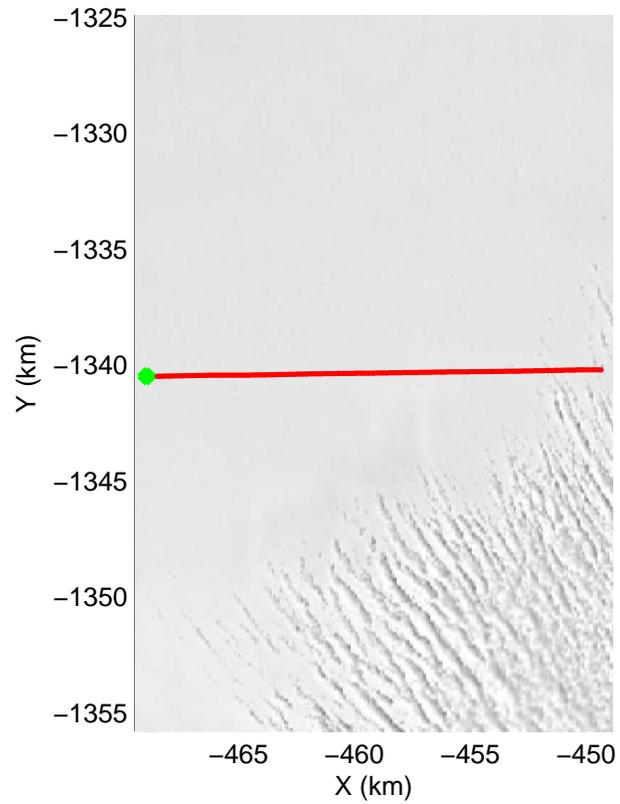
accum 2011_Greenland_P3: "NEIS 04" 20110502_01_008: 11:22:40.9 to 11:25:33.1 GPS






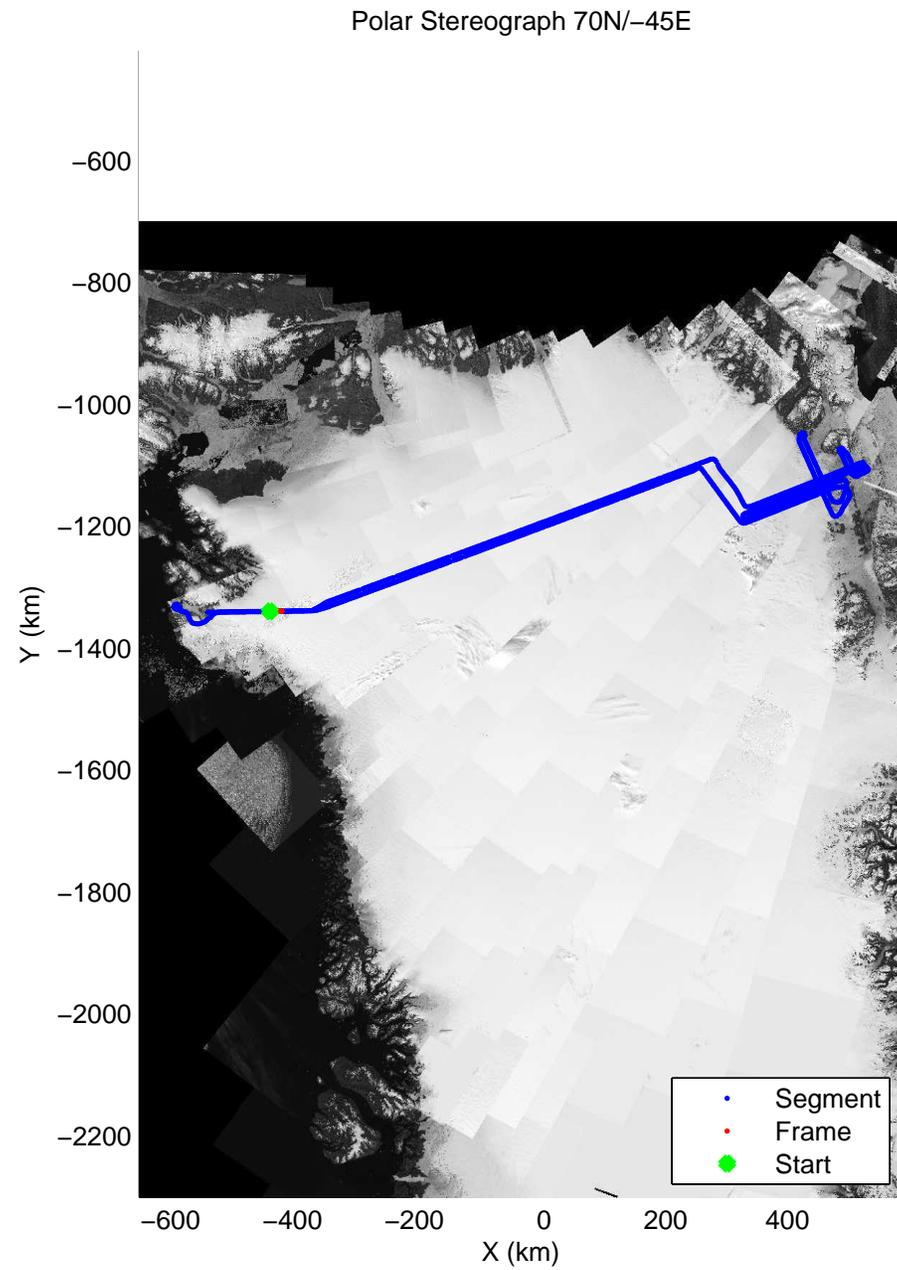
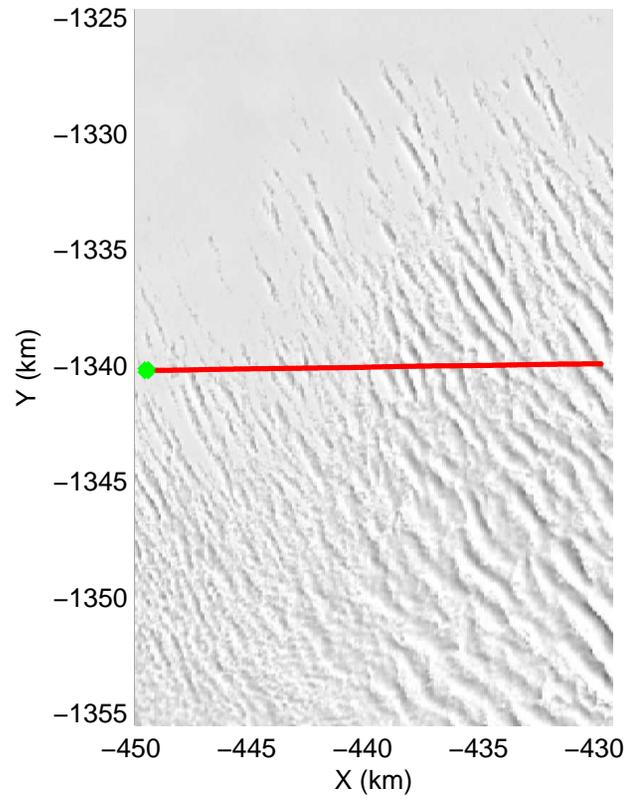

accum 2011_Greenland_P3: "NEIS 04" 20110502_01_009: 11:25:33.3 to 11:28:23.0 GPS






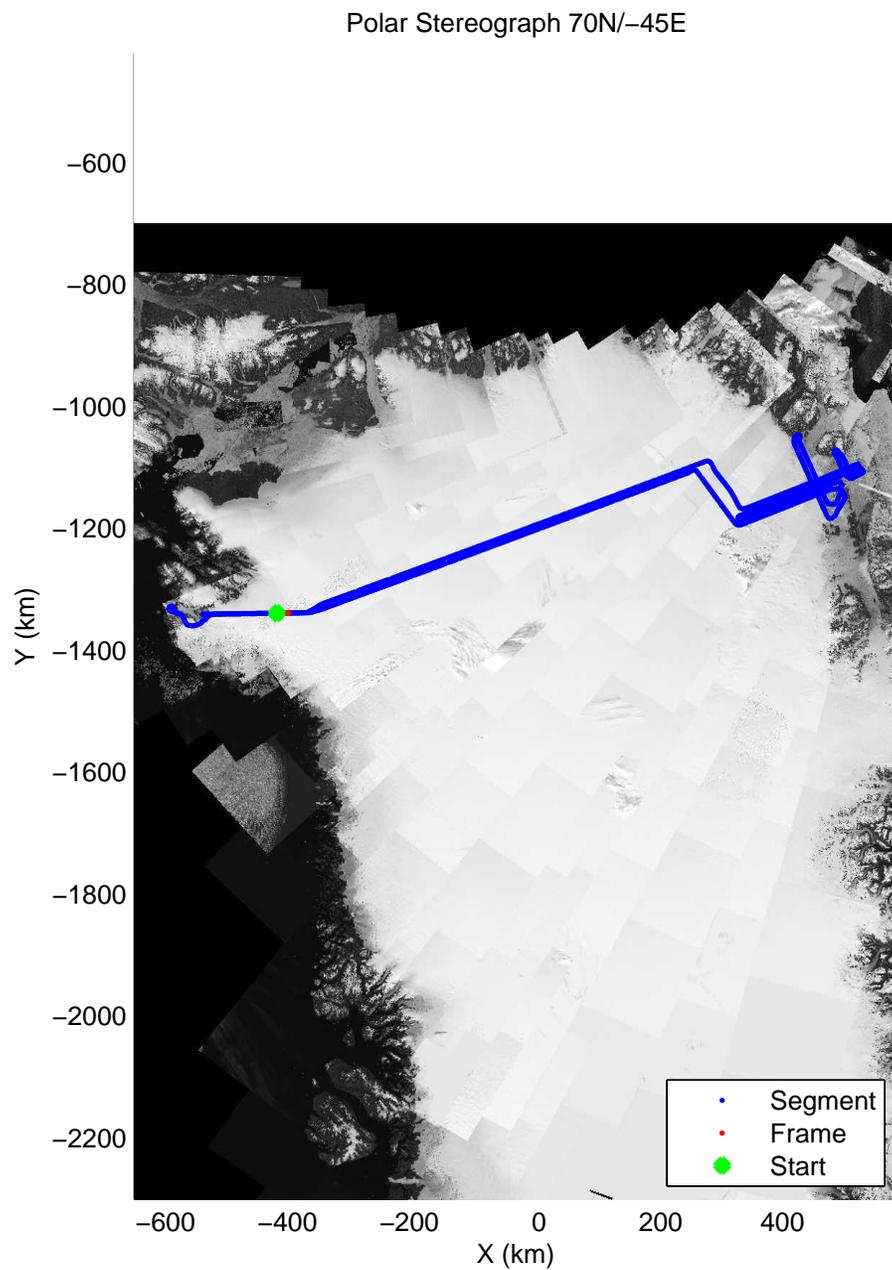
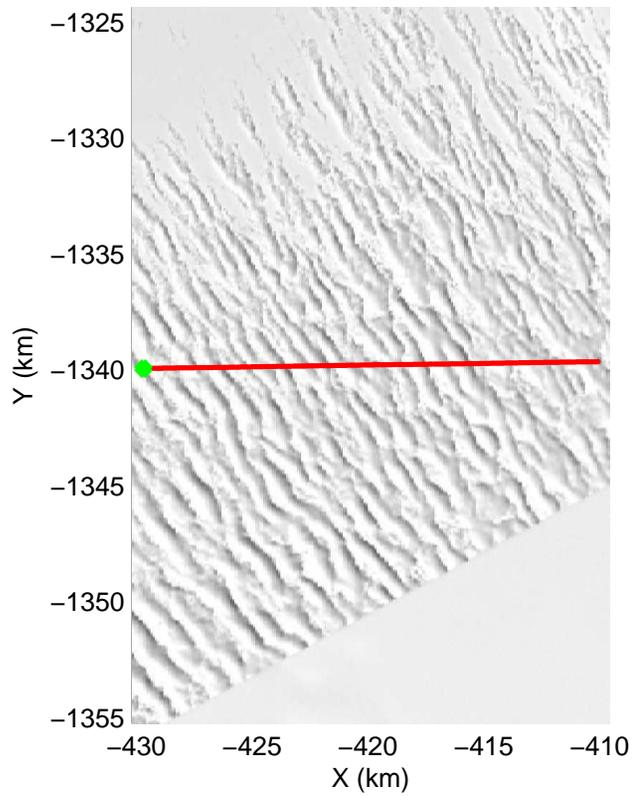
accum 2011_Greenland_P3: "NEIS 04" 20110502_01_010: 11:28:23.2 to 11:31:05.6 GPS






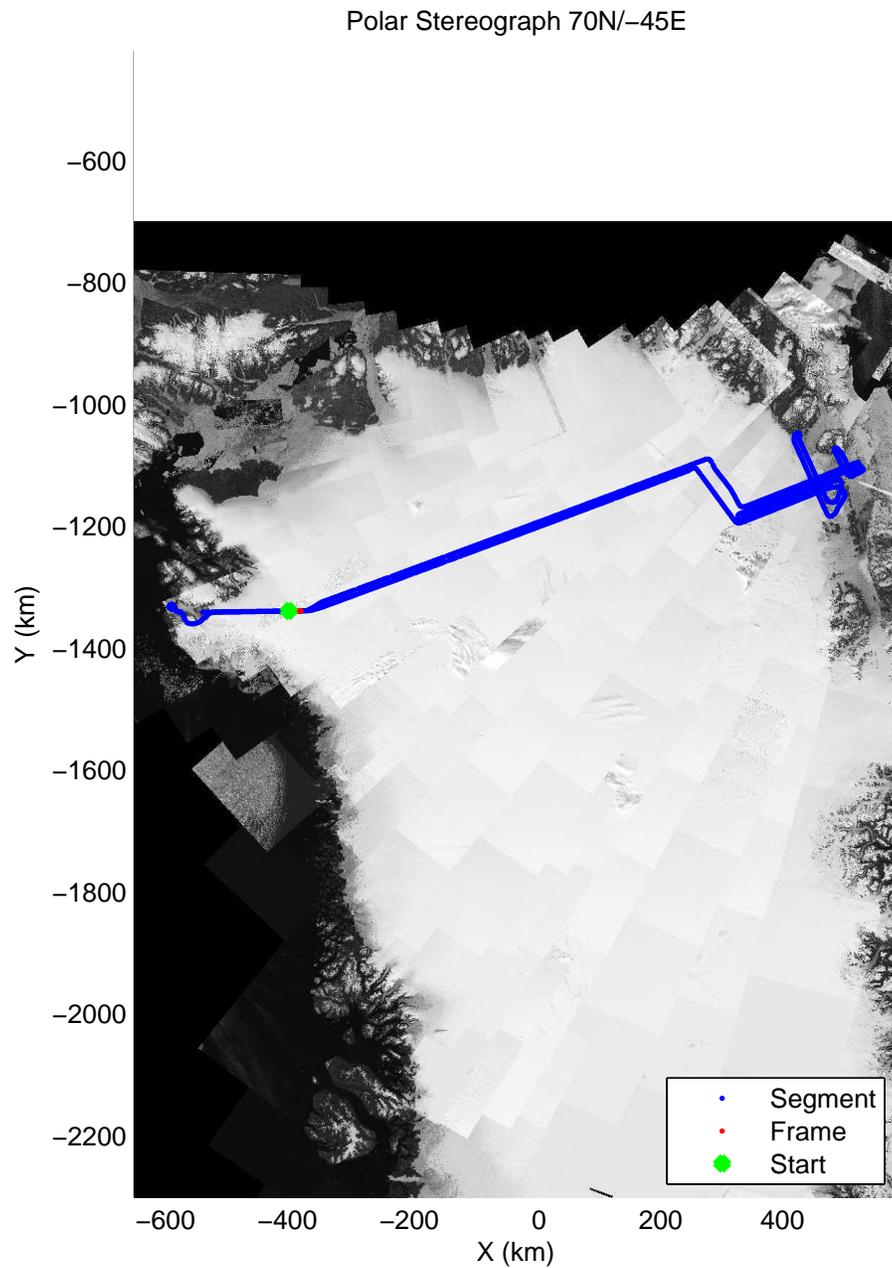
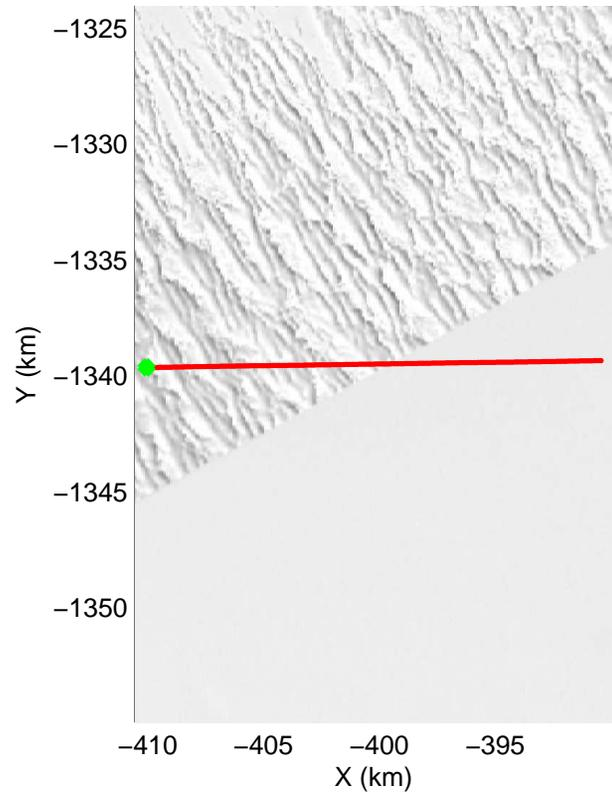
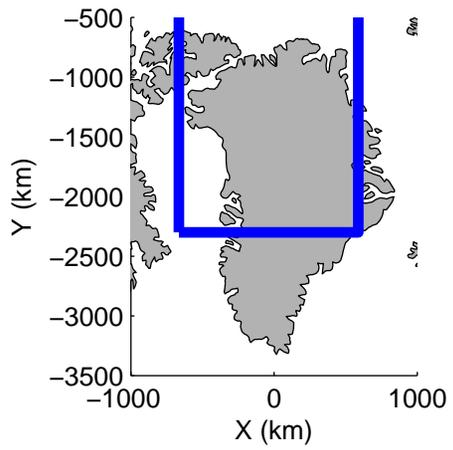
accum 2011_Greenland_P3: "NEIS 04" 20110502_01_011: 11:31:05.8 to 11:33:43.3 GPS






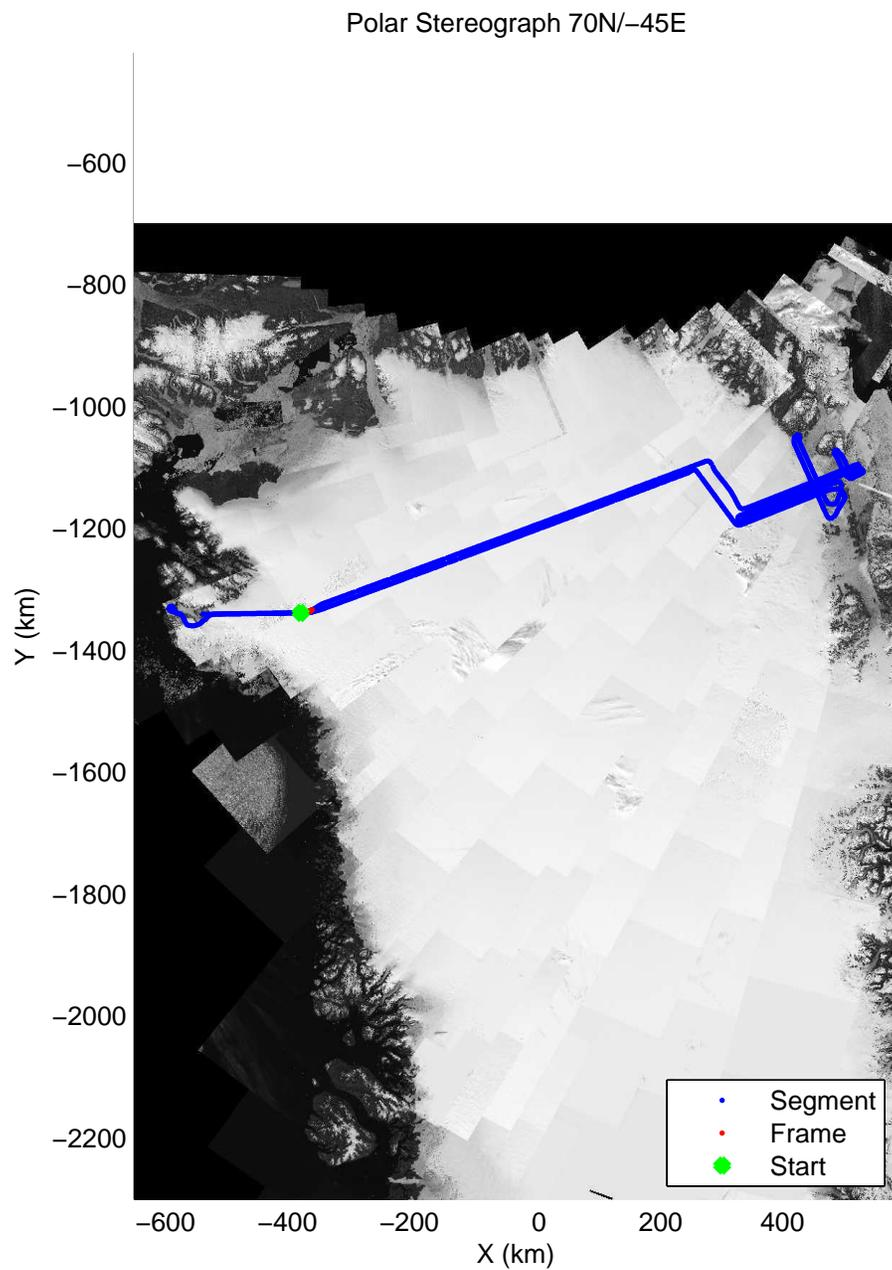
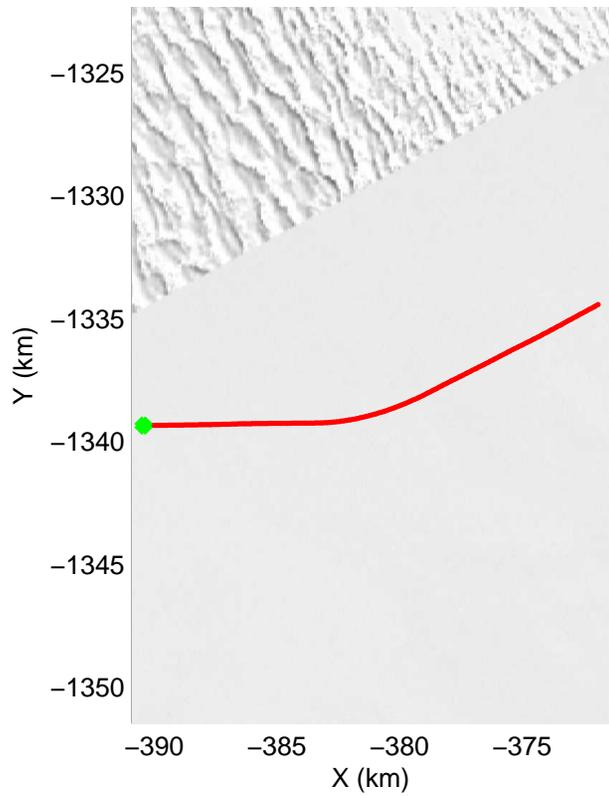
accum 2011_Greenland_P3: "NEIS 04" 20110502_01_012: 11:33:43.4 to 11:36:20.4 GPS






accum 2011_Greenland_P3: "NEIS 04" 20110502_01_013: 11:36:20.6 to 11:38:53.5 GPS




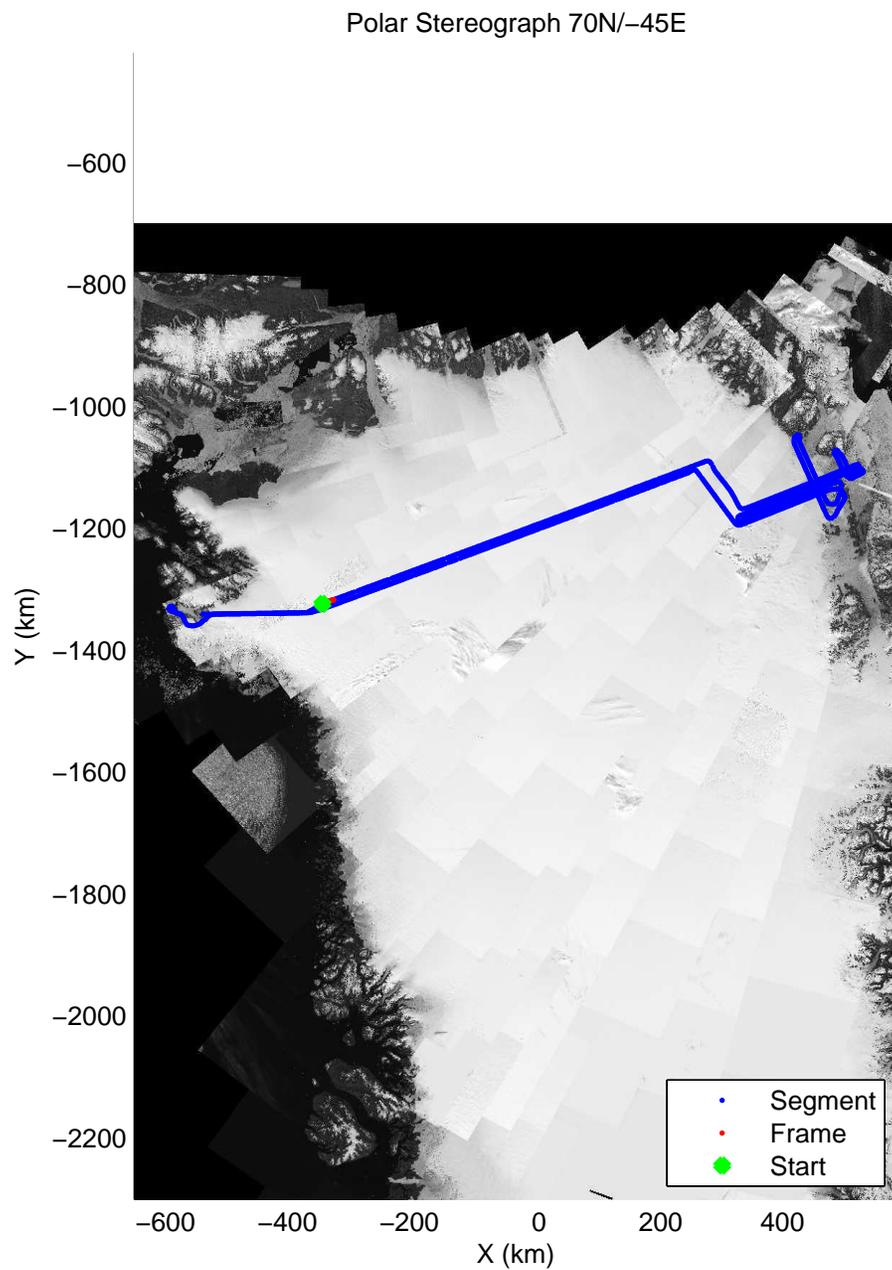
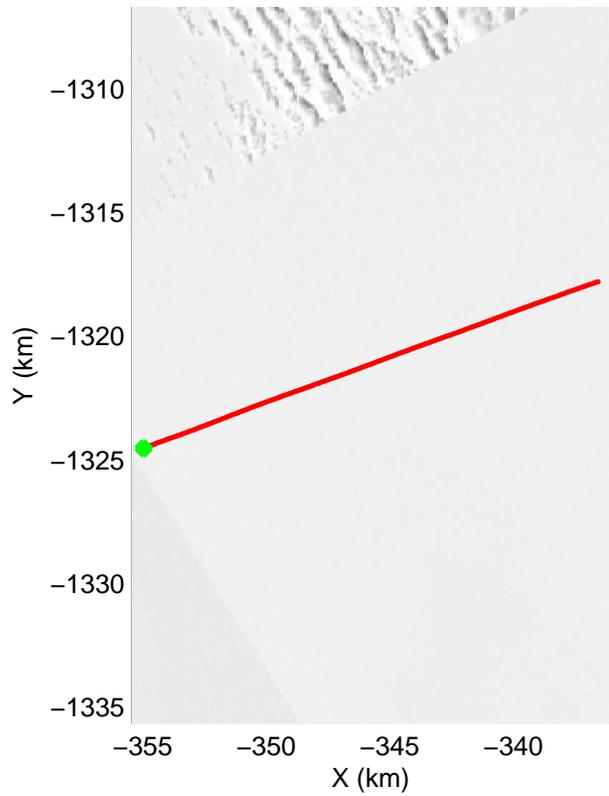


accum 2011_Greenland_P3: "NEIS 04" 20110502_01_014: 11:38:53.7 to 11:41:19.7 GPS




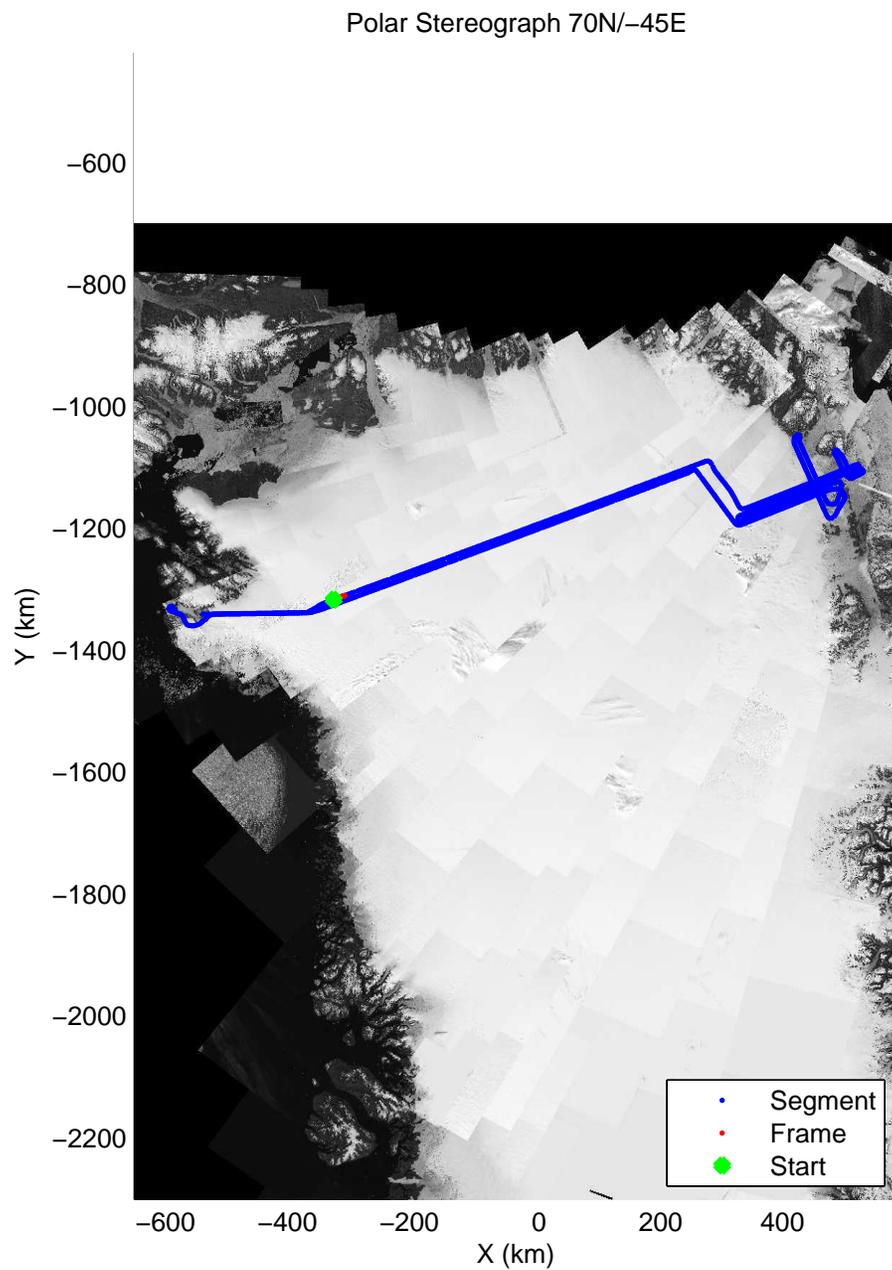
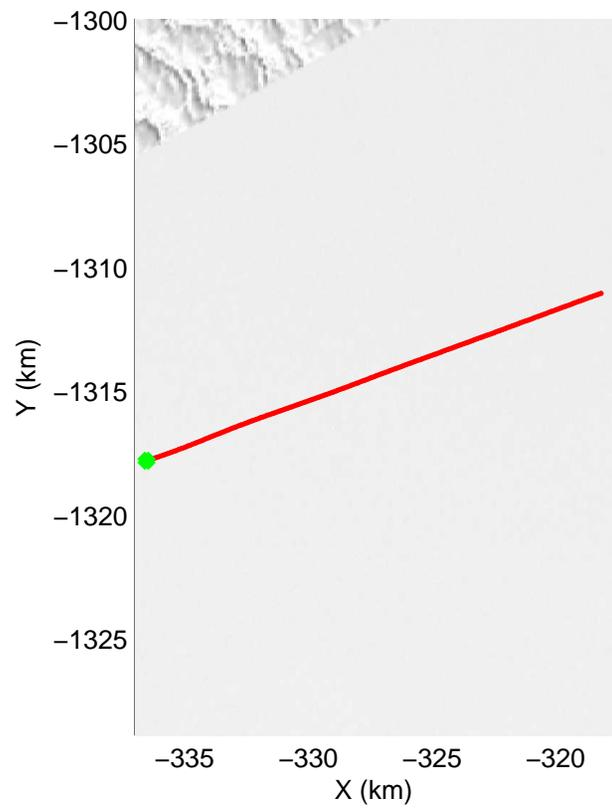
accum 2011_Greenland_P3: "NEIS 04" 20110502_01_015: 11:41:19.9 to 11:43:39.1 GPS






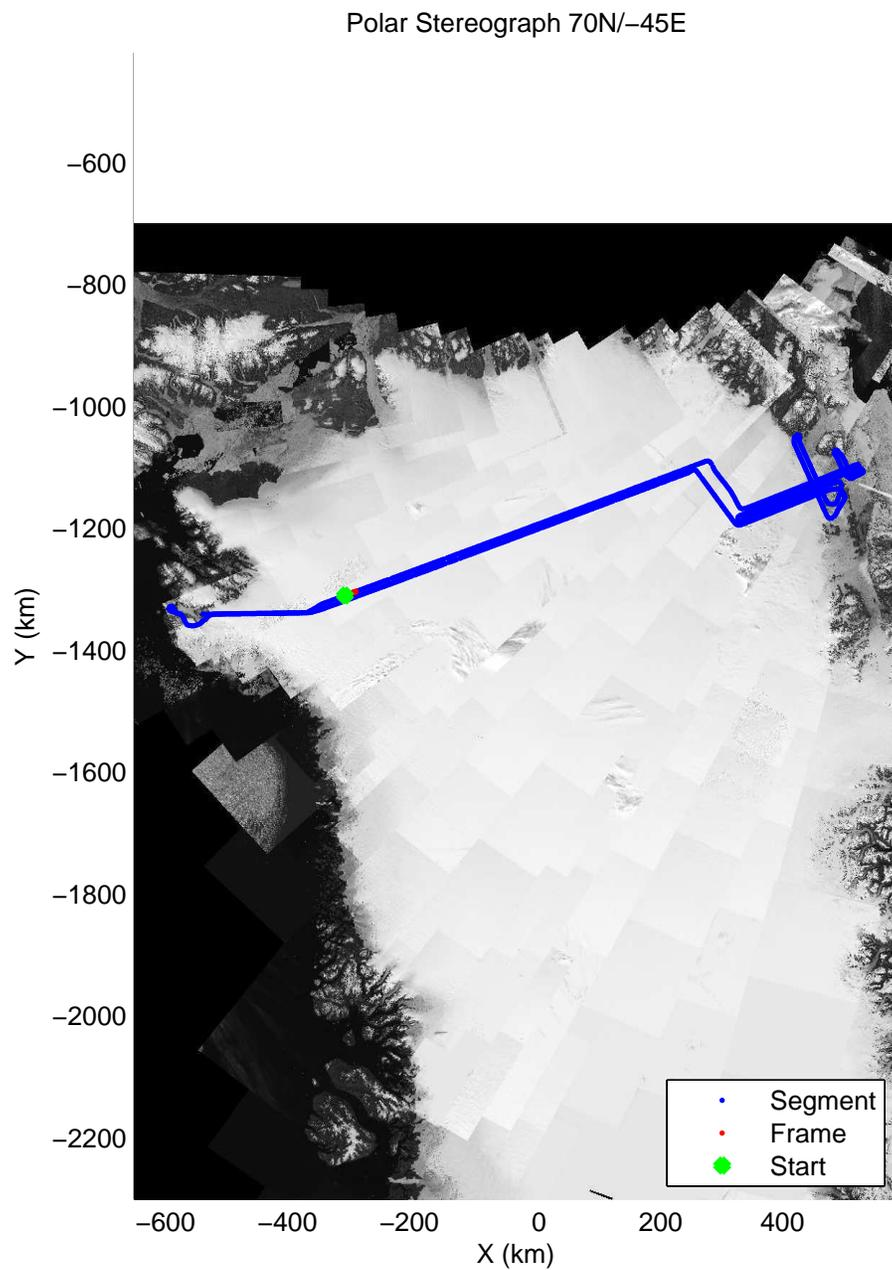
accum 2011_Greenland_P3: "NEIS 04" 20110502_01_016: 11:43:39.2 to 11:46:02.2 GPS






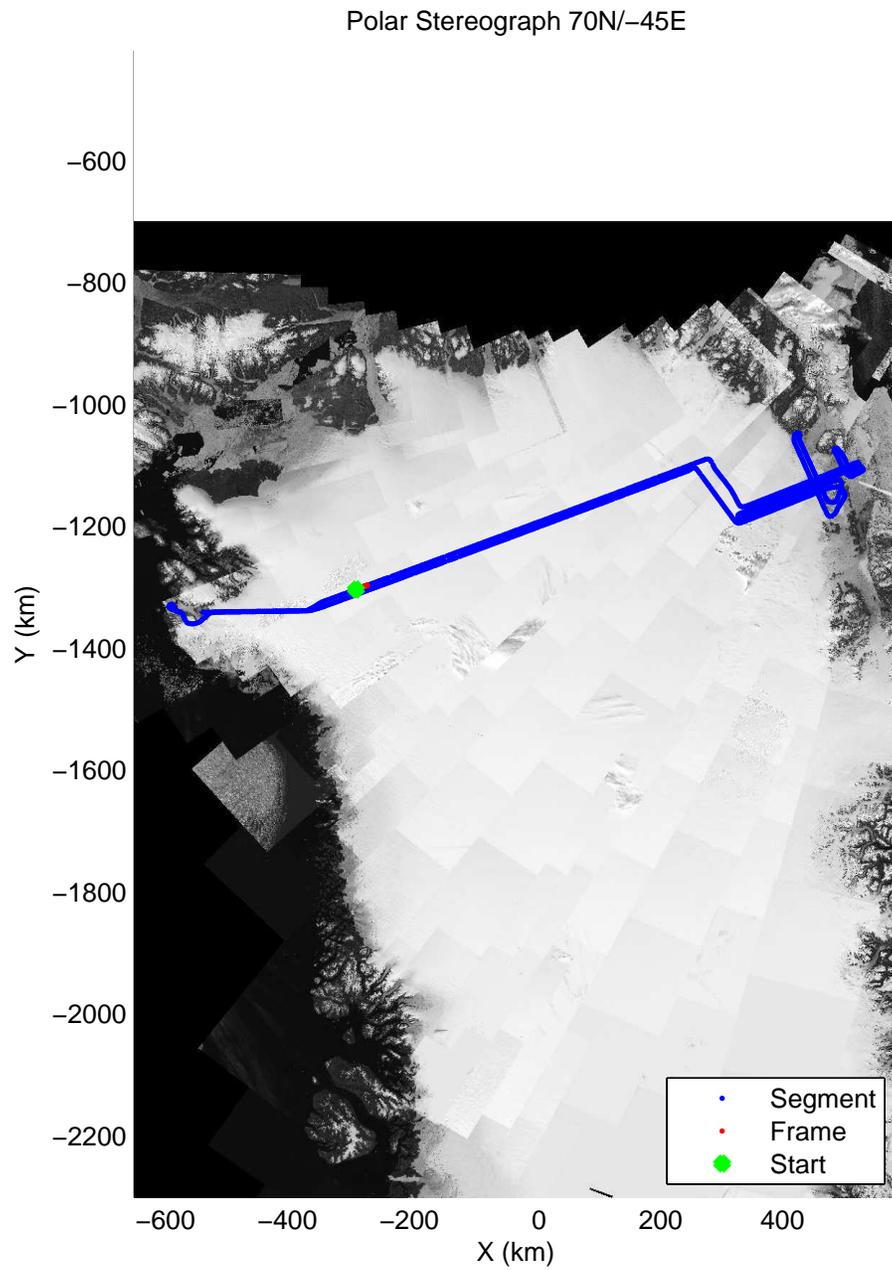
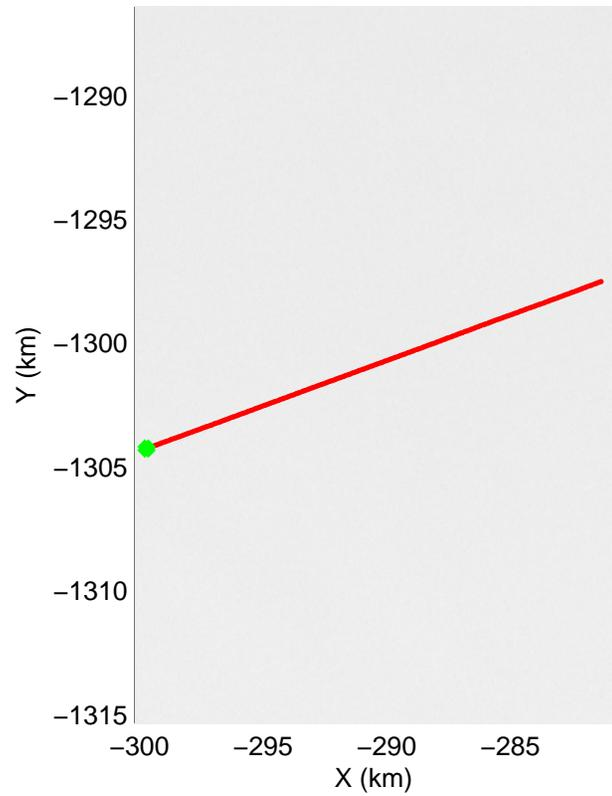

accum 2011_Greenland_P3: "NEIS 04" 20110502_01_017: 11:46:02.4 to 11:48:26.2 GPS






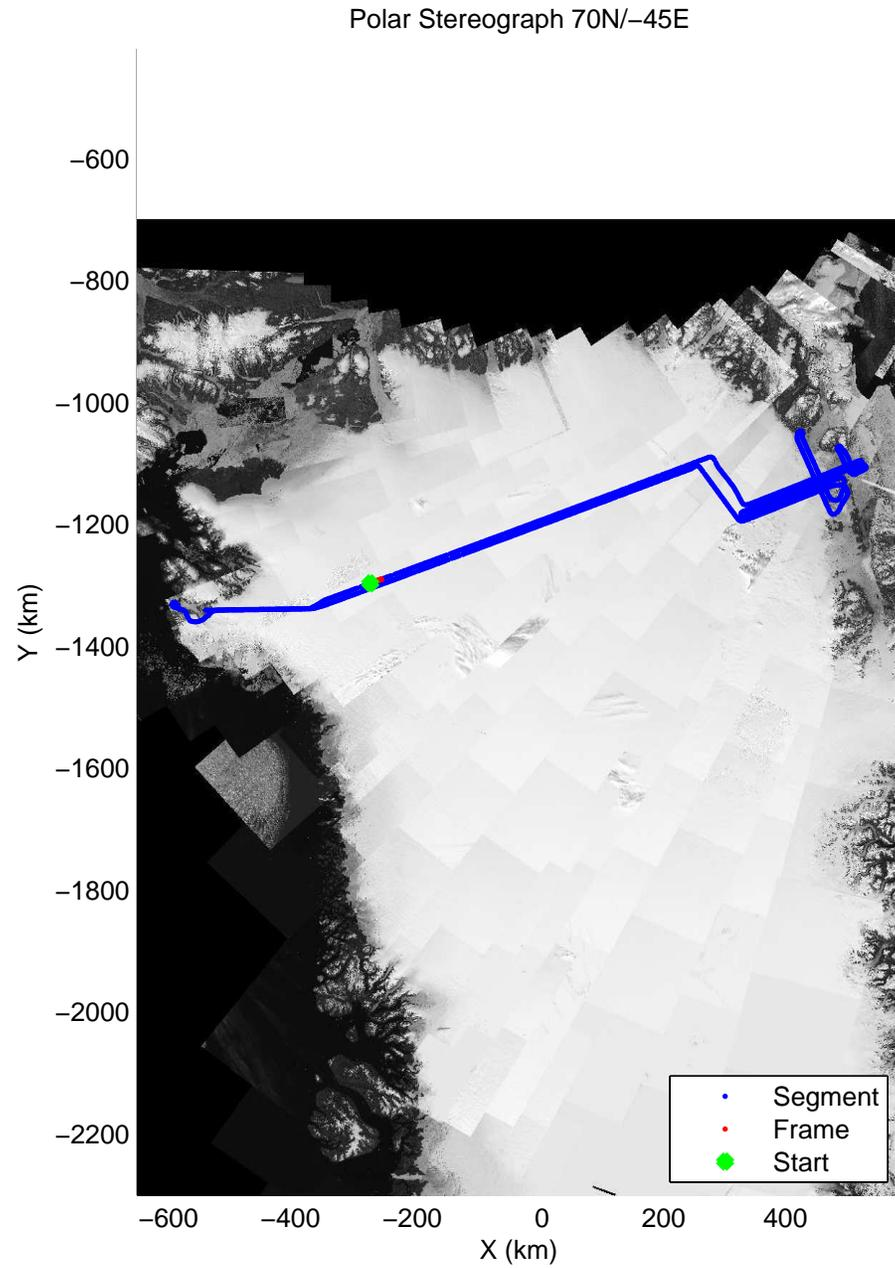
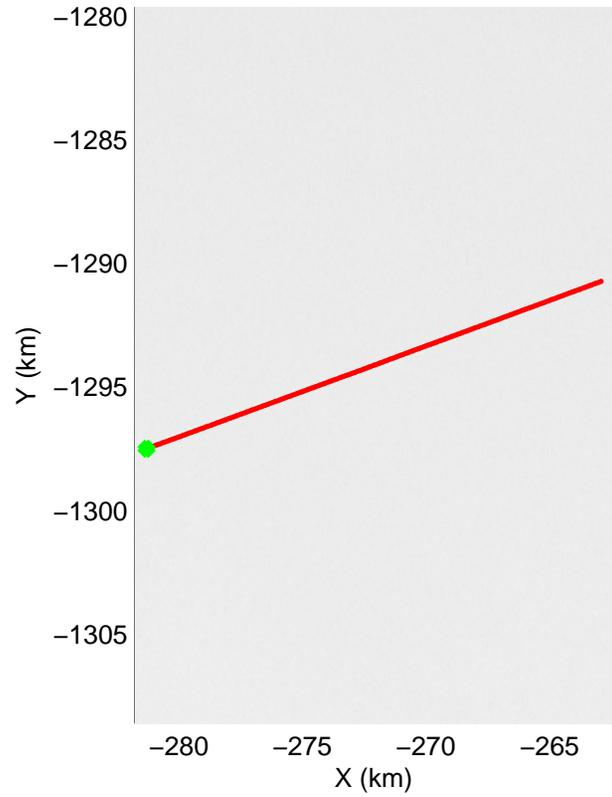
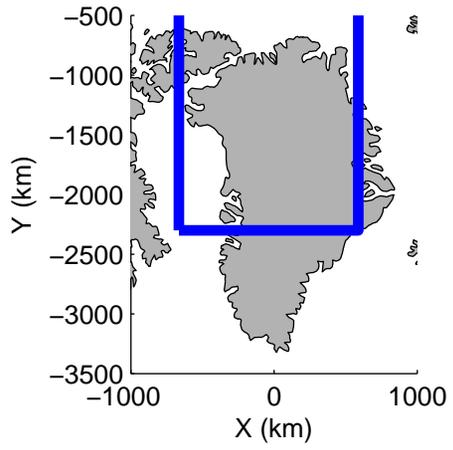
accum 2011_Greenland_P3: "NEIS 04" 20110502_01_018: 11:48:26.5 to 11:50:49.0 GPS






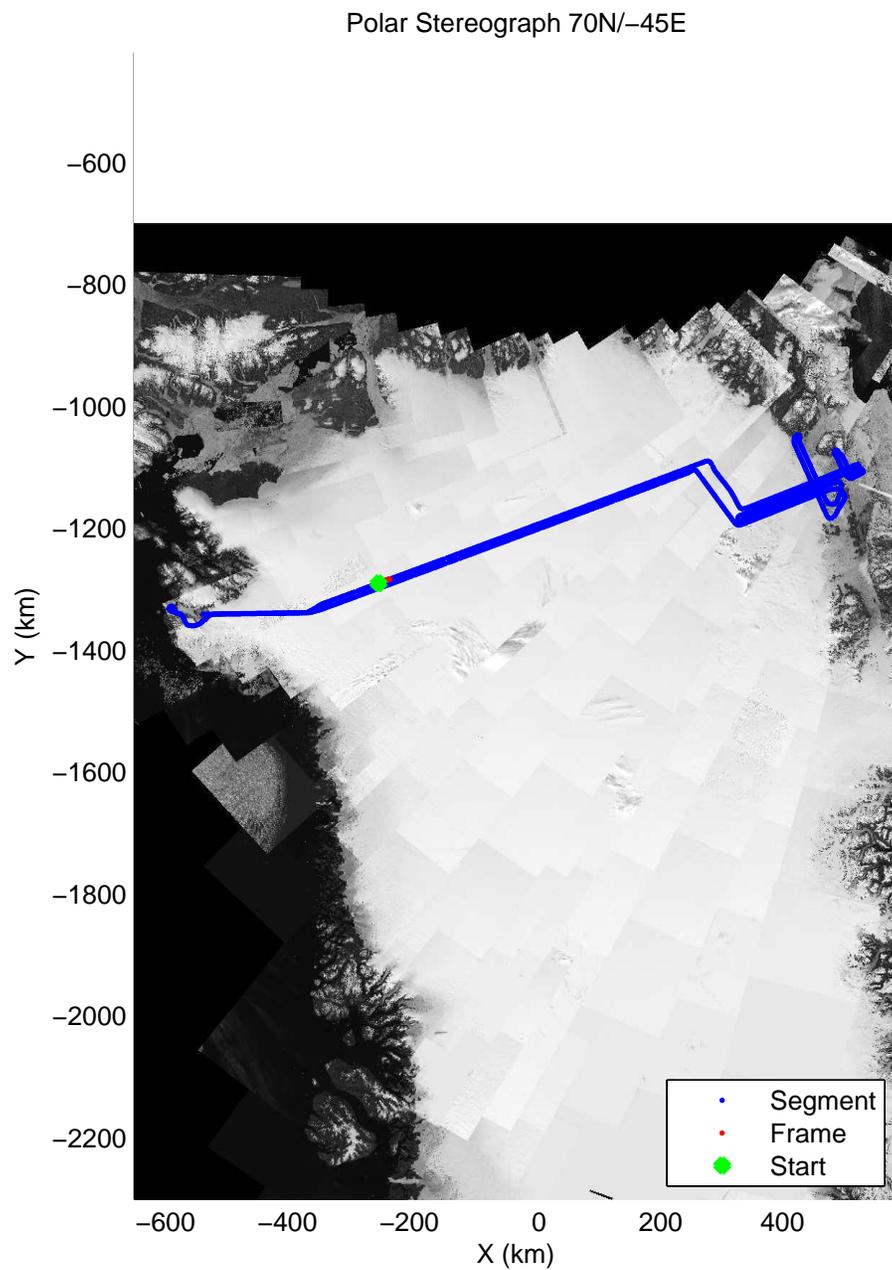
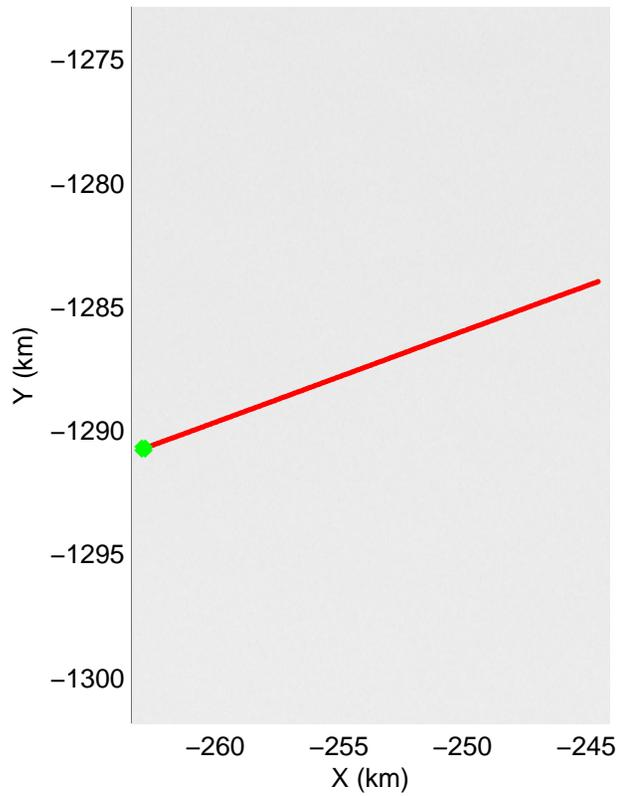
accum 2011_Greenland_P3: "NEIS 04" 20110502_01_019: 11:50:49.1 to 11:53:09.0 GPS






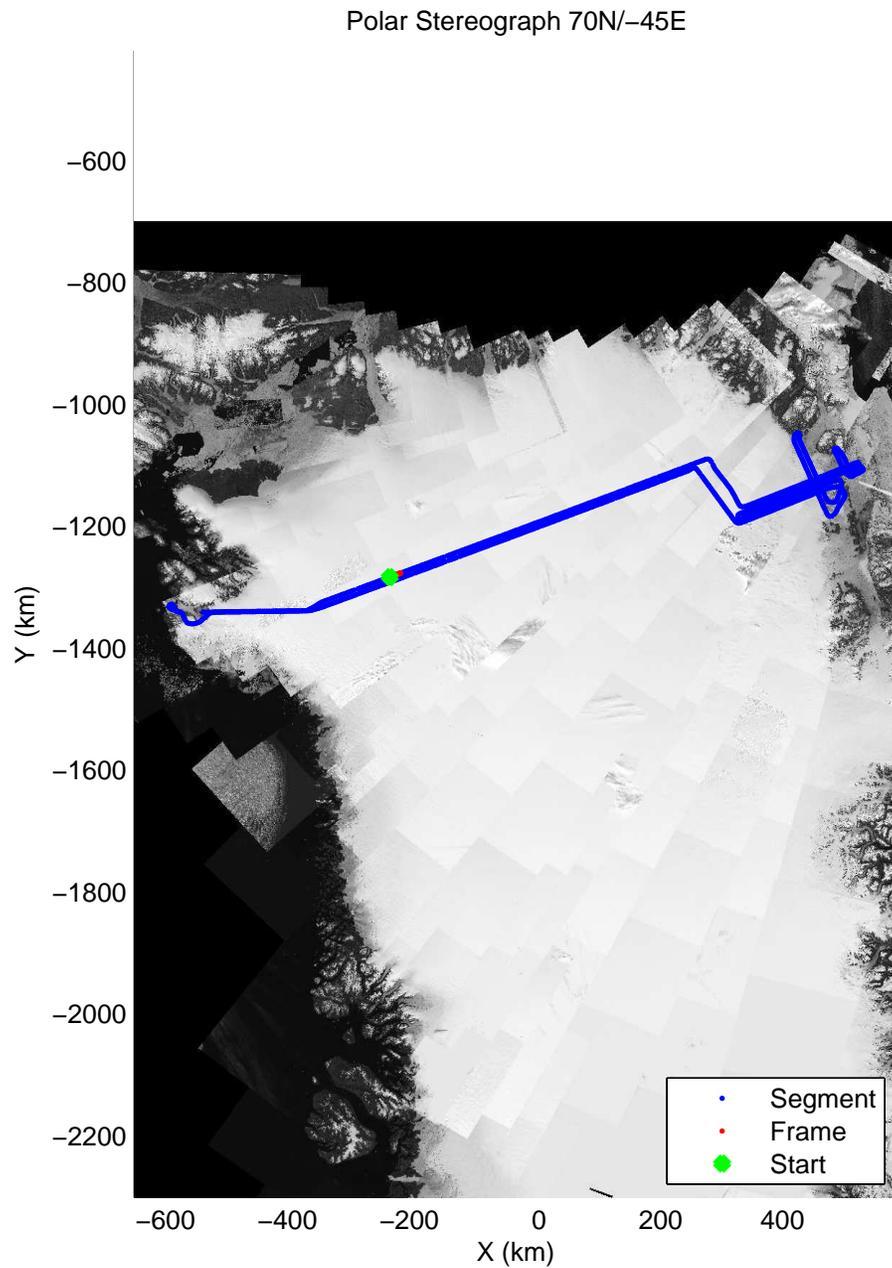
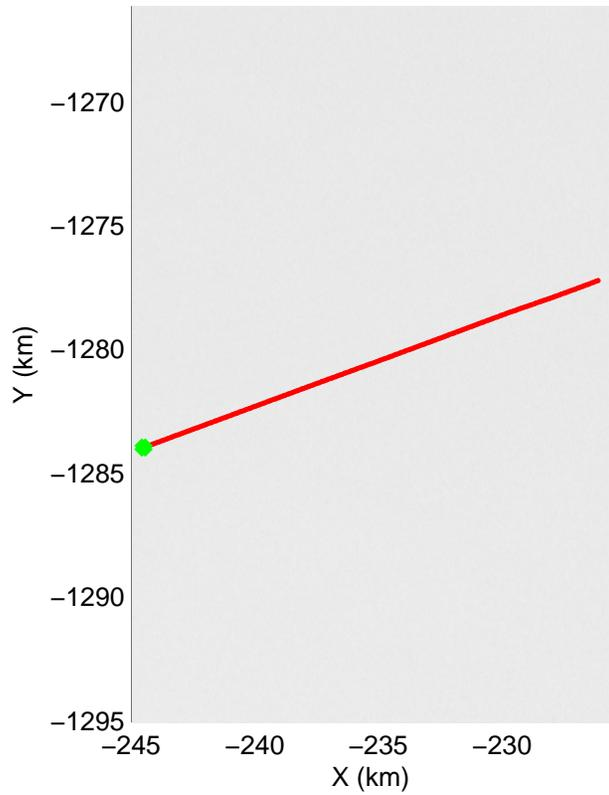
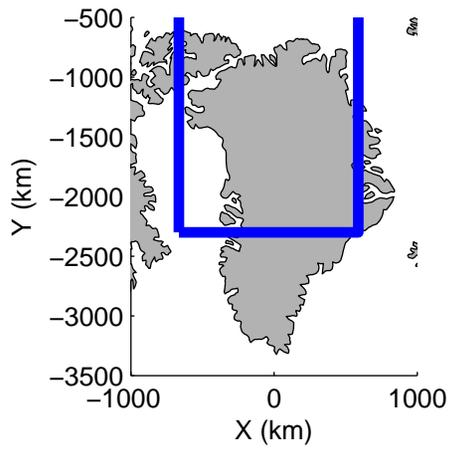
accum 2011_Greenland_P3: "NEIS 04" 20110502_01_020: 11:53:09.3 to 11:55:27.1 GPS






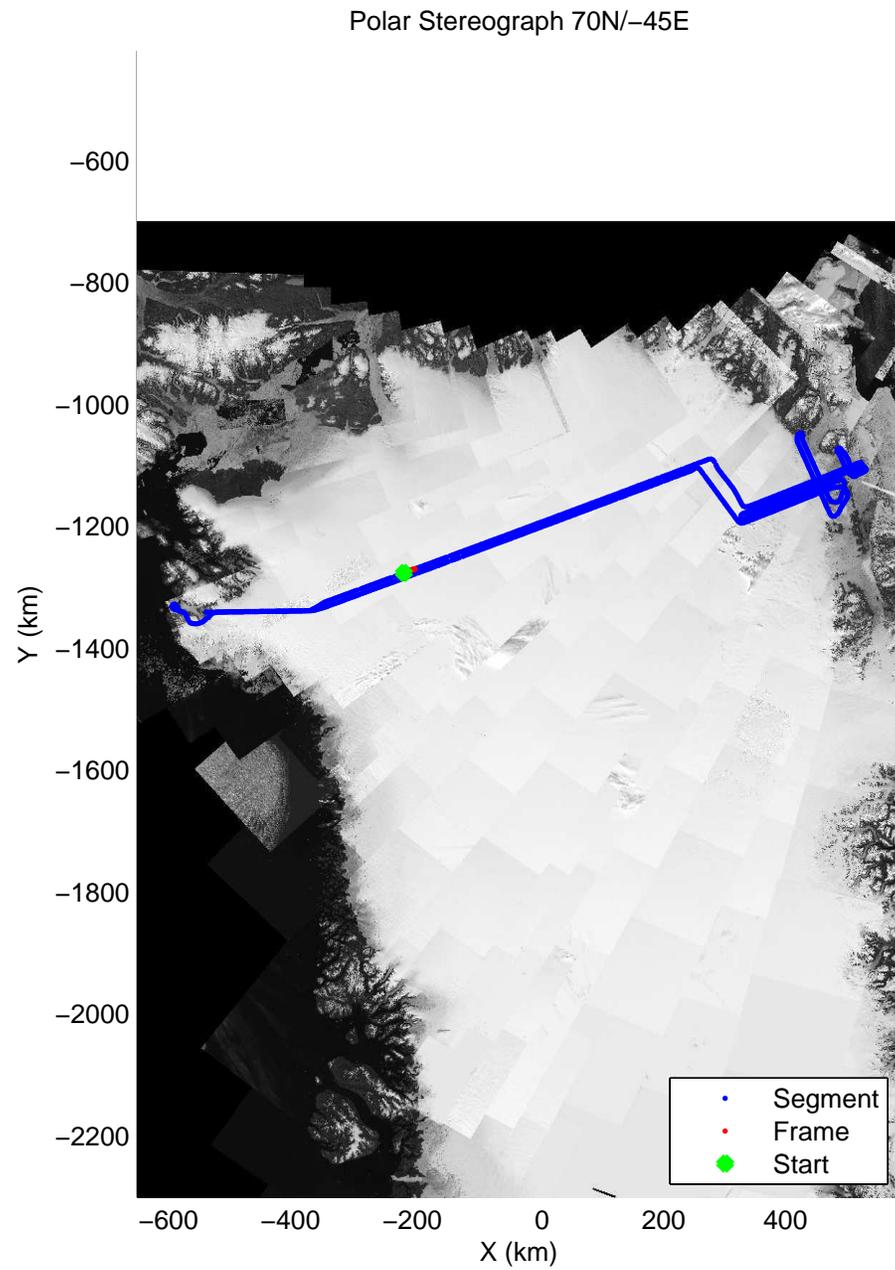
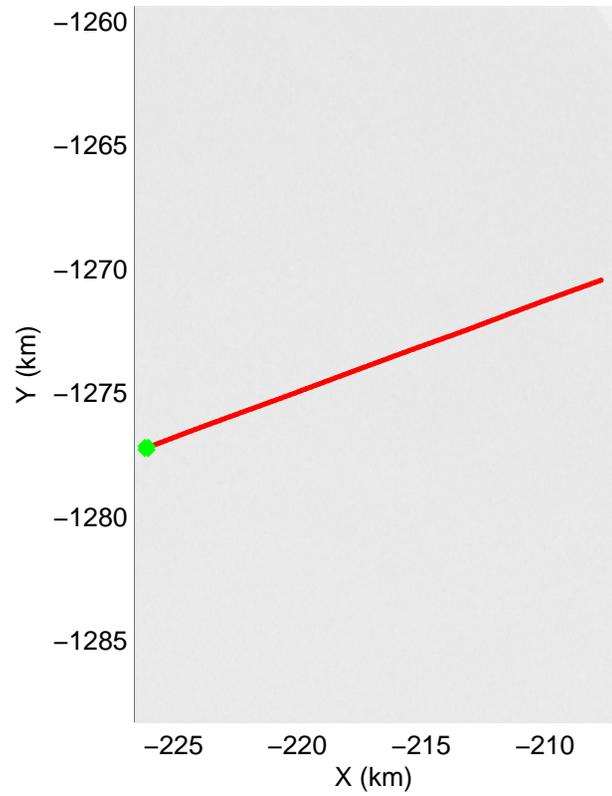

accum 2011_Greenland_P3: "NEIS 04" 20110502_01_021: 11:55:27.2 to 11:57:46.7 GPS






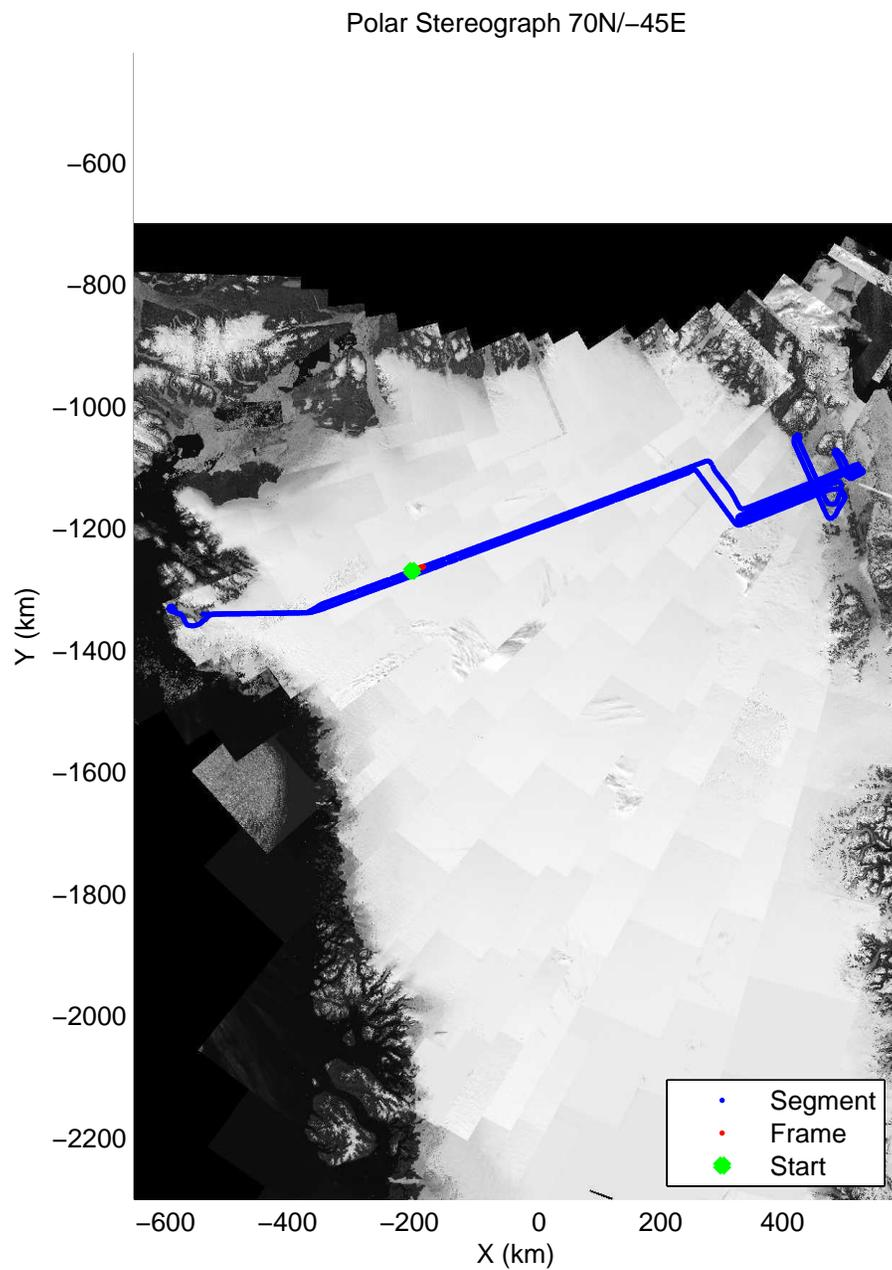
accum 2011_Greenland_P3: "NEIS 04" 20110502_01_022: 11:57:46.8 to 12:00:06.2 GPS






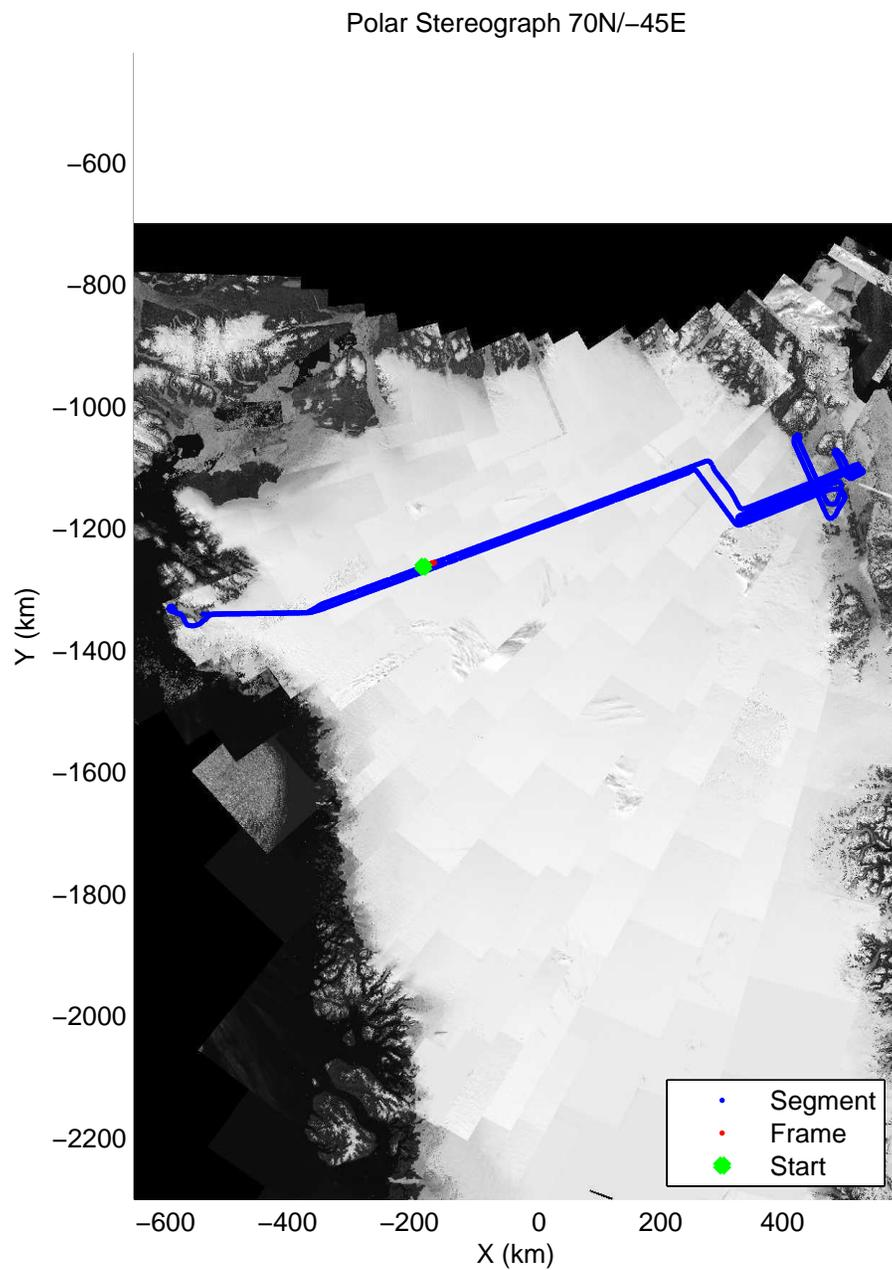
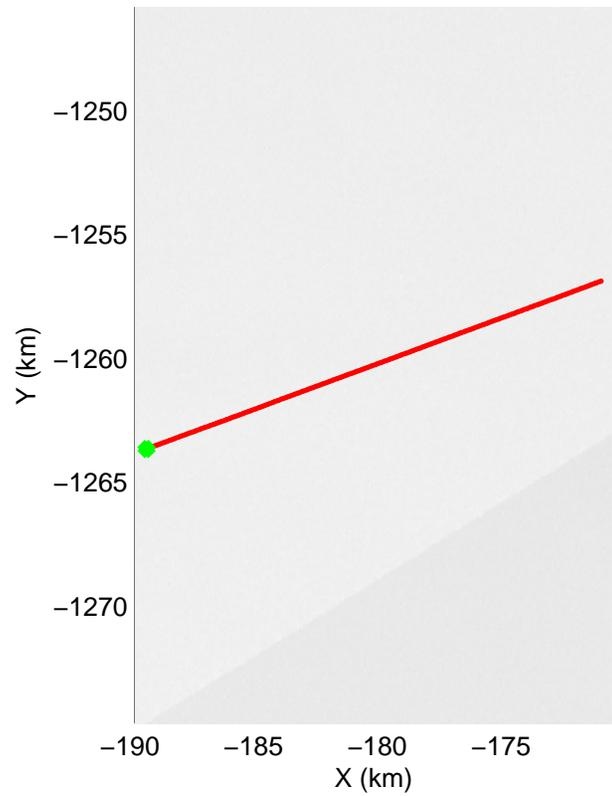
accum 2011_Greenland_P3: "NEIS 04" 20110502_01_023: 12:00:06.4 to 12:02:25.6 GPS






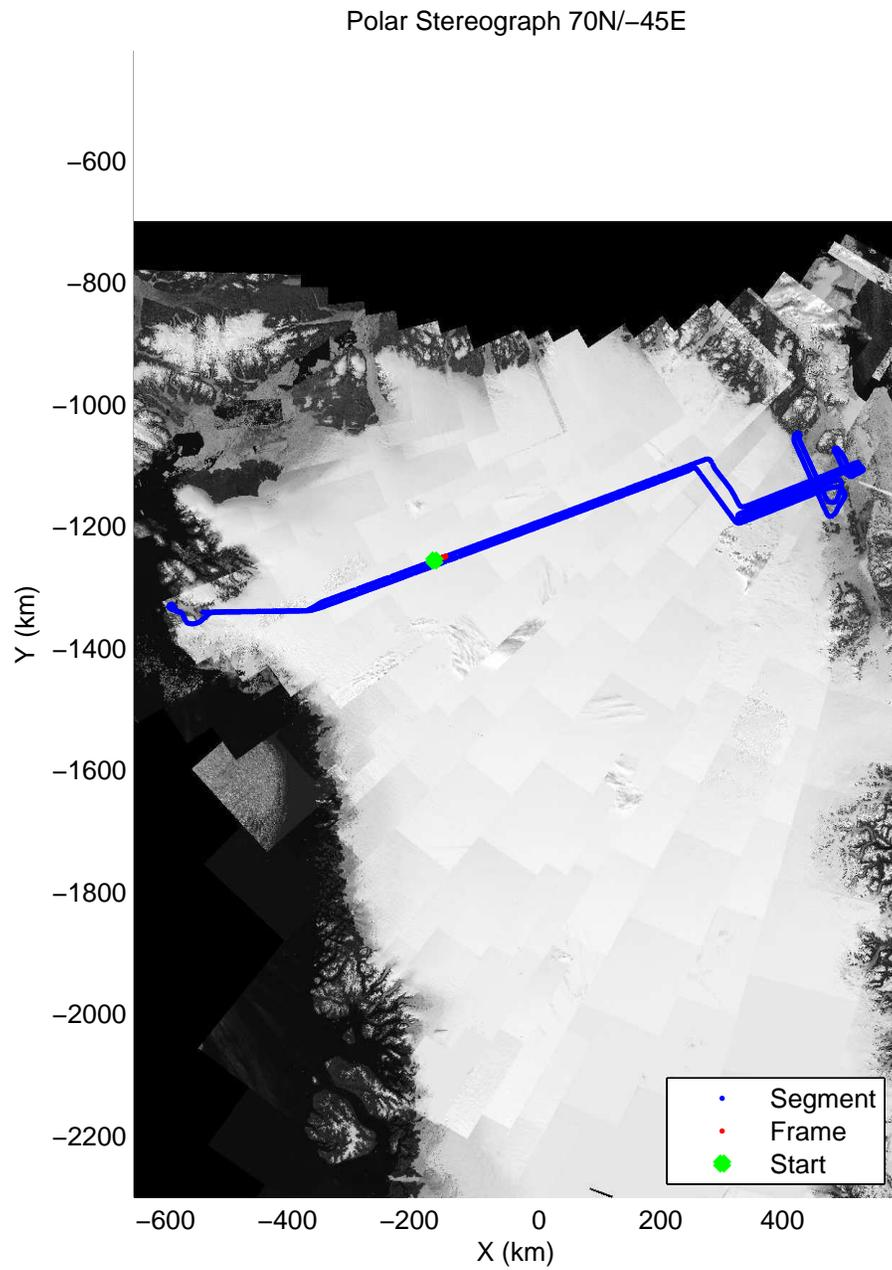

accum 2011_Greenland_P3: "NEIS 04" 20110502_01_024: 12:02:25.8 to 12:04:45.3 GPS






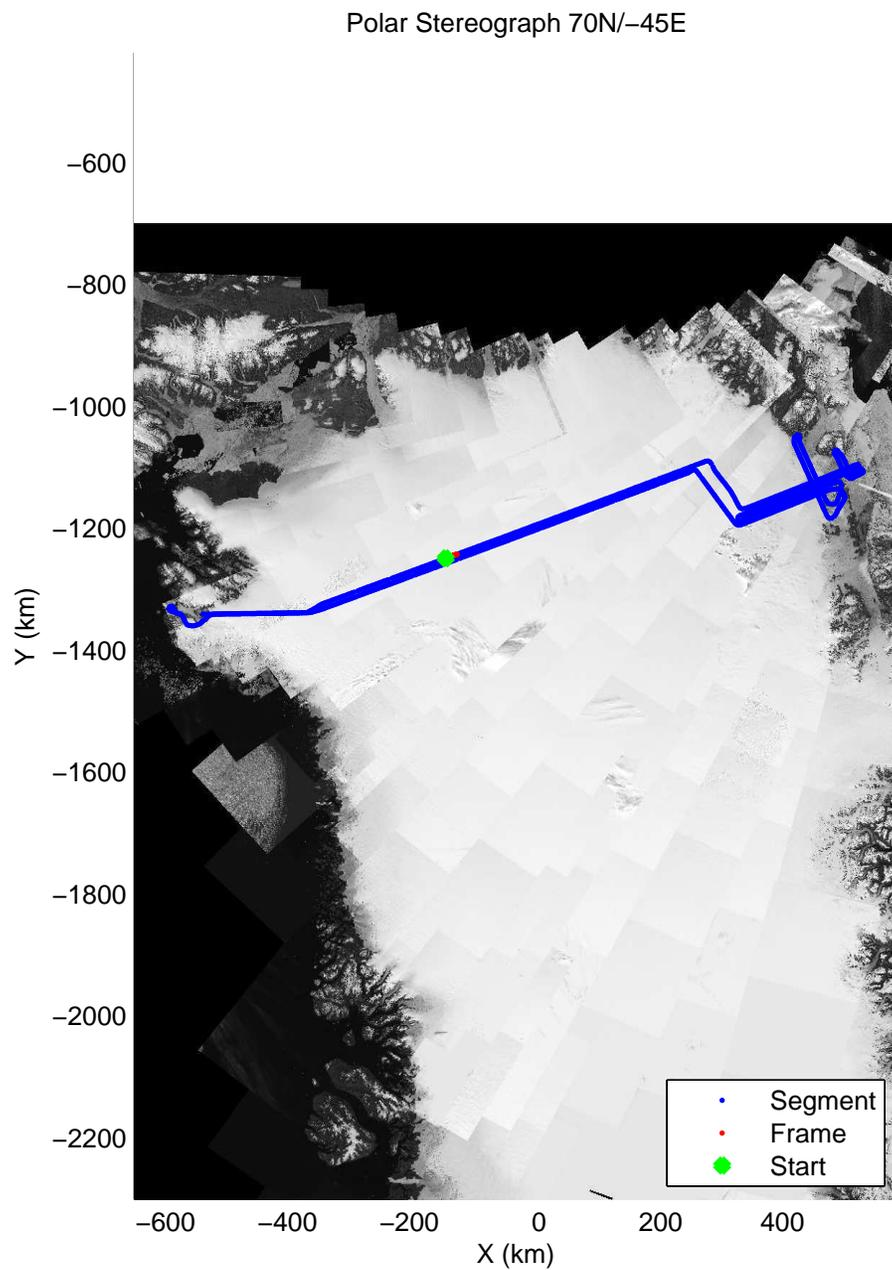
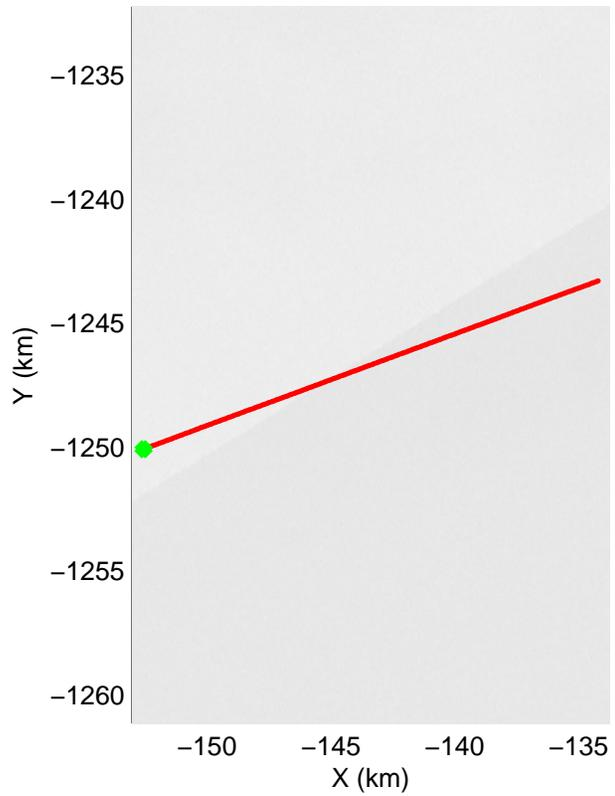
accum 2011_Greenland_P3: "NEIS 04" 20110502_01_025: 12:04:45.5 to 12:07:04.8 GPS






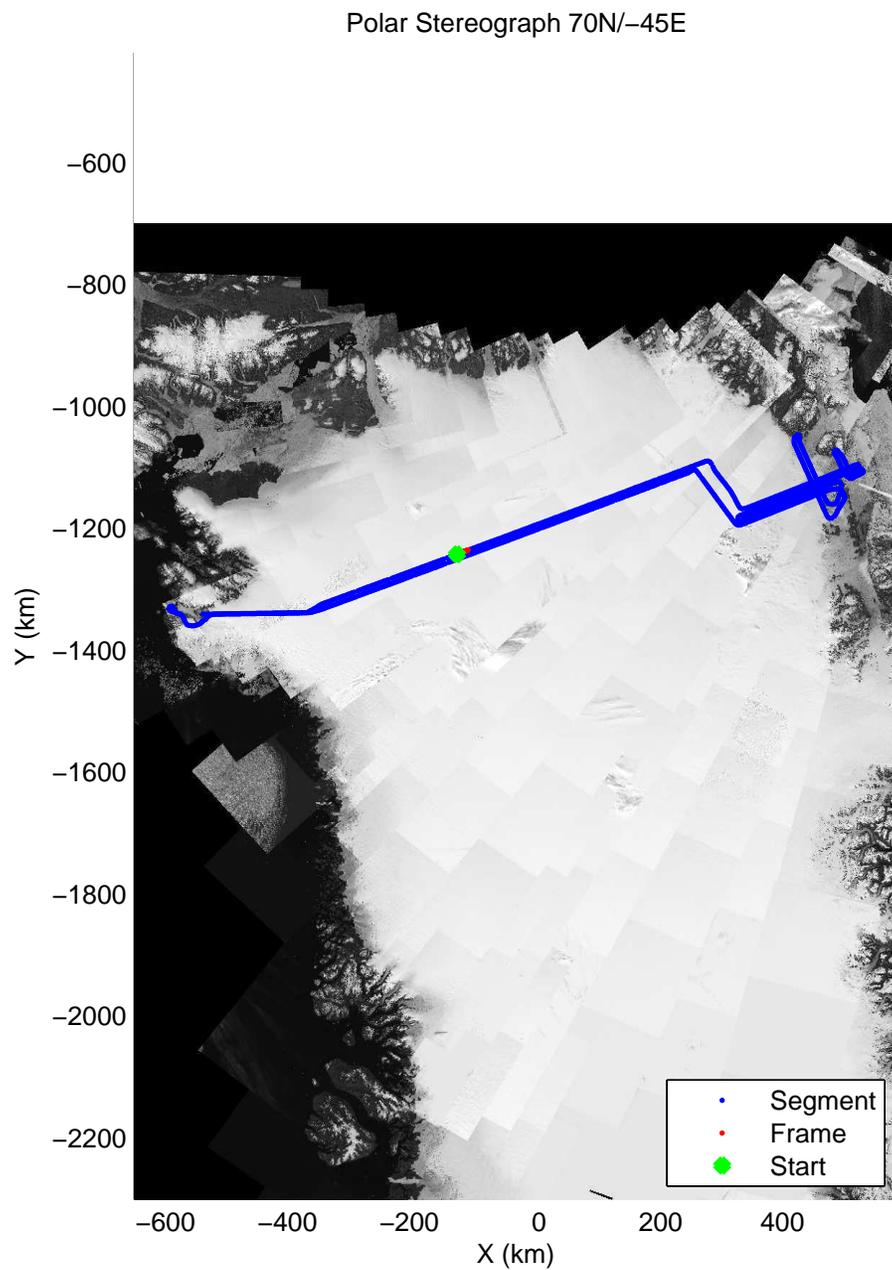
accum 2011_Greenland_P3: "NEIS 04" 20110502_01_026: 12:07:05.0 to 12:09:24.2 GPS






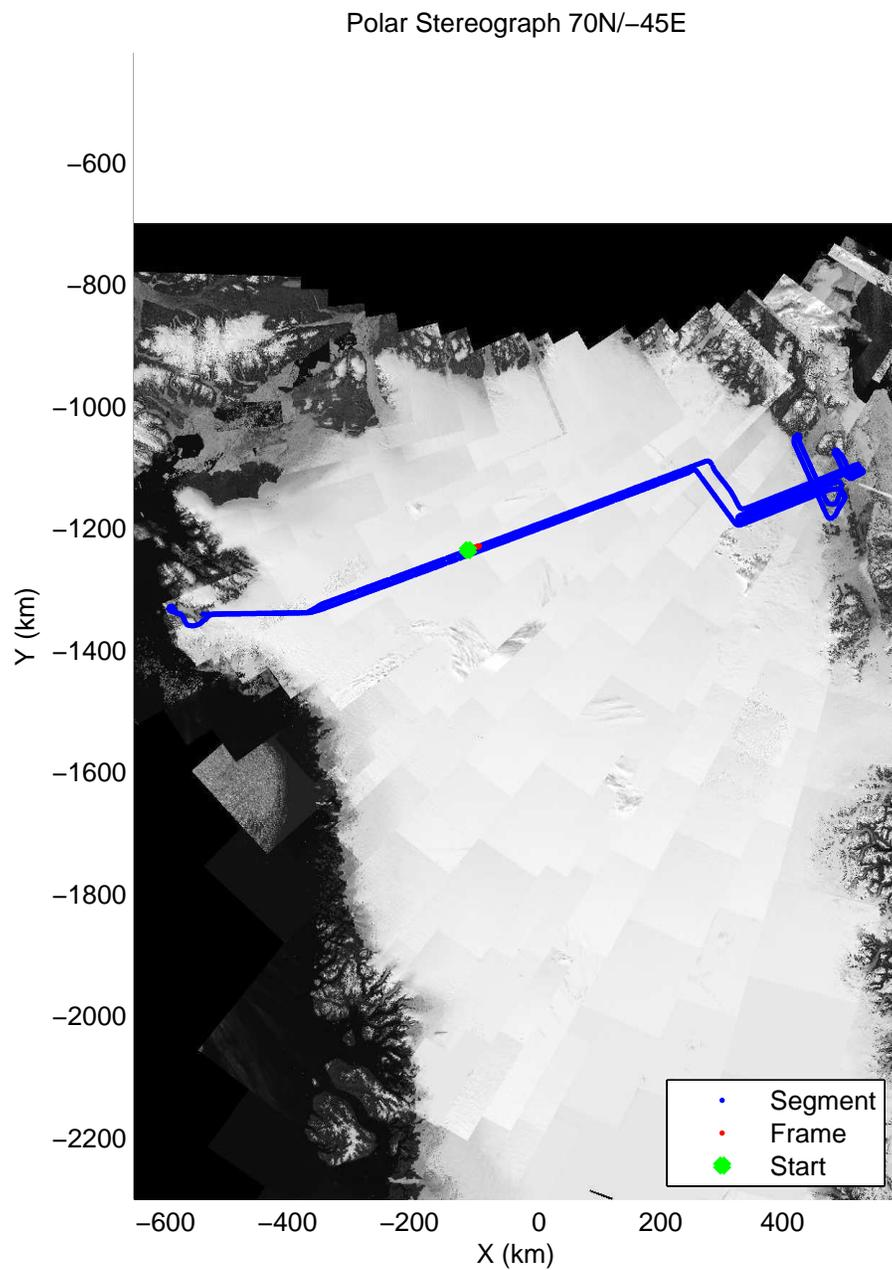
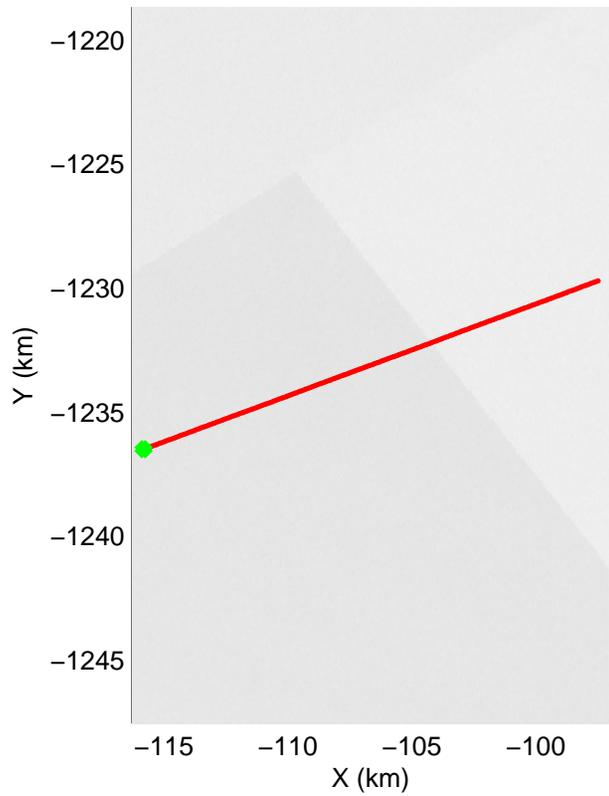
accum 2011_Greenland_P3: "NEIS 04" 20110502_01_027: 12:09:24.5 to 12:11:44.0 GPS






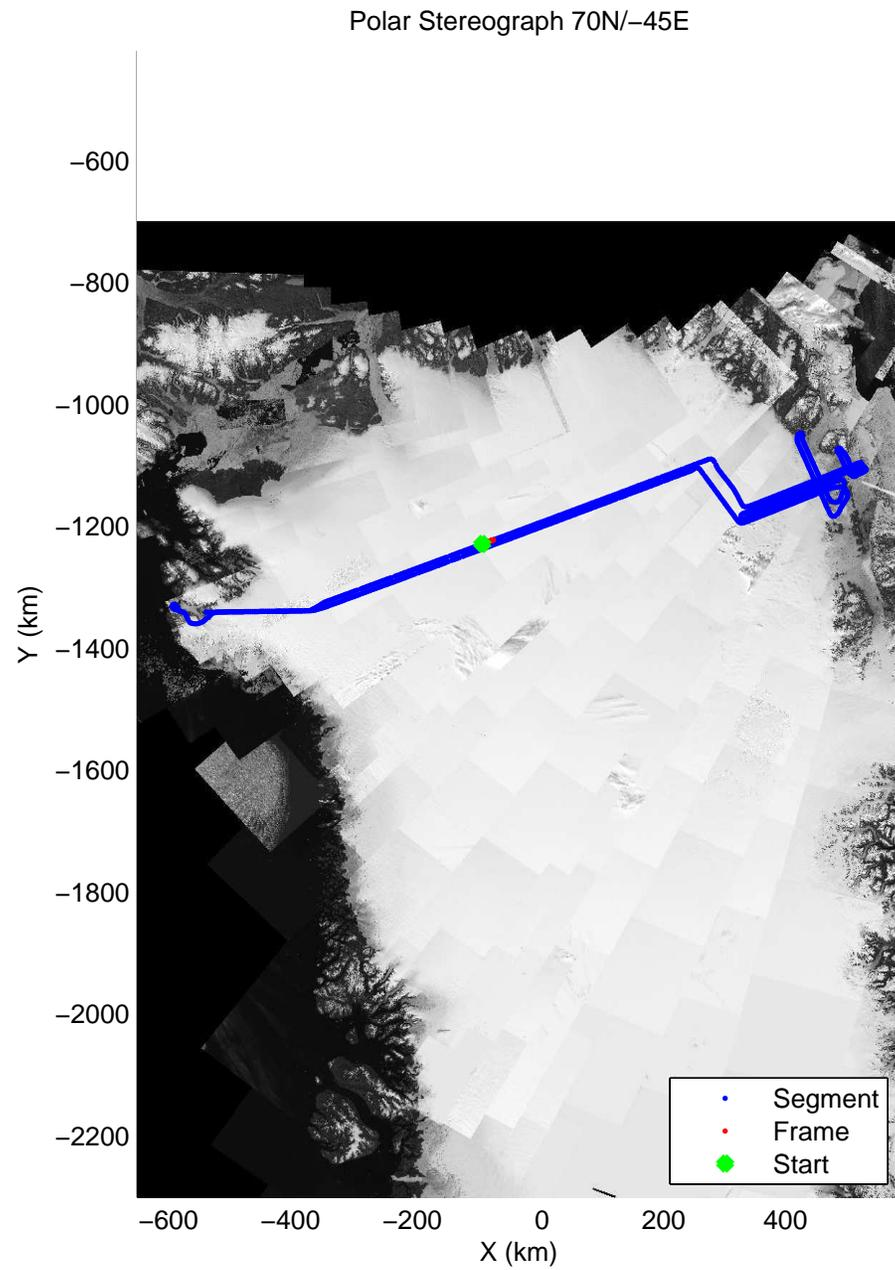
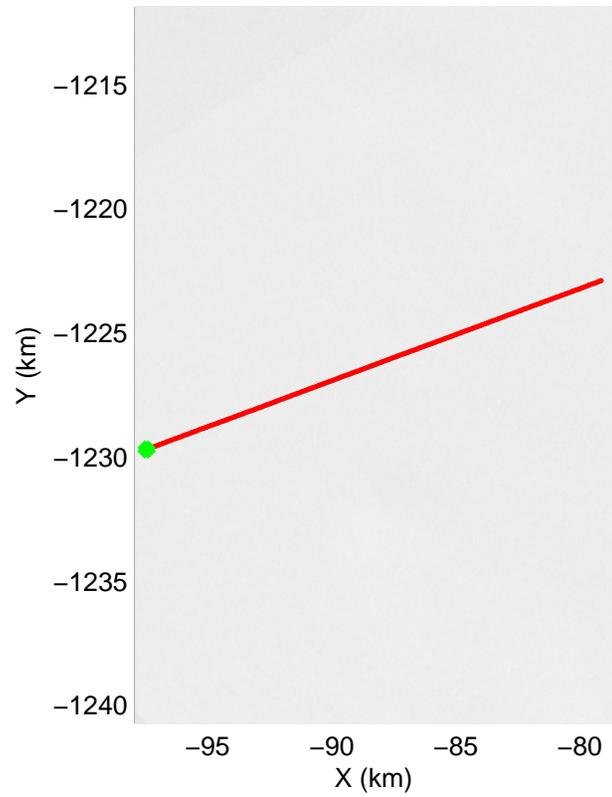

accum 2011_Greenland_P3: "NEIS 04" 20110502_01_028: 12:11:44.2 to 12:14:04.0 GPS






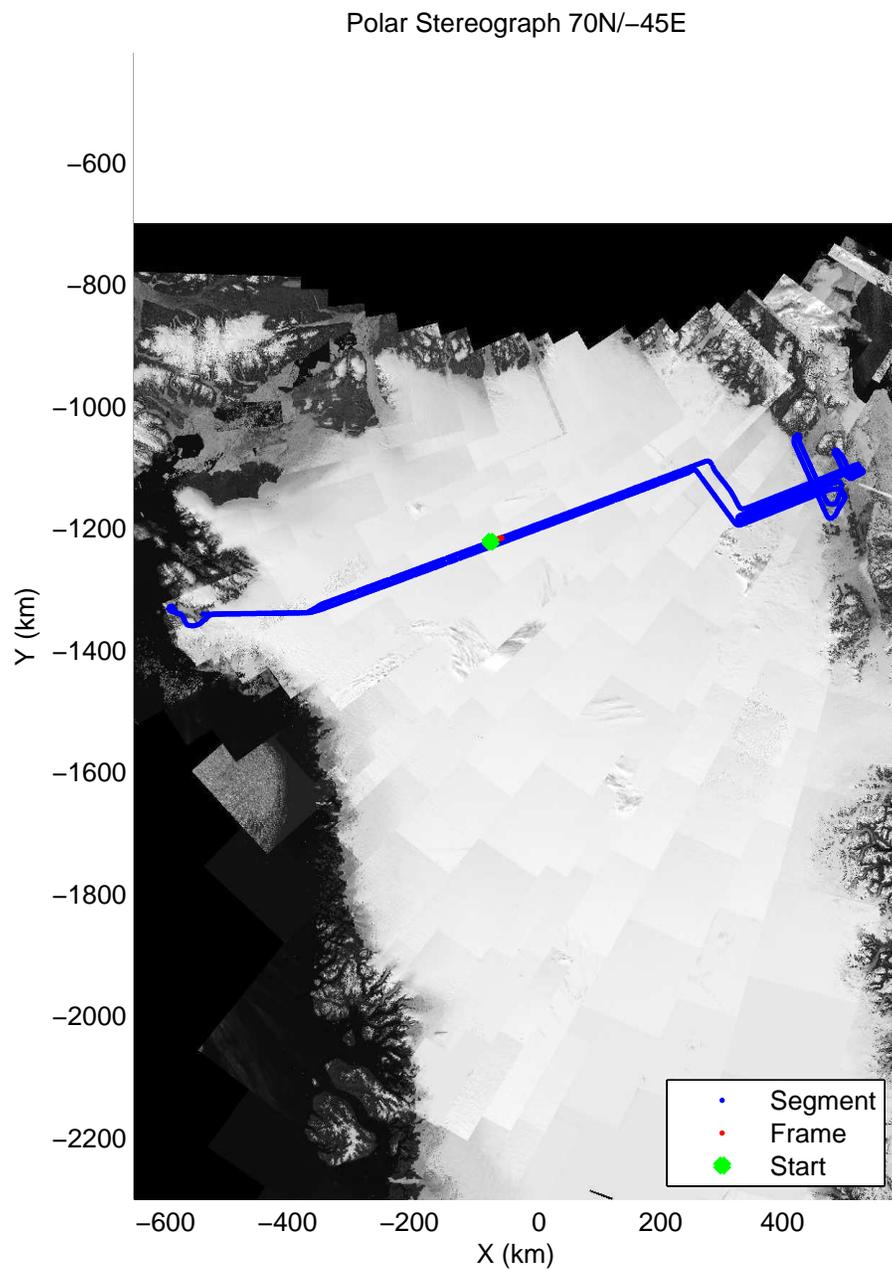
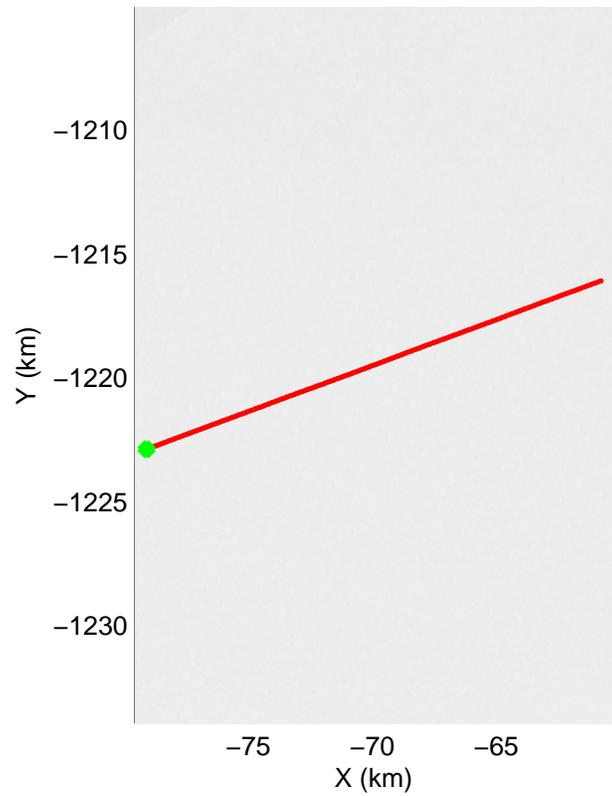
accum 2011_Greenland_P3: "NEIS 04" 20110502_01_029: 12:14:04.2 to 12:16:25.0 GPS






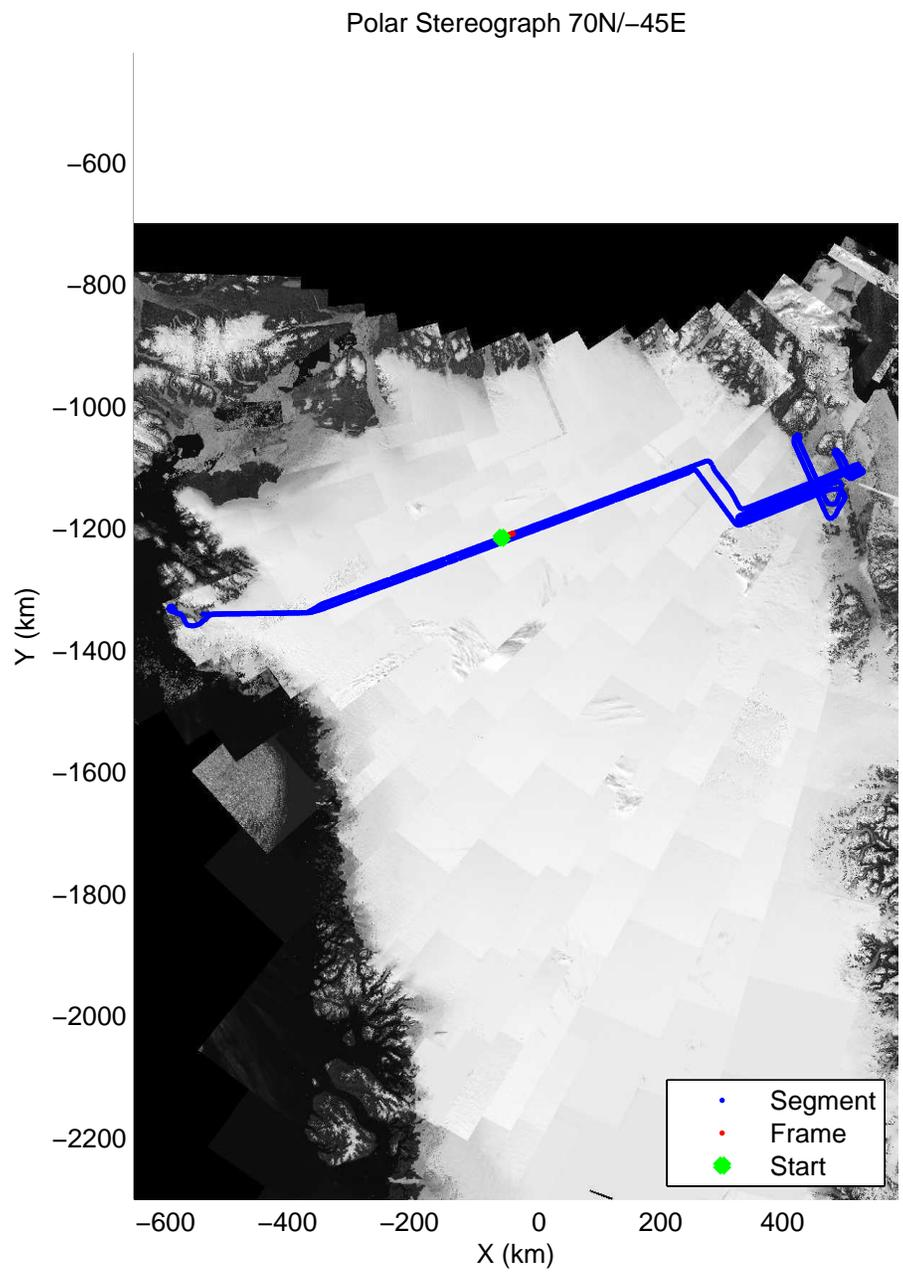
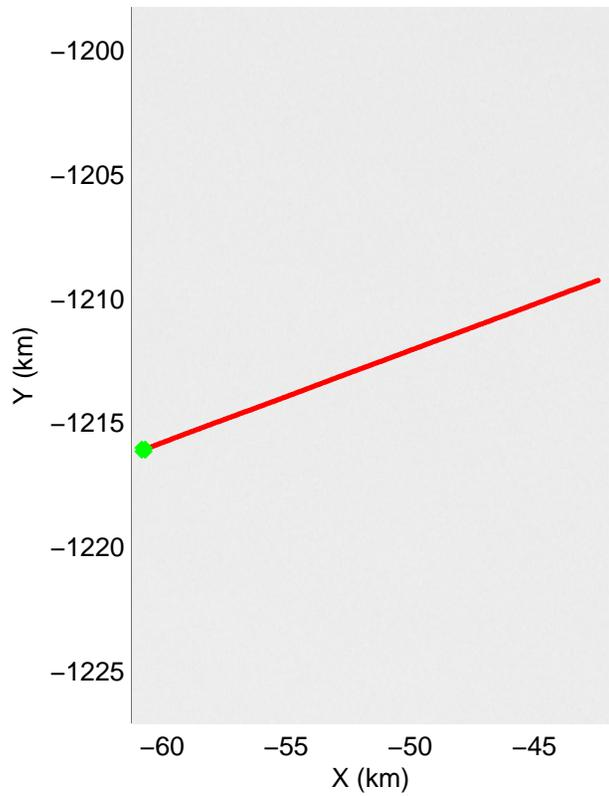
accum 2011_Greenland_P3: "NEIS 04" 20110502_01_030: 12:16:25.2 to 12:18:47.1 GPS






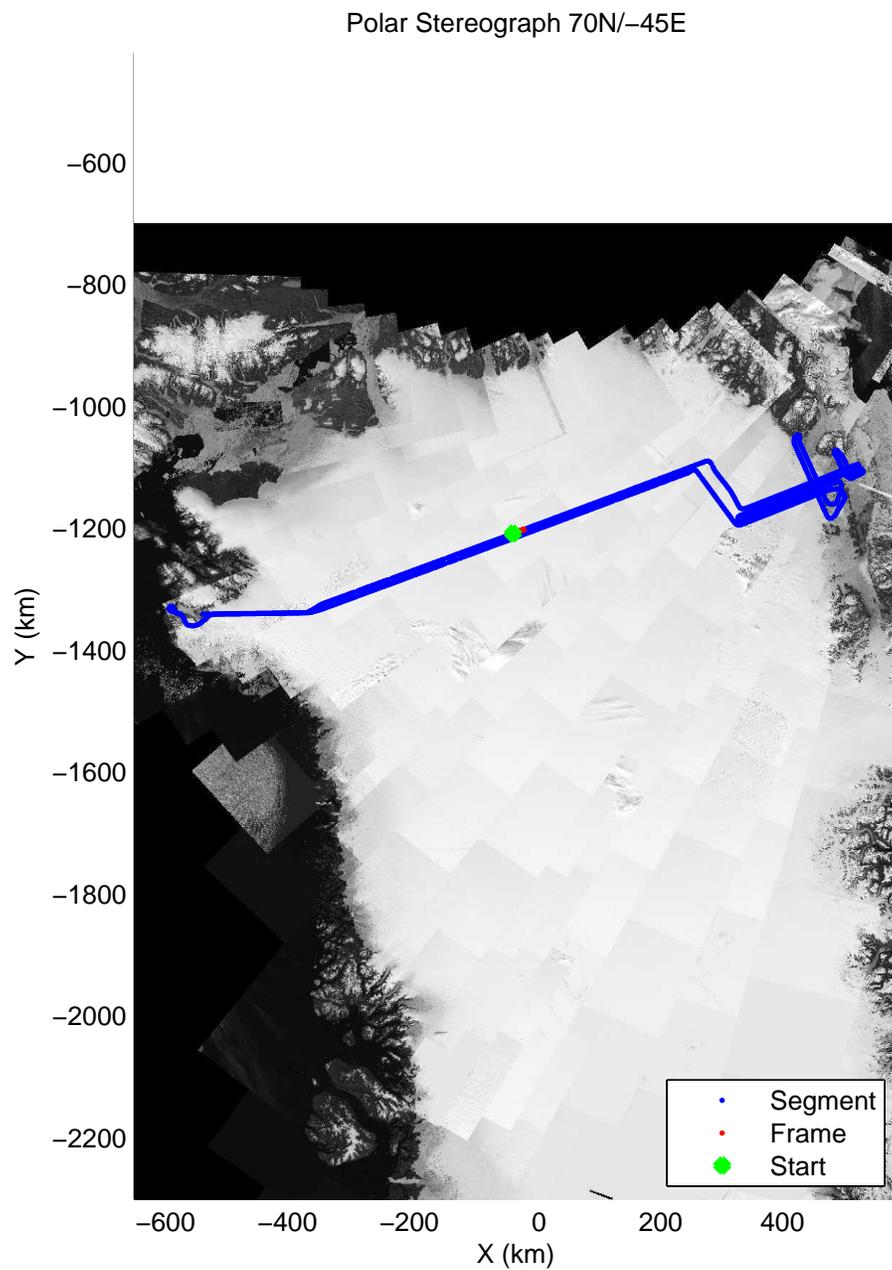
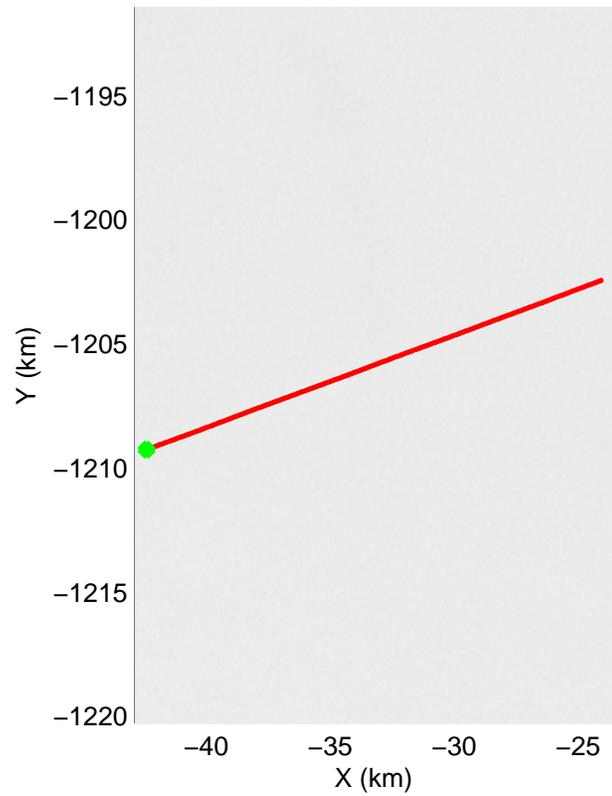
accum 2011_Greenland_P3: "NEIS 04" 20110502_01_031: 12:18:47.3 to 12:21:07.2 GPS






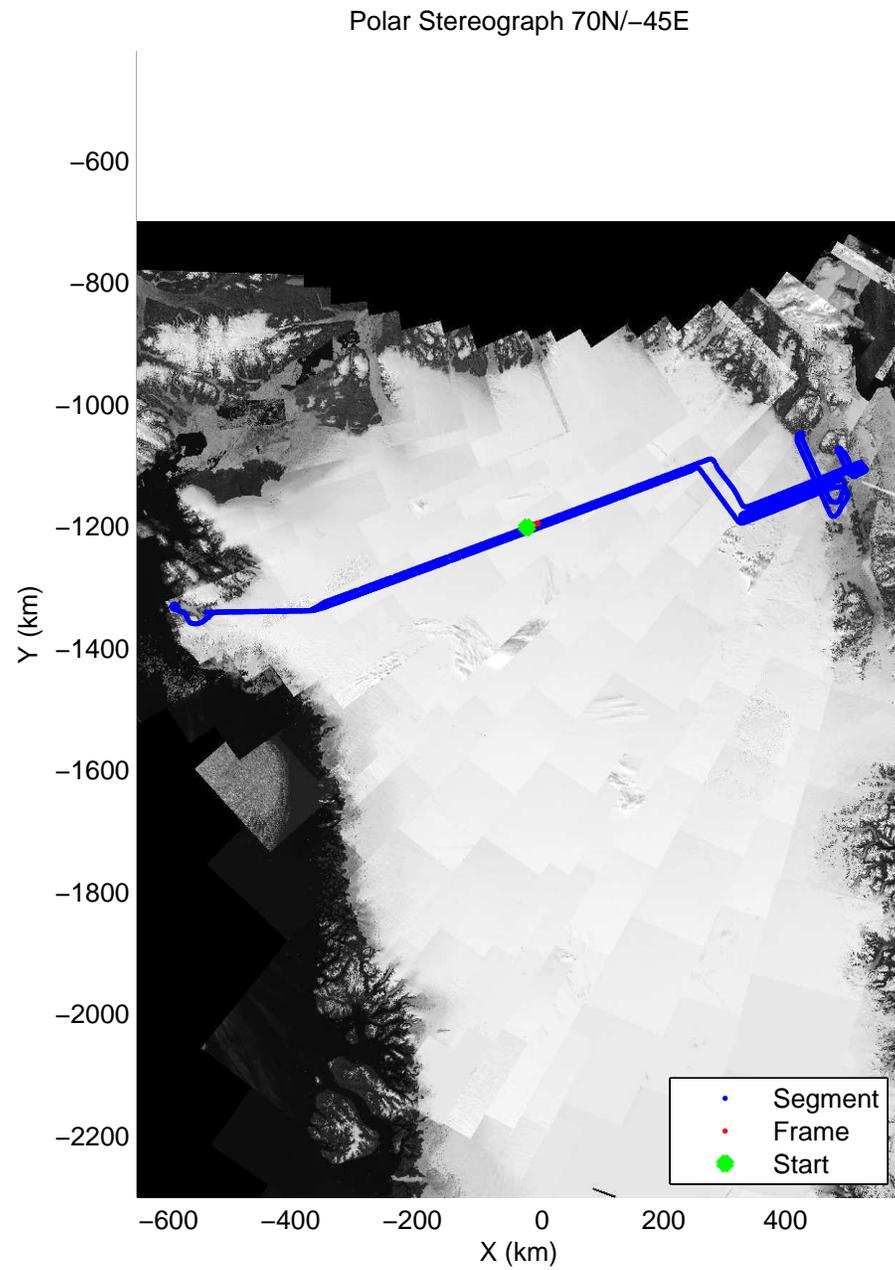
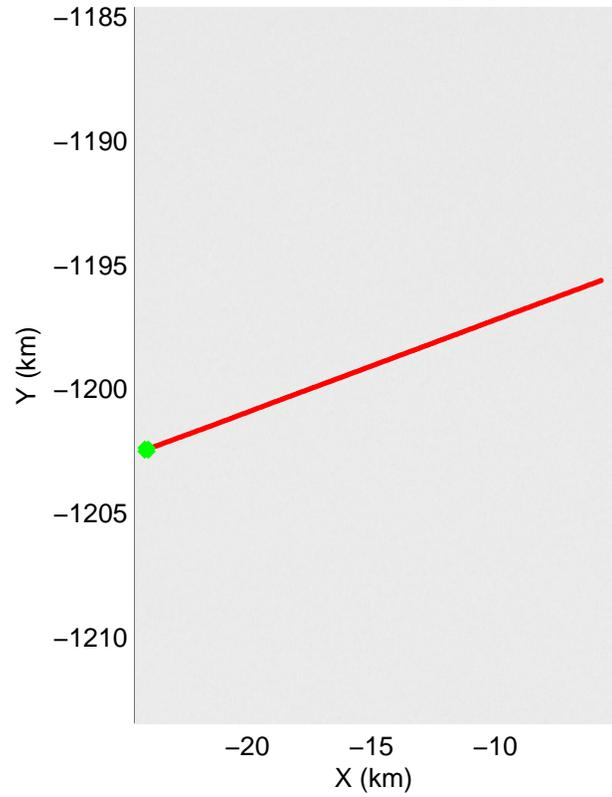
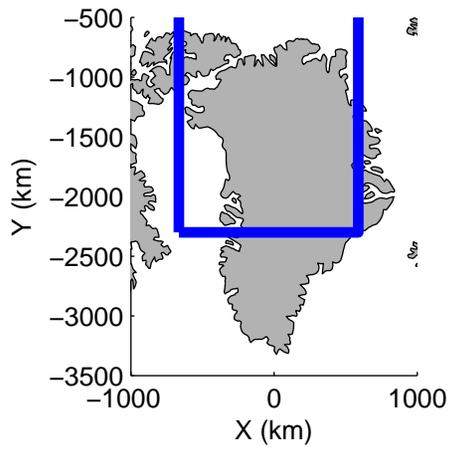
accum 2011_Greenland_P3: "NEIS 04" 20110502_01_032: 12:21:07.3 to 12:23:19.1 GPS






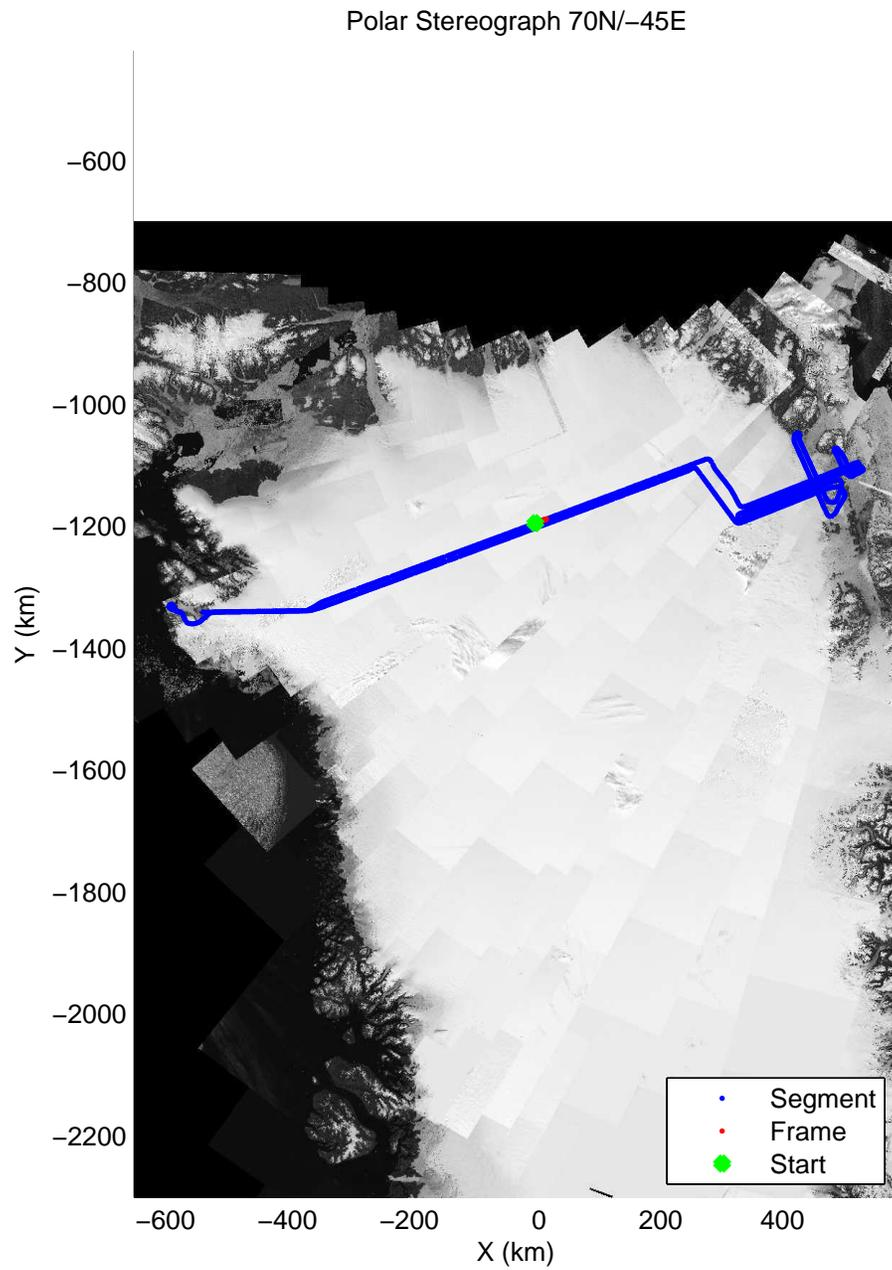
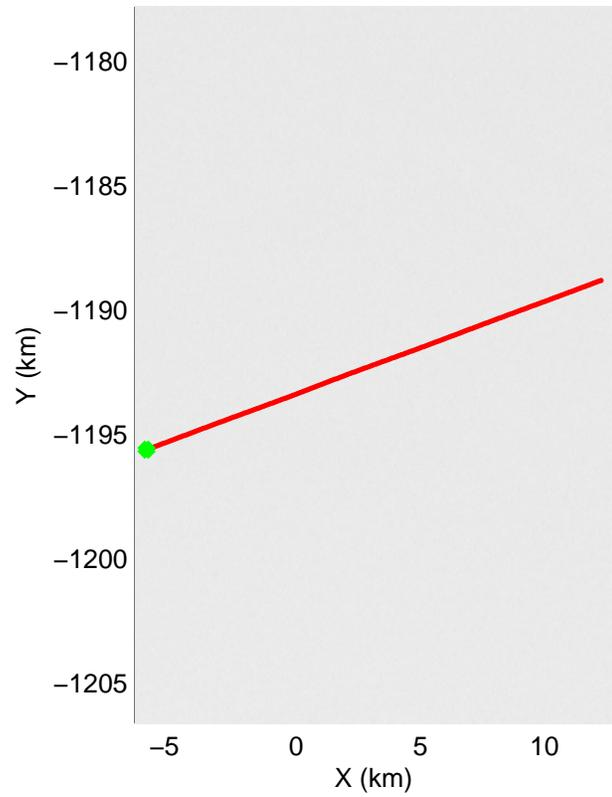

accum 2011_Greenland_P3: "NEIS 04" 20110502_01_033: 12:23:19.2 to 12:25:28.0 GPS






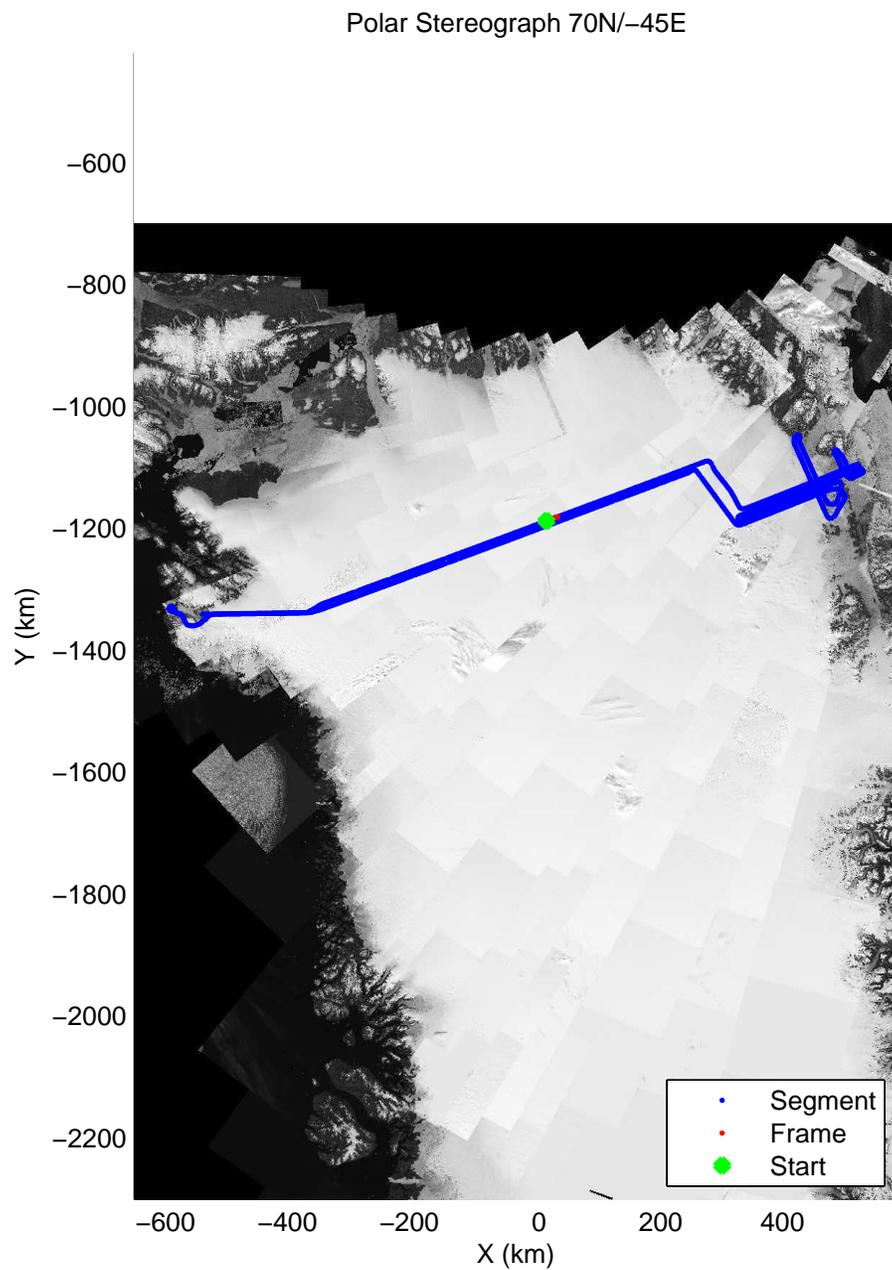
accum 2011_Greenland_P3: "NEIS 04" 20110502_01_034: 12:25:28.1 to 12:27:35.7 GPS






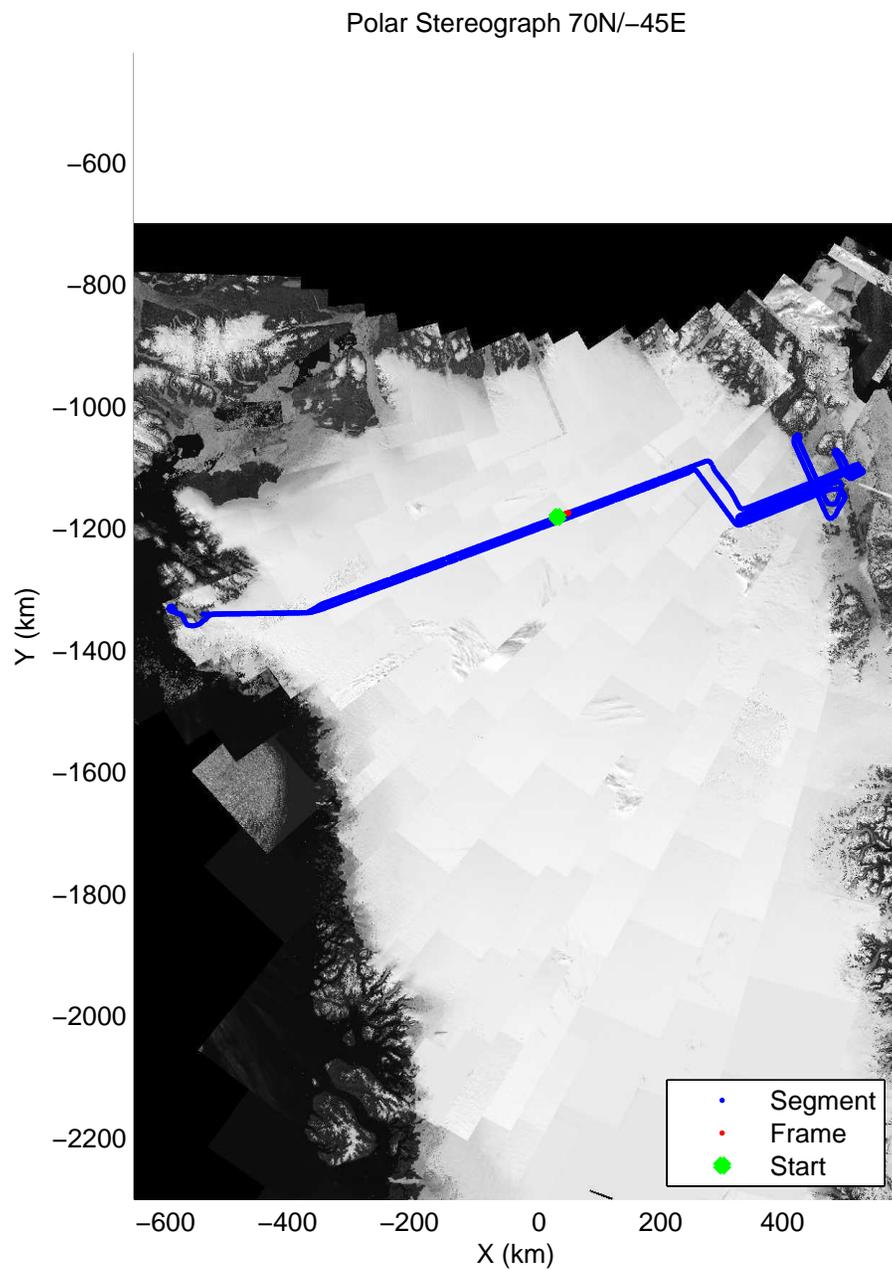
accum 2011_Greenland_P3: "NEIS 04" 20110502_01_035: 12:27:35.9 to 12:29:43.4 GPS






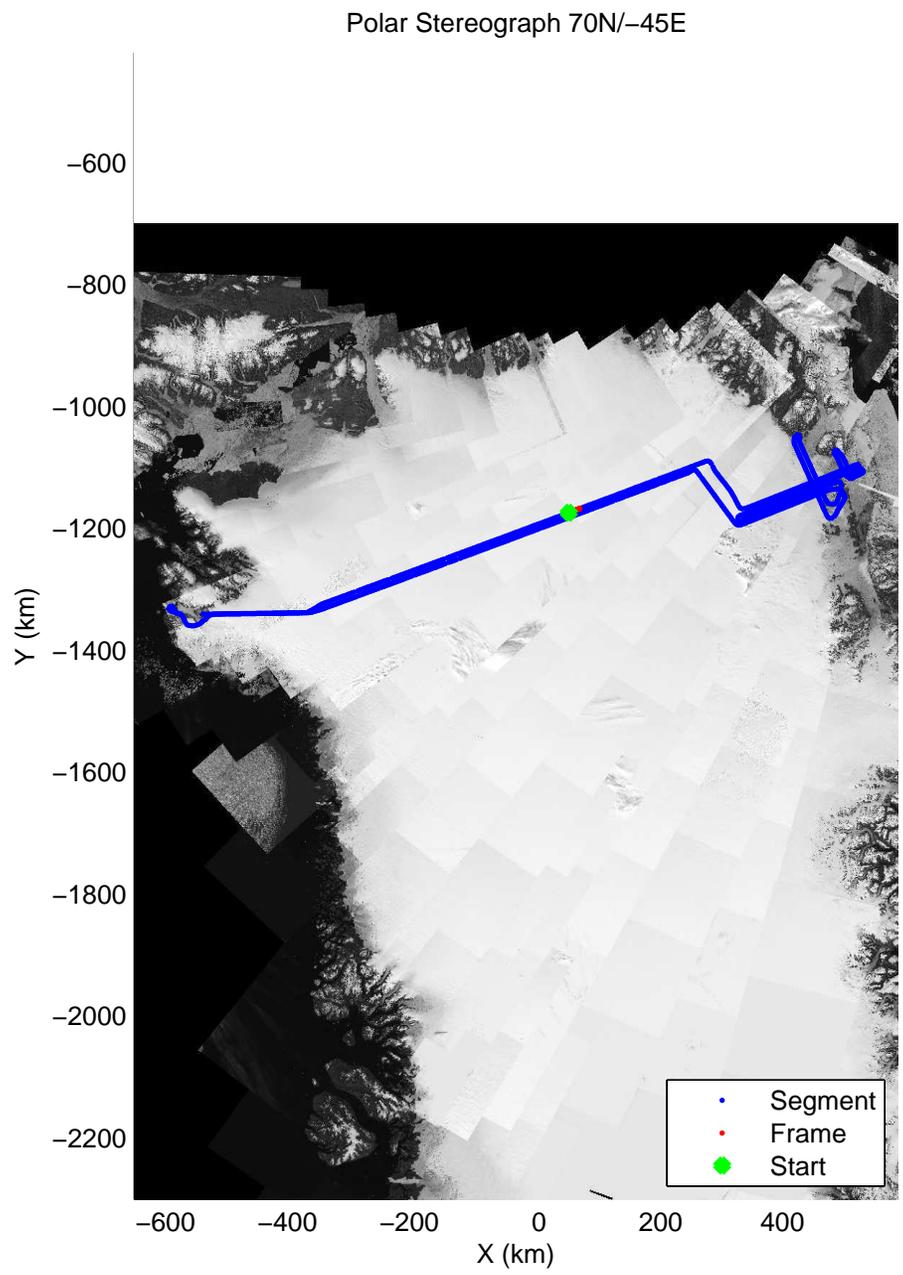
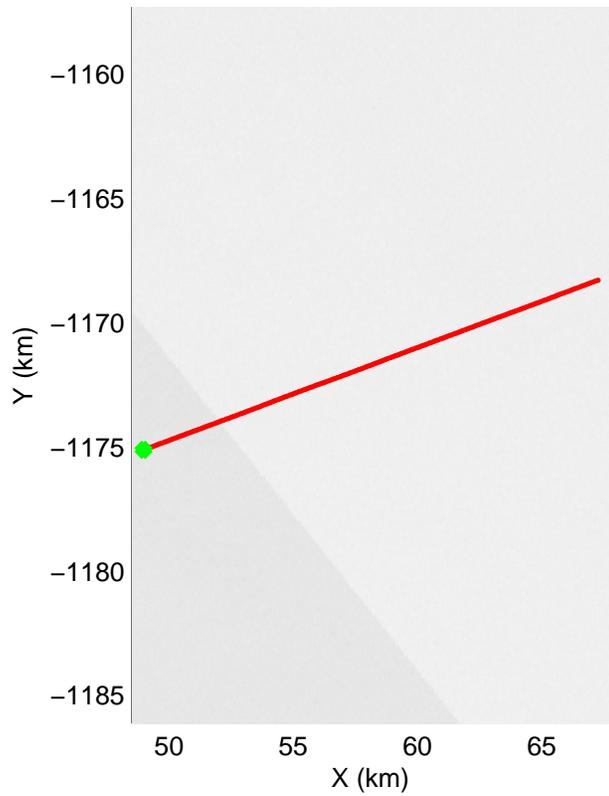
accum 2011_Greenland_P3: "NEIS 04" 20110502_01_036: 12:29:43.6 to 12:31:52.9 GPS






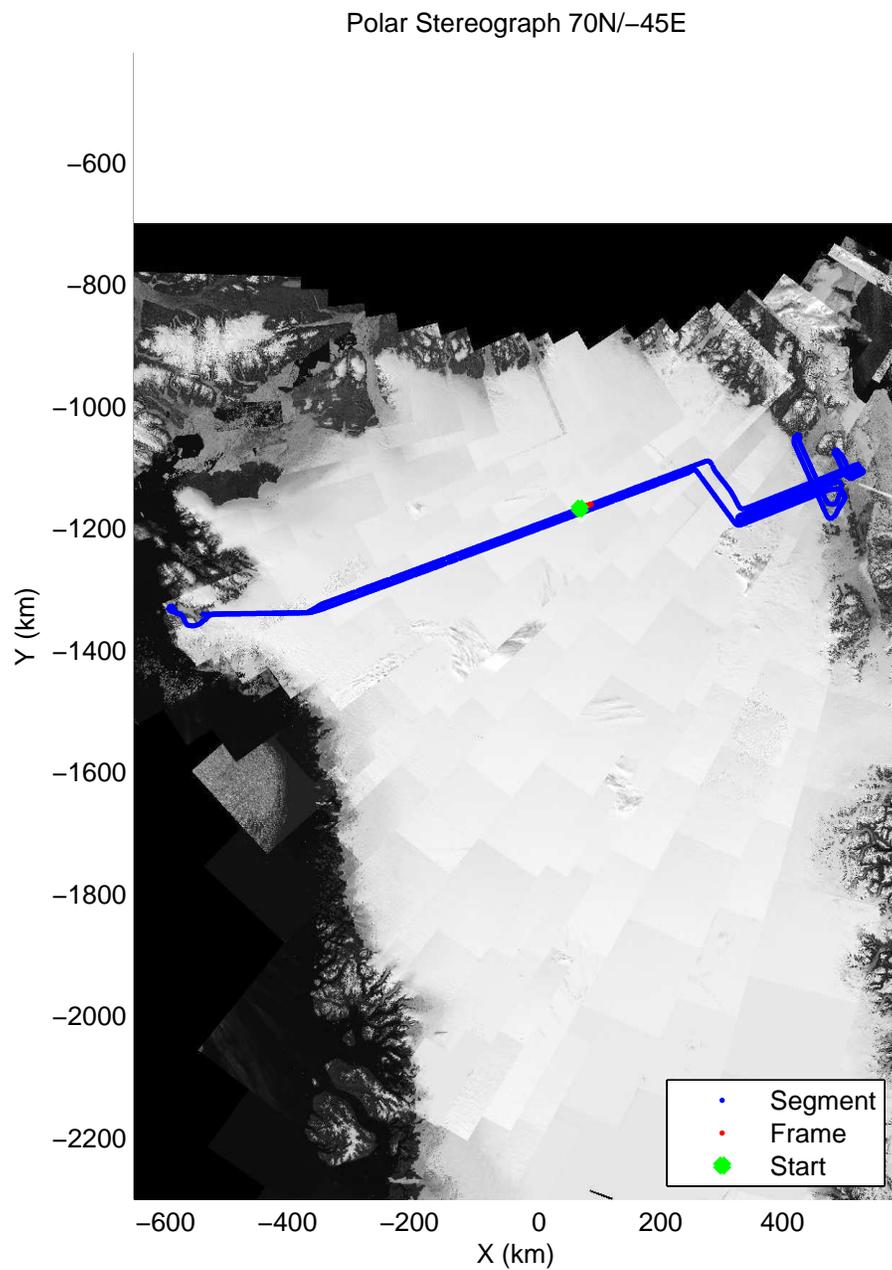
accum 2011_Greenland_P3: "NEIS 04" 20110502_01_037: 12:31:53.1 to 12:34:04.3 GPS






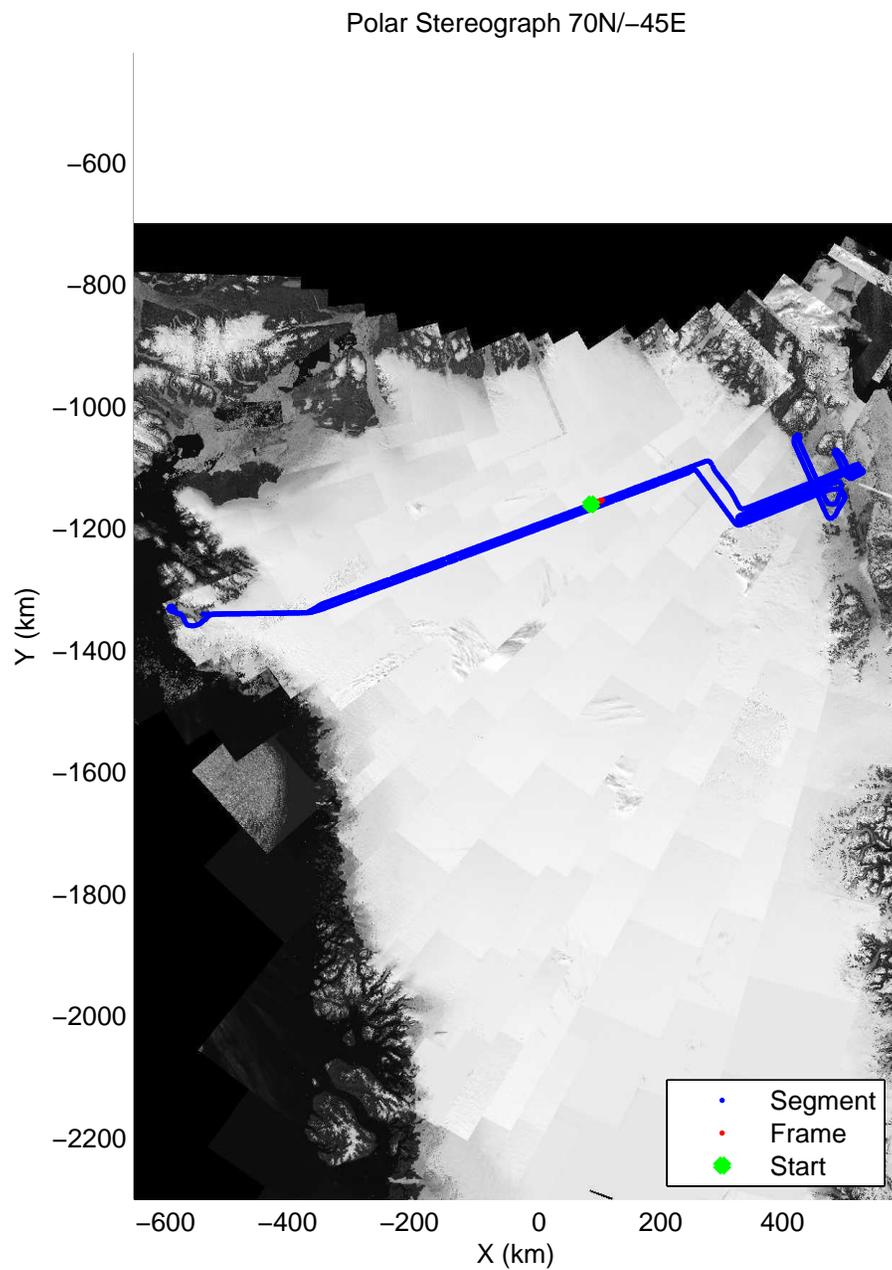
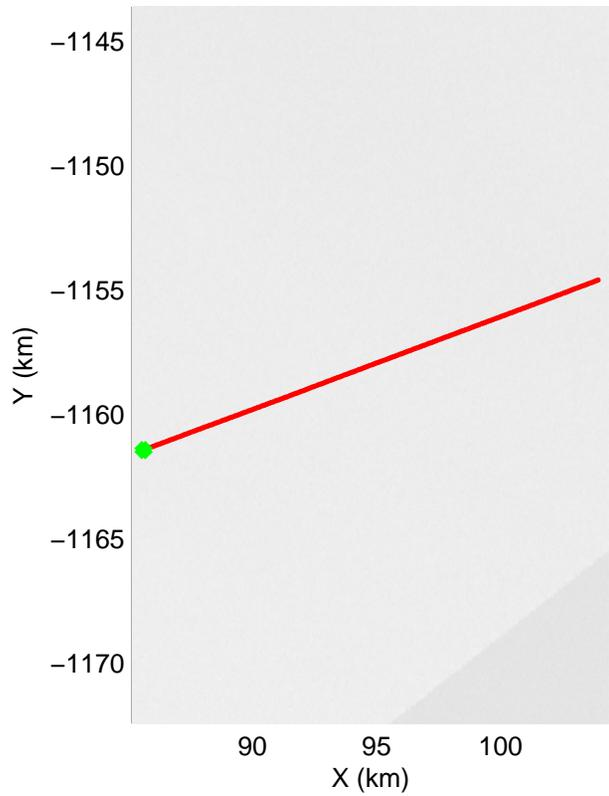
accum 2011_Greenland_P3: "NEIS 04" 20110502_01_038: 12:34:04.6 to 12:36:16.5 GPS






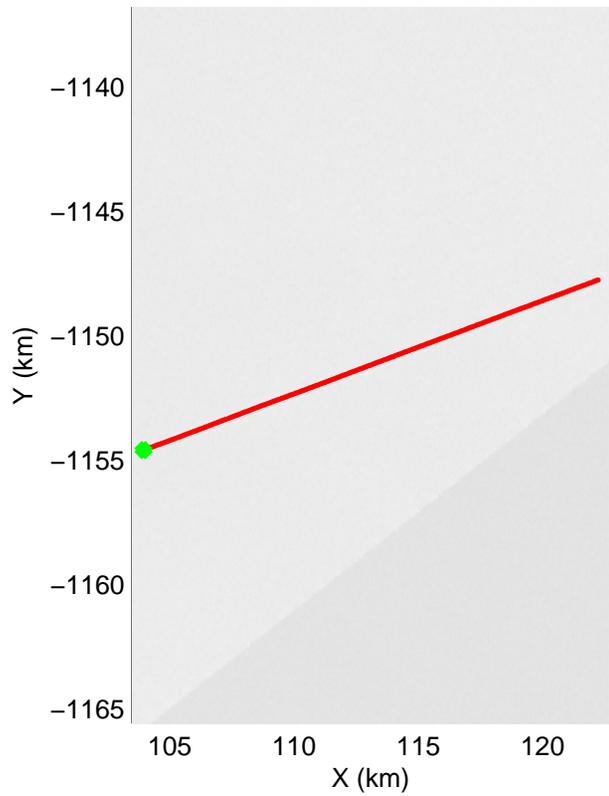
accum 2011_Greenland_P3: "NEIS 04" 20110502_01_039: 12:36:16.8 to 12:38:28.7 GPS



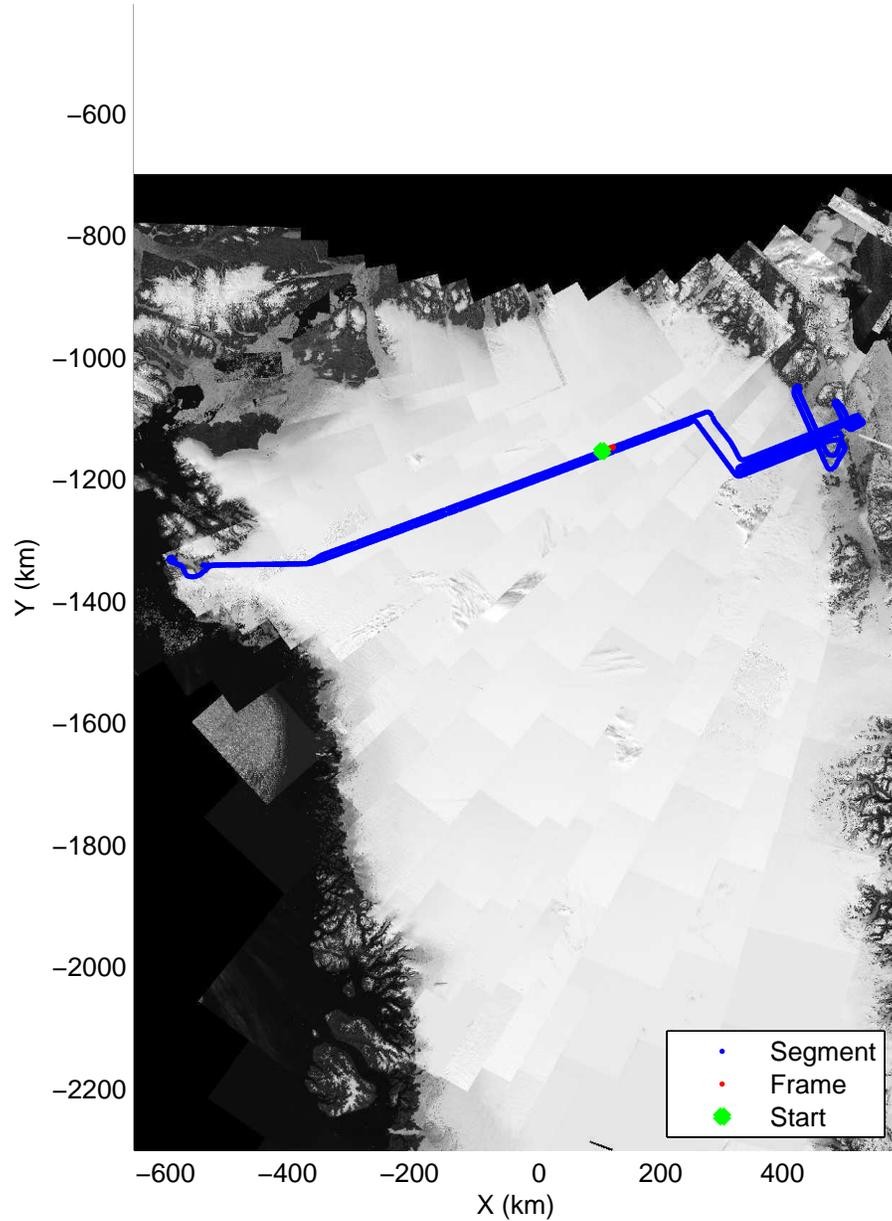


accum 2011_Greenland_P3: "NEIS 04" 20110502_01_040: 12:38:29.0 to 12:40:40.6 GPS




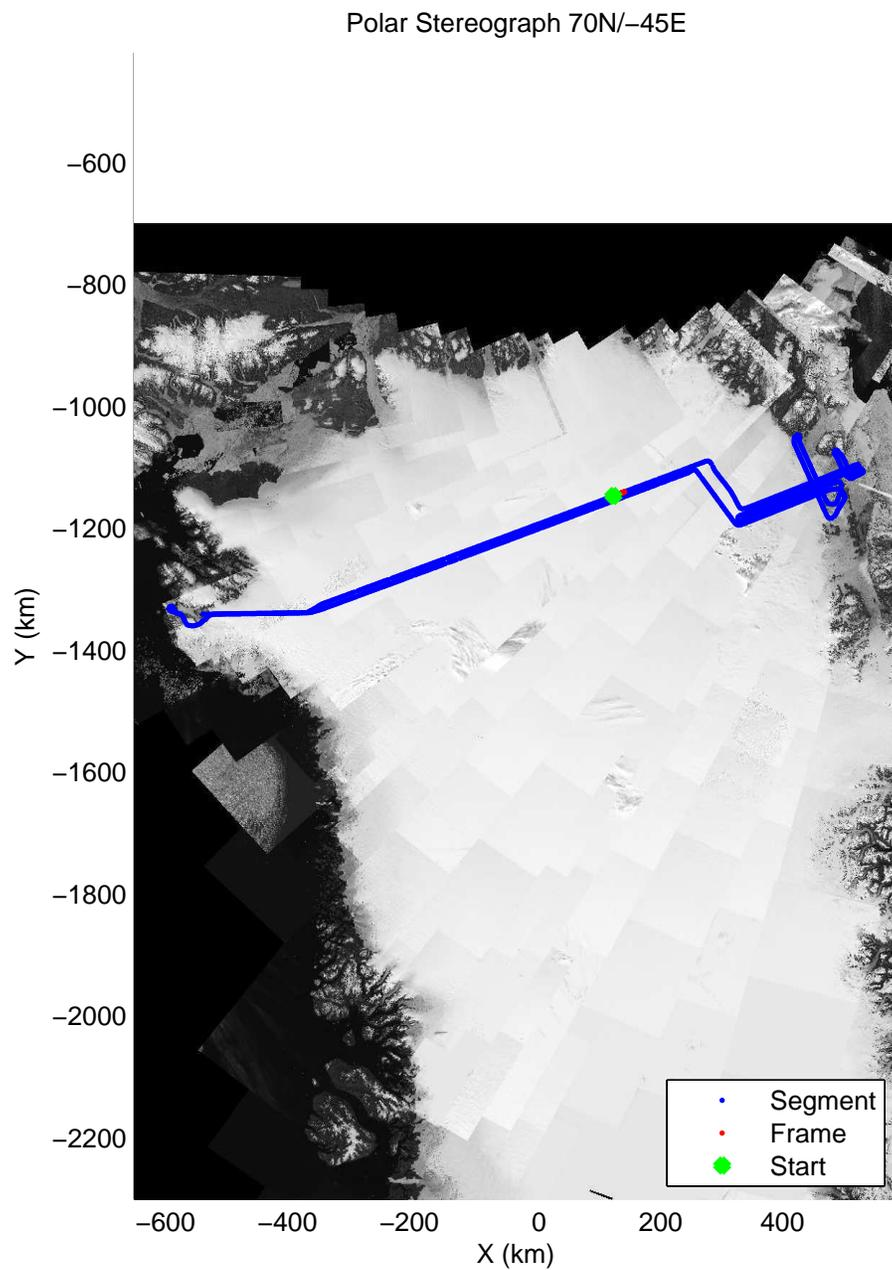
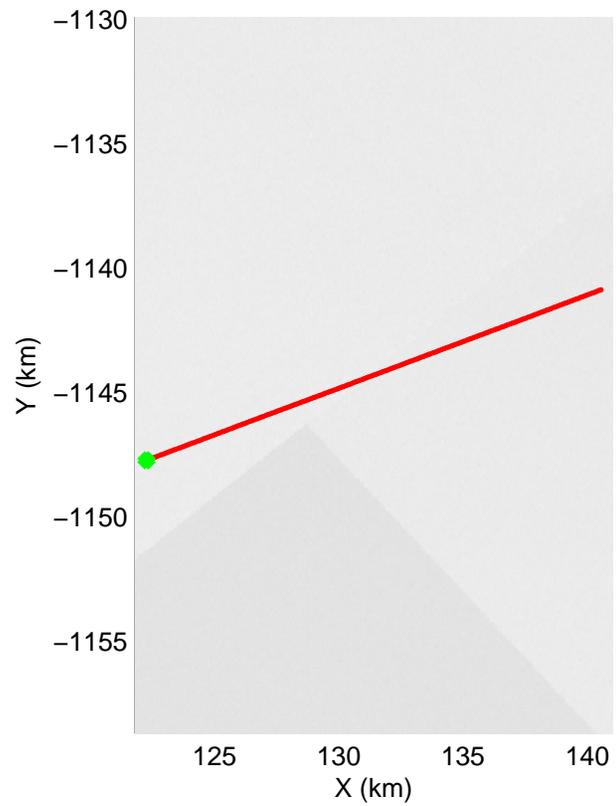


Polar Stereograph 70N/-45E




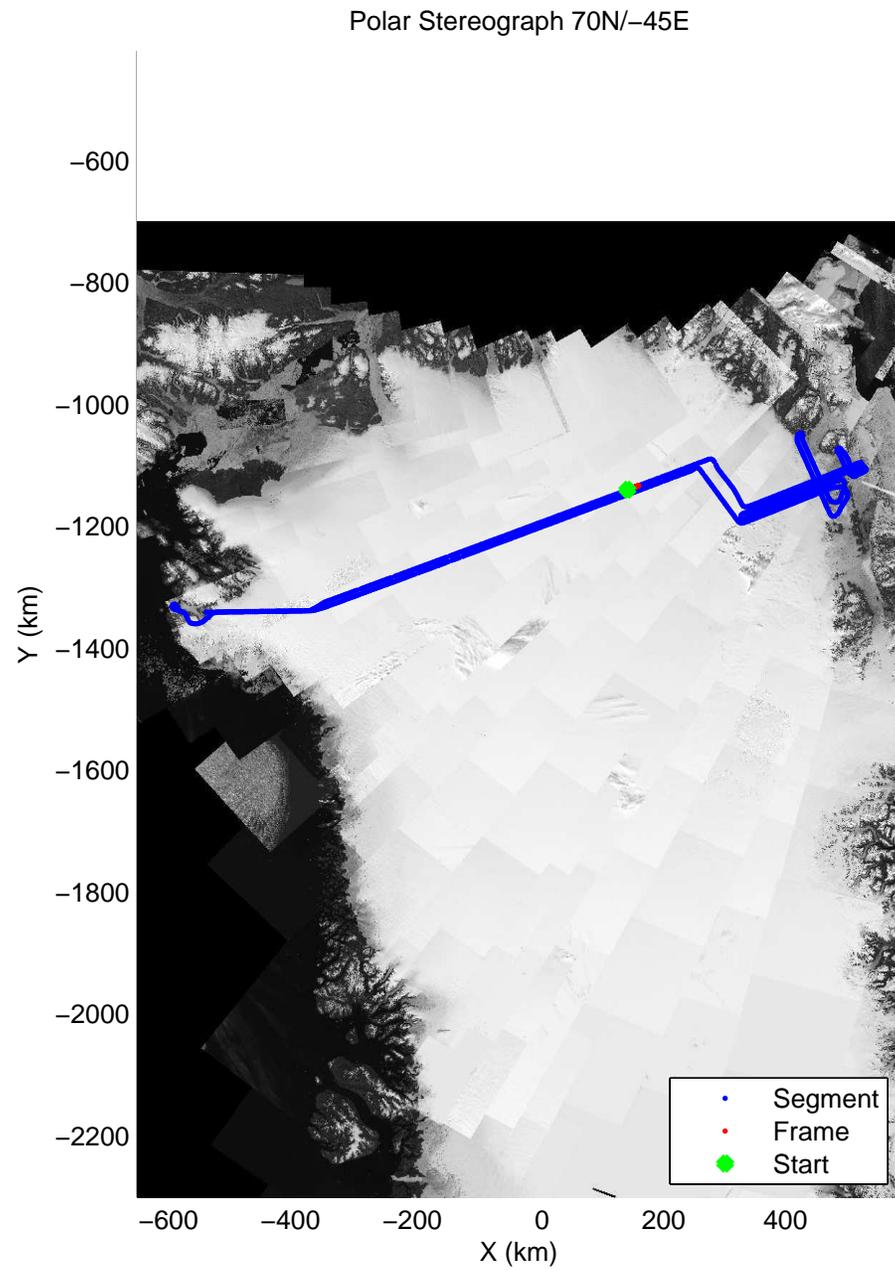

accum 2011_Greenland_P3: "NEIS 04" 20110502_01_041: 12:40:40.7 to 12:42:52.6 GPS






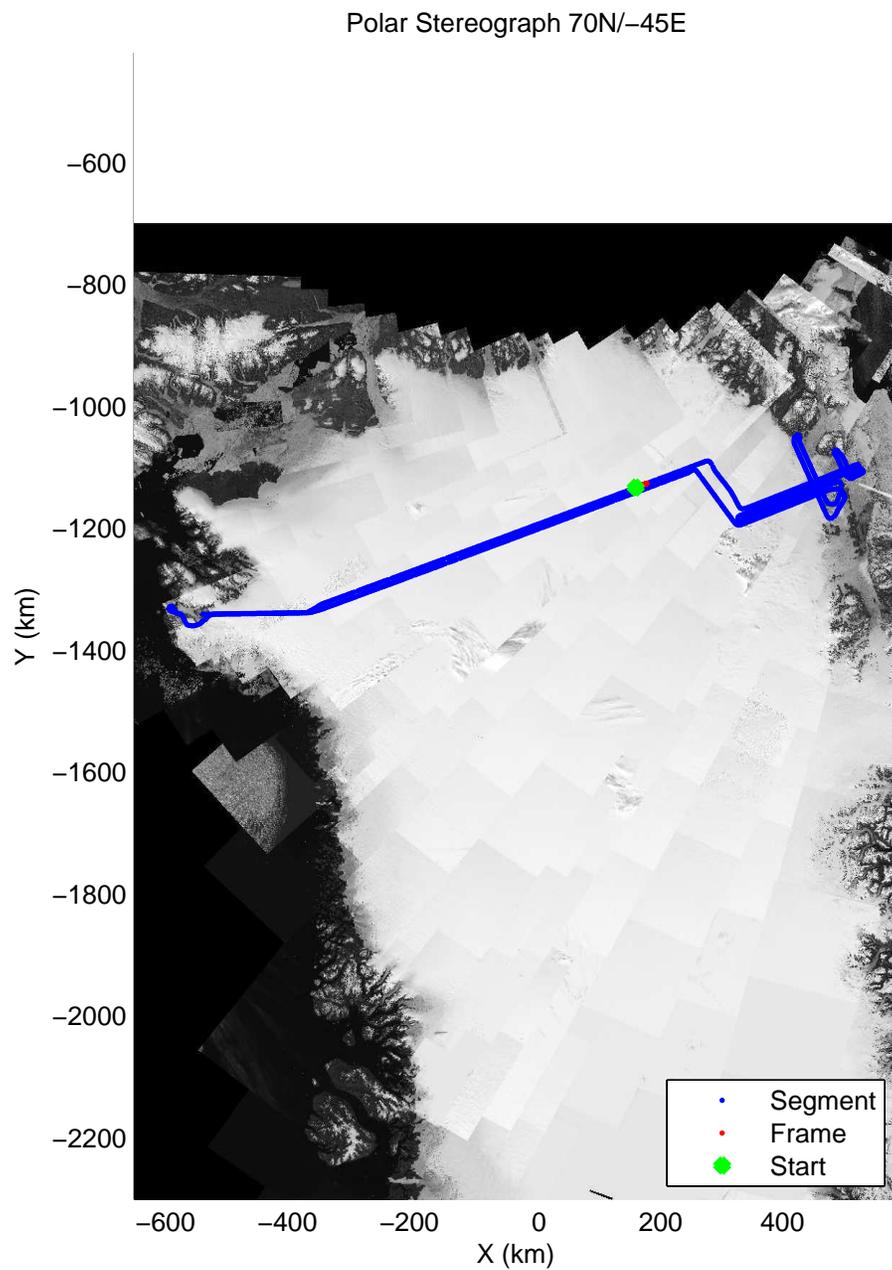
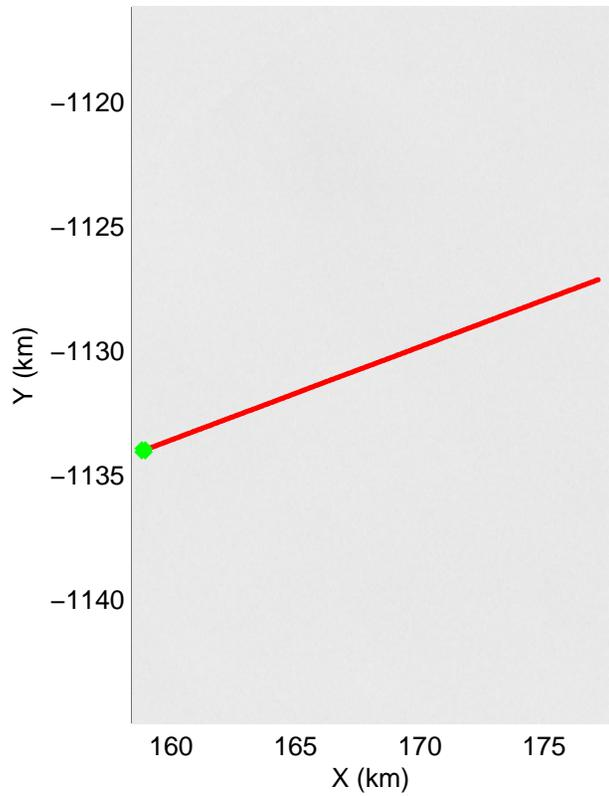
accum 2011_Greenland_P3: "NEIS 04" 20110502_01_042: 12:42:52.8 to 12:45:06.9 GPS






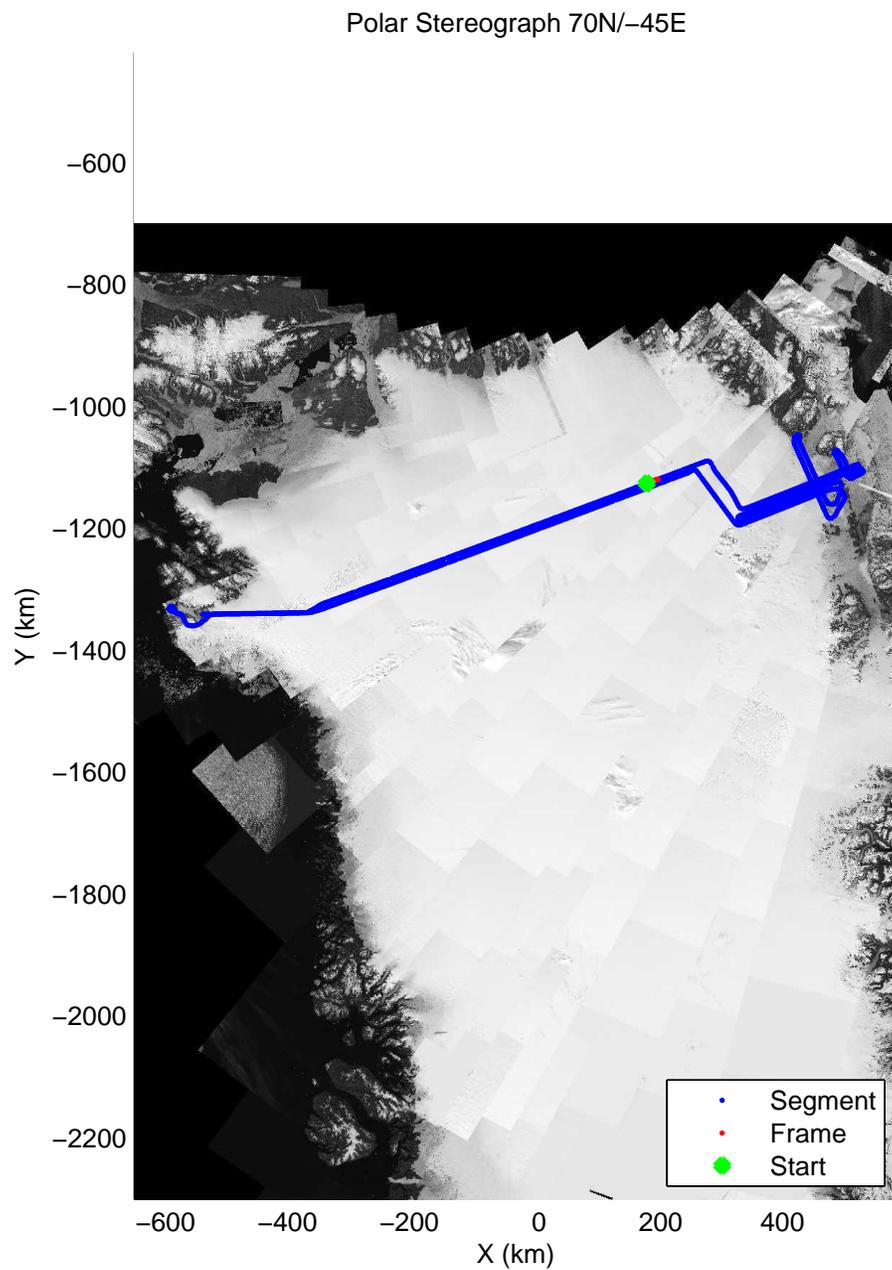
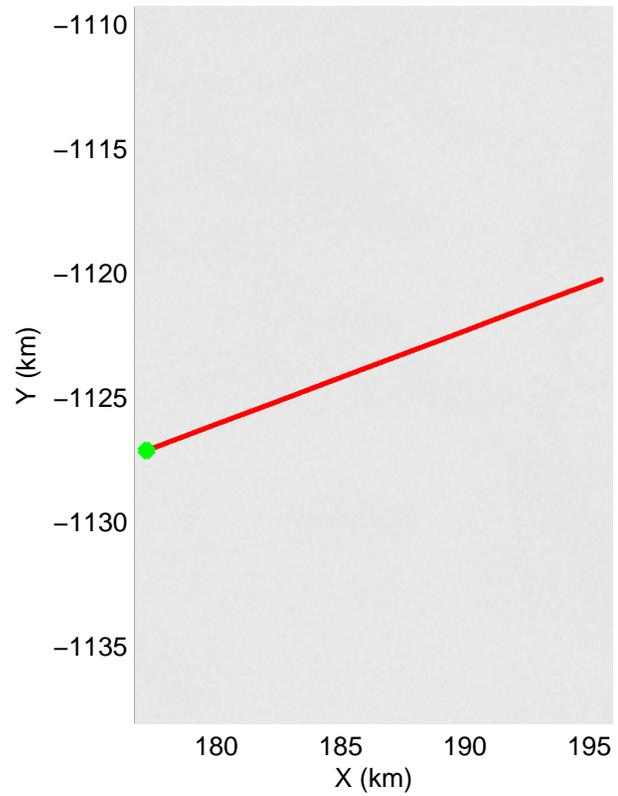
accum 2011_Greenland_P3: "NEIS 04" 20110502_01_043: 12:45:07.0 to 12:47:21.5 GPS






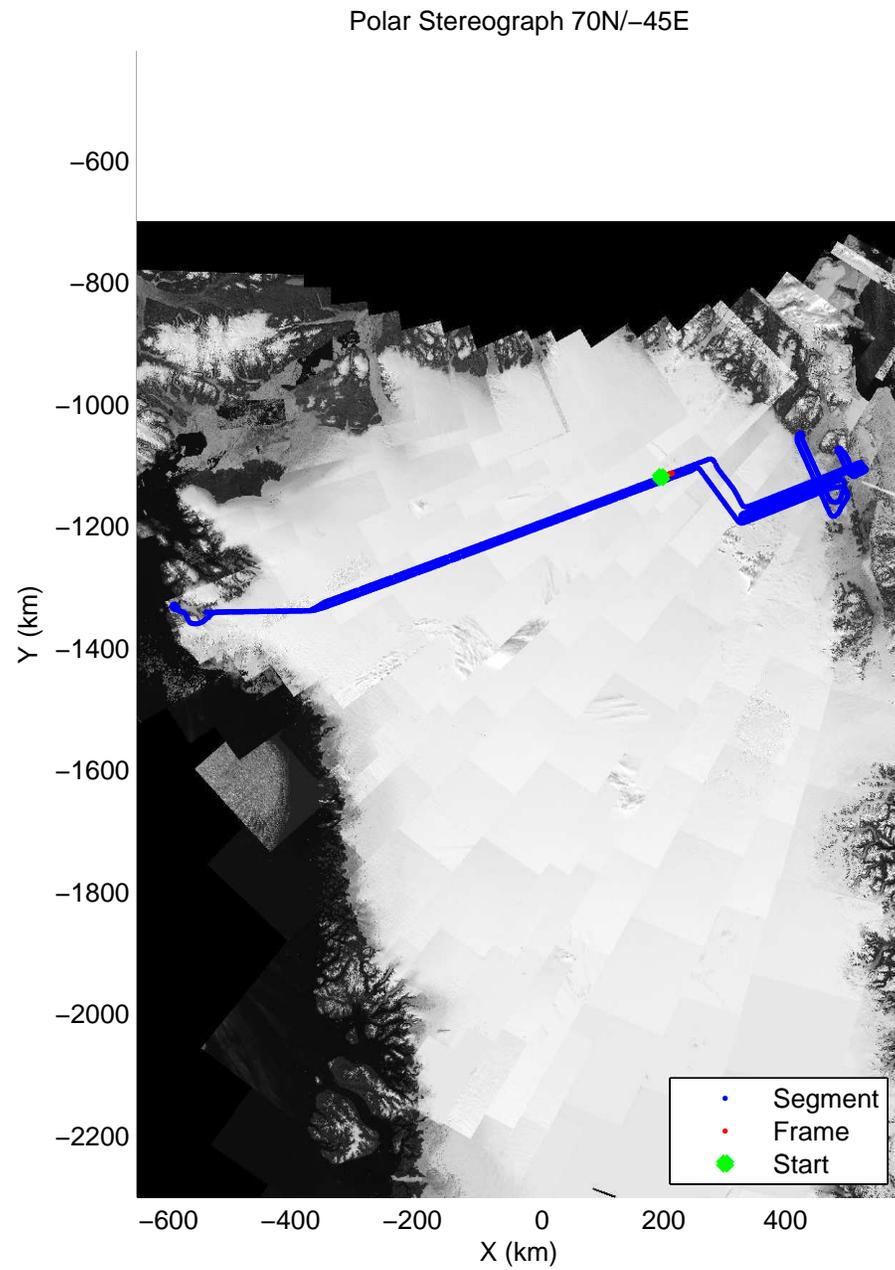
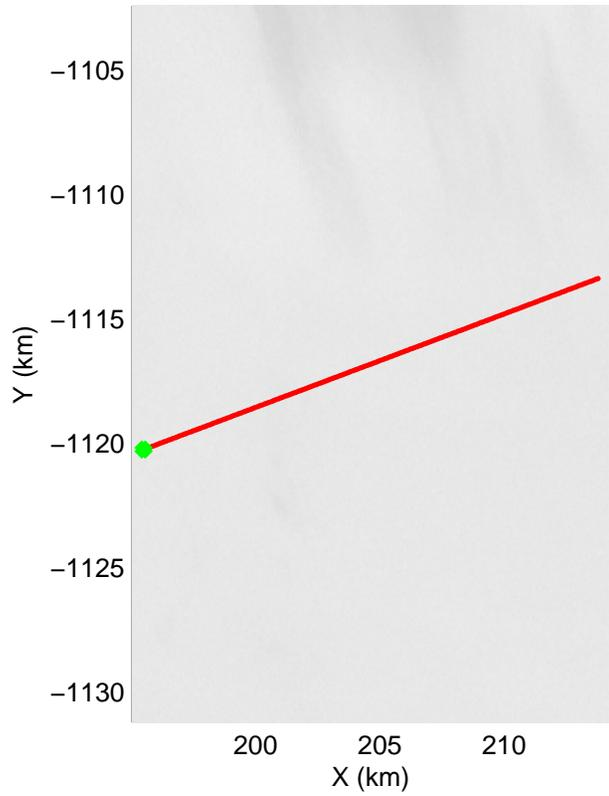

accum 2011_Greenland_P3: "NEIS 04" 20110502_01_044: 12:47:21.7 to 12:49:37.1 GPS






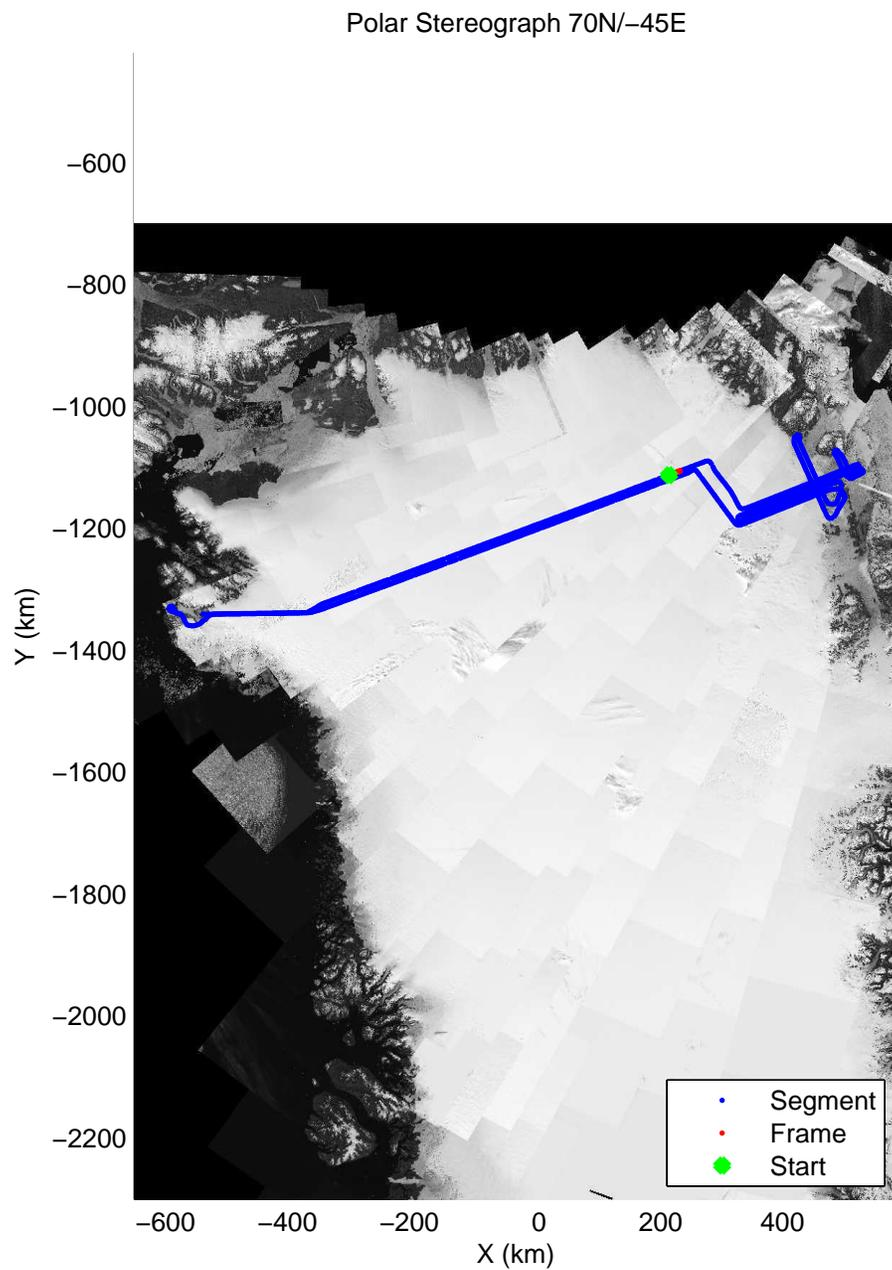
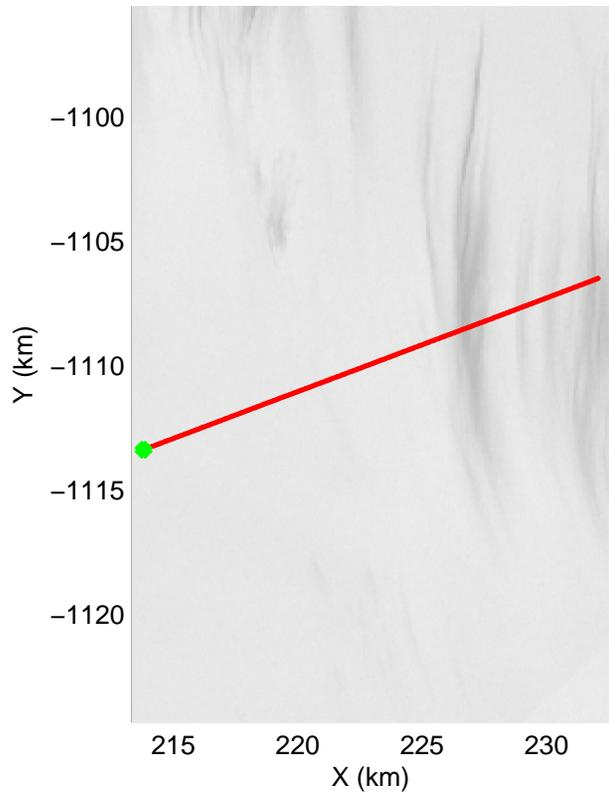
accum 2011_Greenland_P3: "NEIS 04" 20110502_01_045: 12:49:37.3 to 12:51:53.0 GPS






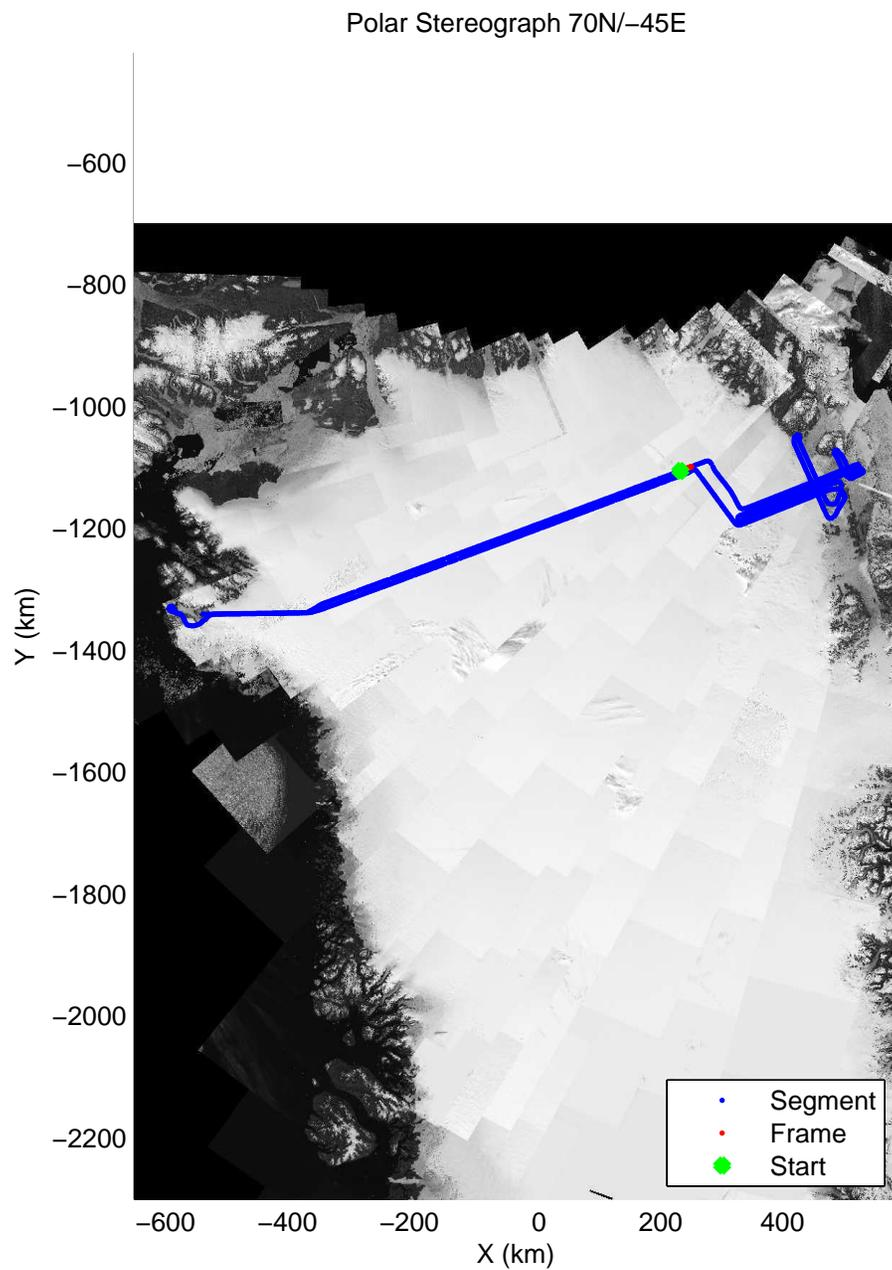
accum 2011_Greenland_P3: "NEIS 04" 20110502_01_046: 12:51:53.2 to 12:54:09.0 GPS






accum 2011_Greenland_P3: "NEIS 04" 20110502_01_047: 12:54:09.2 to 12:56:24.4 GPS



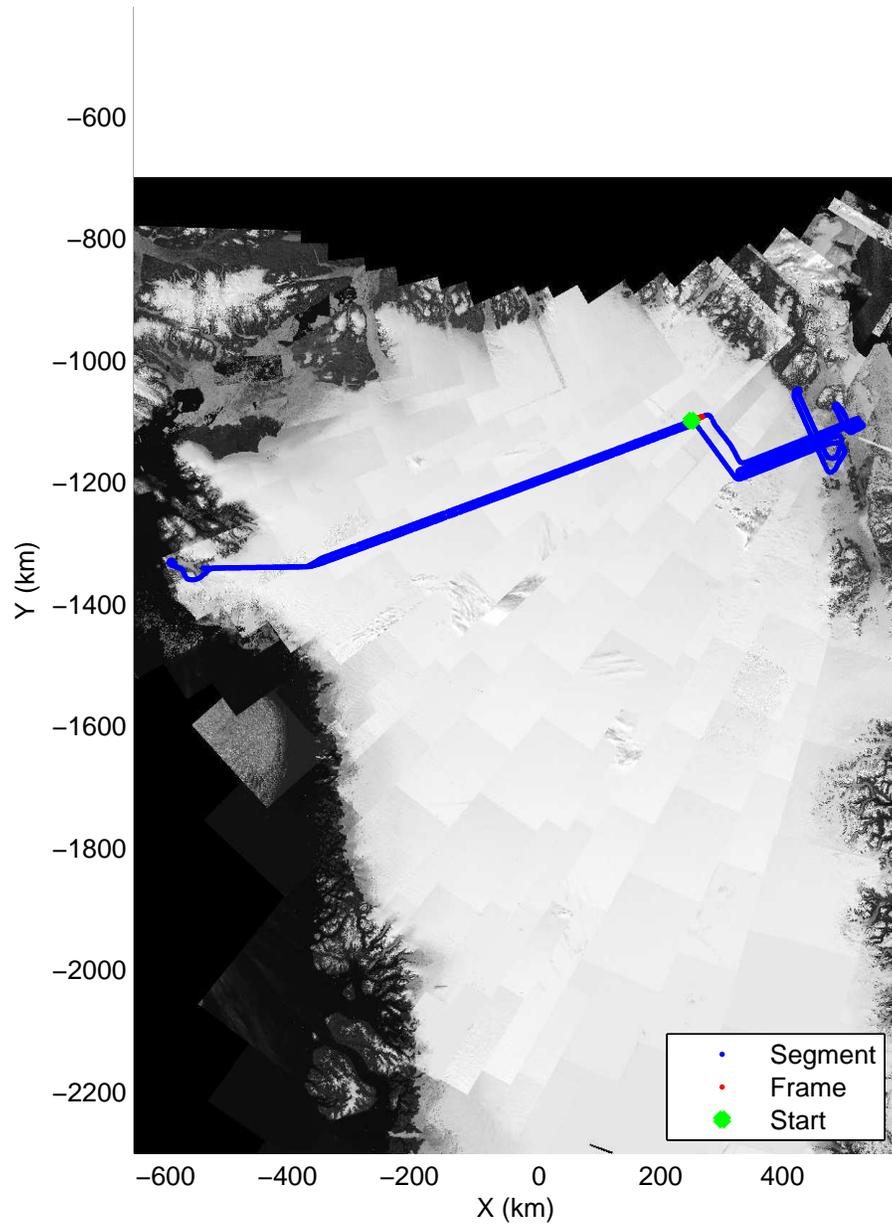


accum 2011_Greenland_P3: "NEIS 04" 20110502_01_048: 12:56:24.5 to 12:58:40.5 GPS




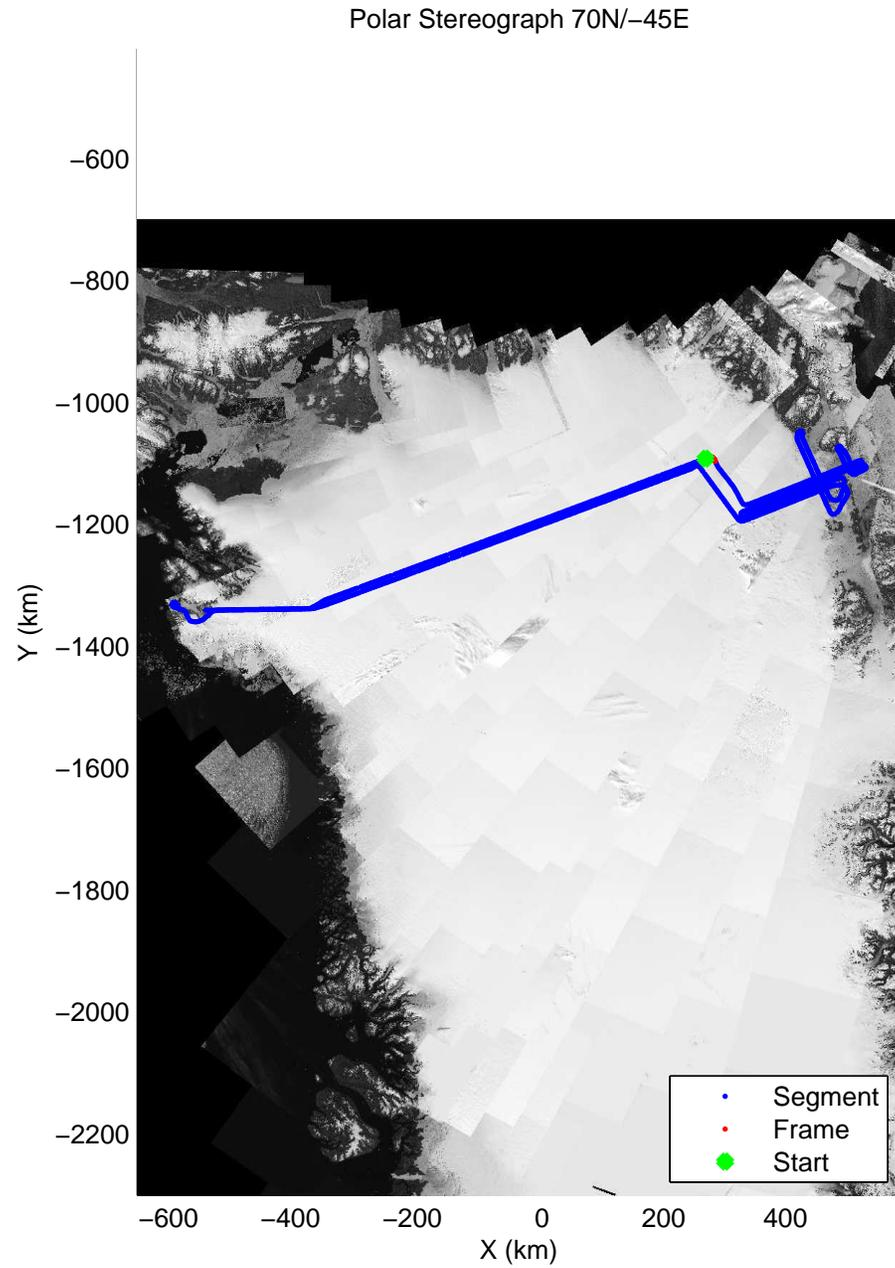
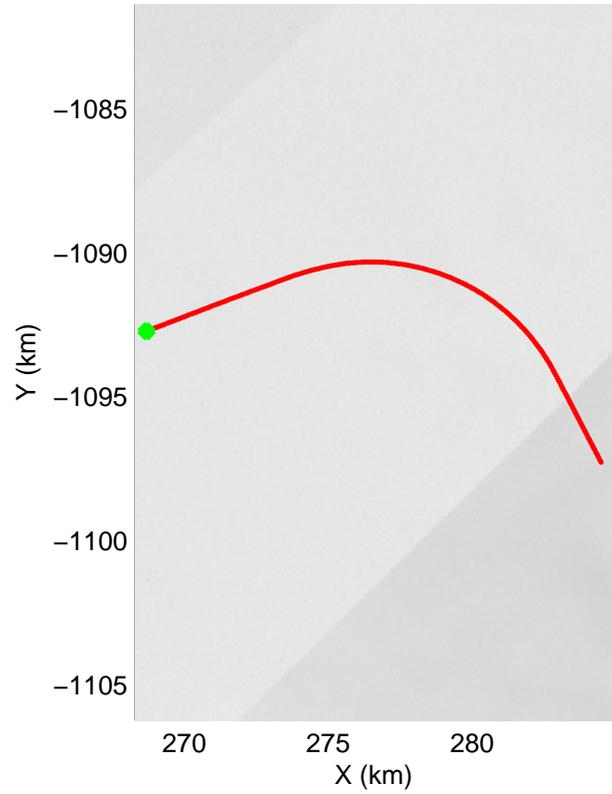
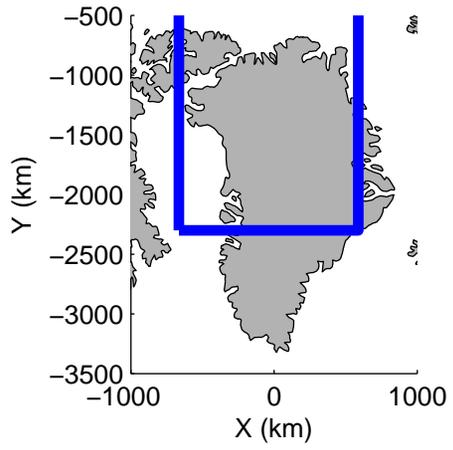


Polar Stereograph 70N/-45E




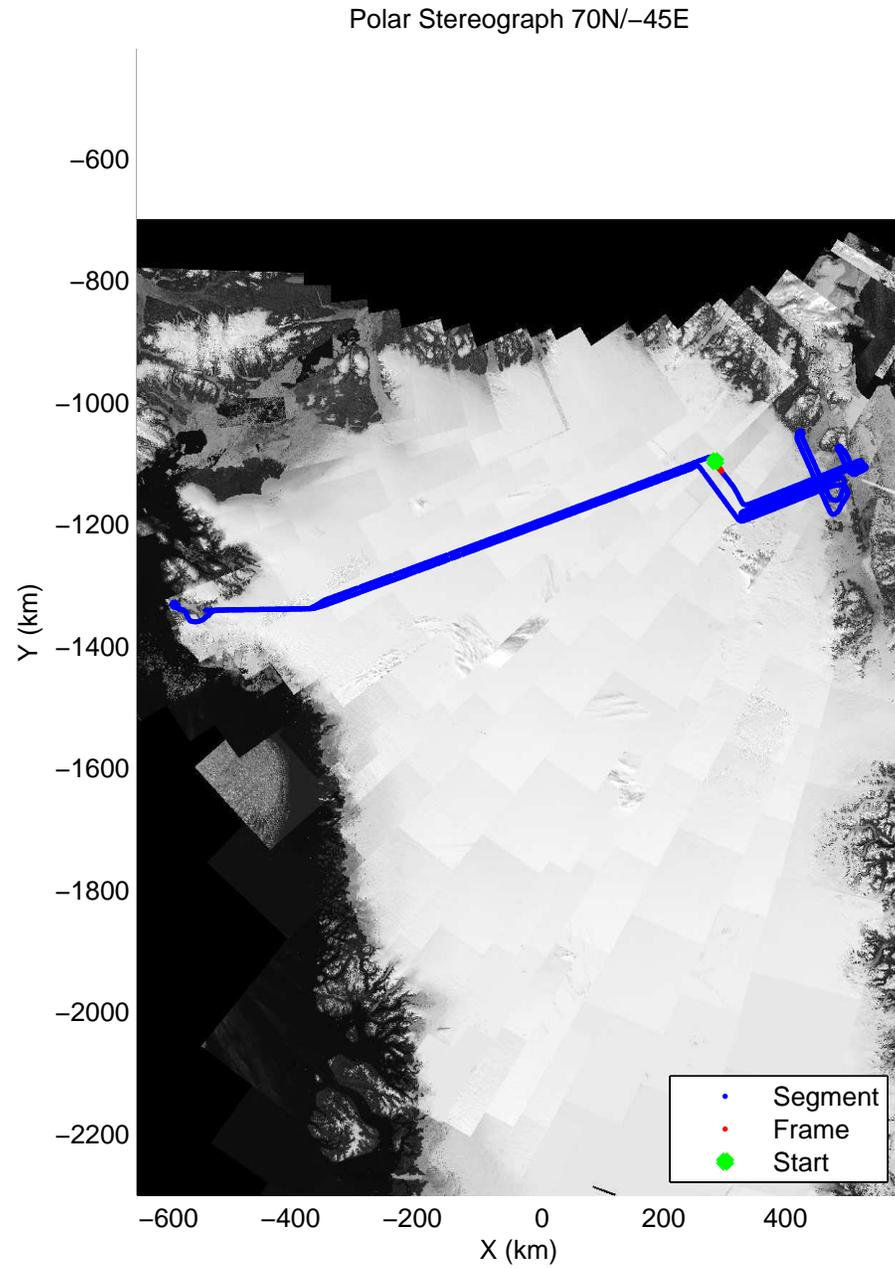
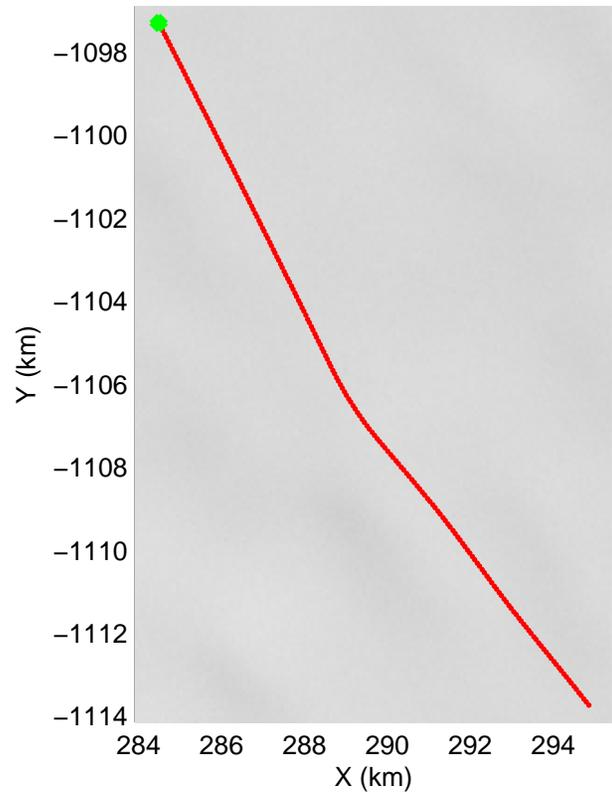
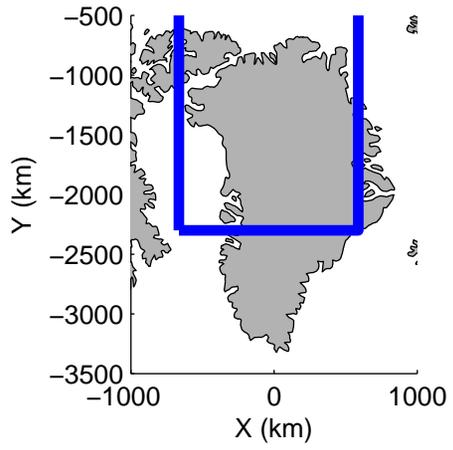
accum 2011_Greenland_P3: "NEIS 04" 20110502_01_049: 12:58:40.7 to 13:00:56.9 GPS






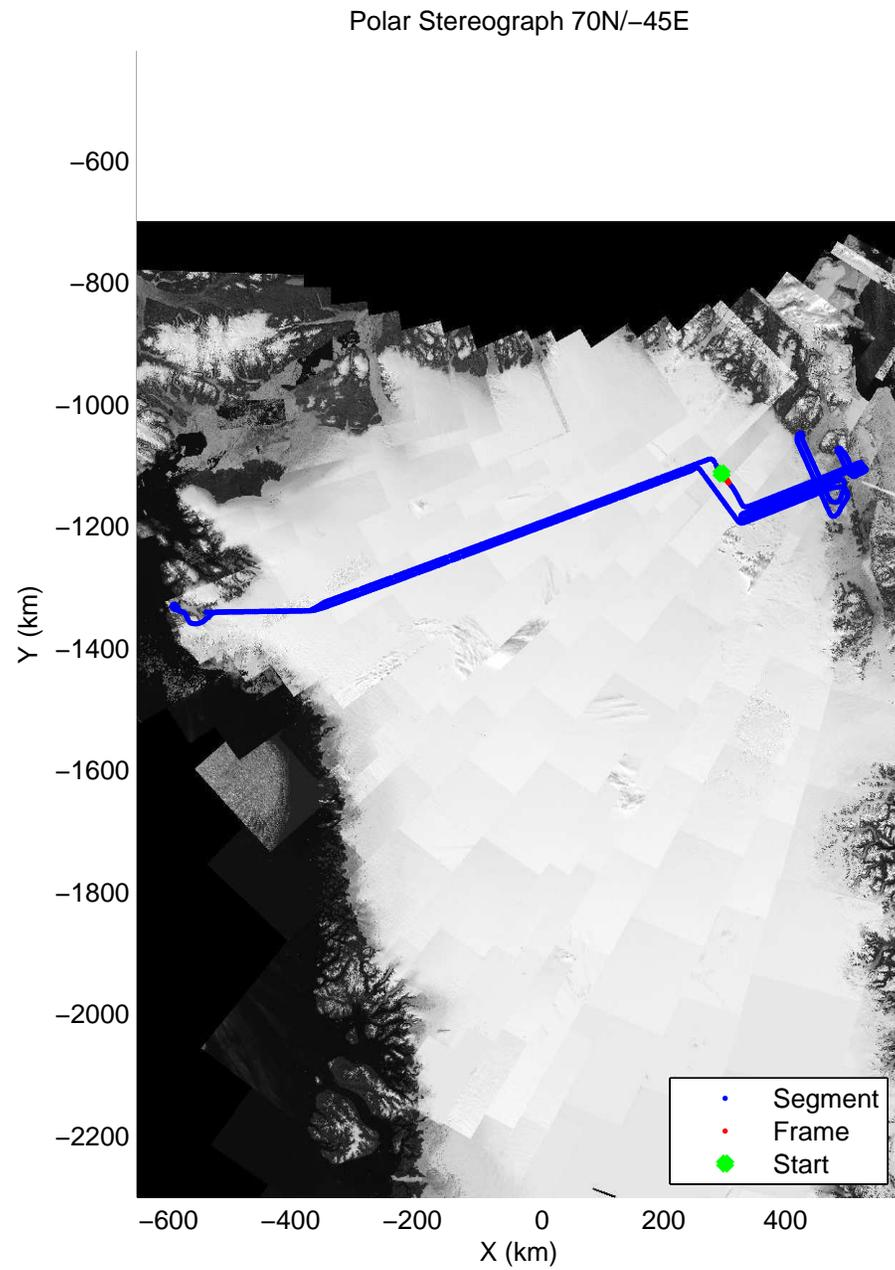
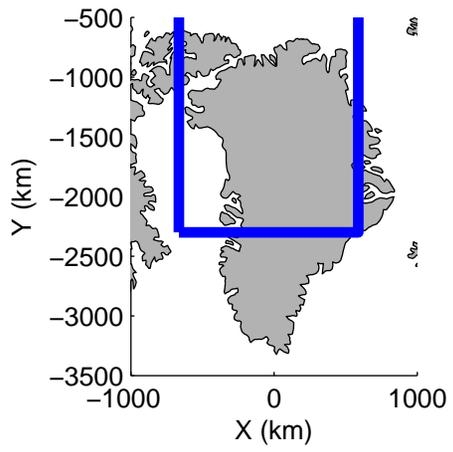
accum 2011_Greenland_P3: "NEIS 04" 20110502_01_050: 13:00:57.0 to 13:03:12.8 GPS






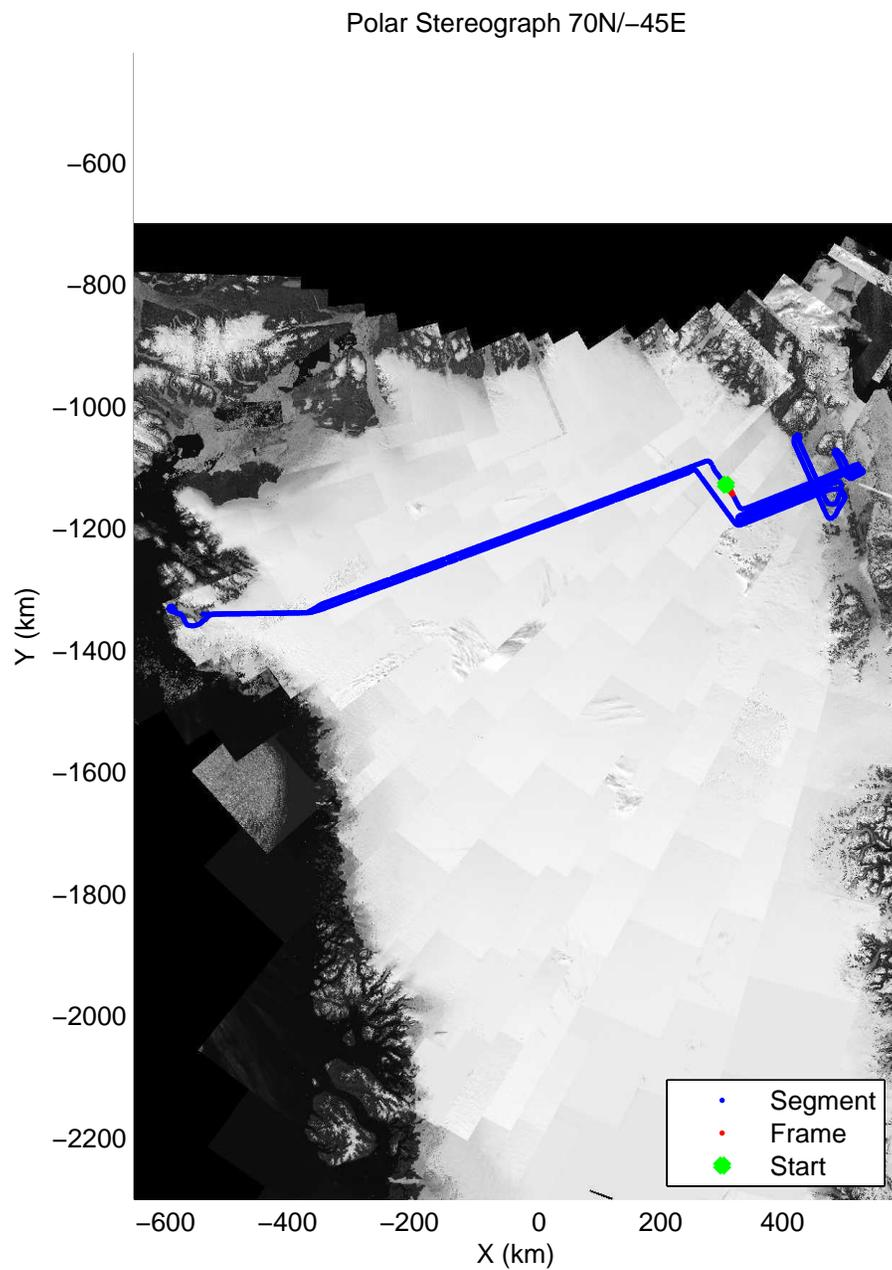
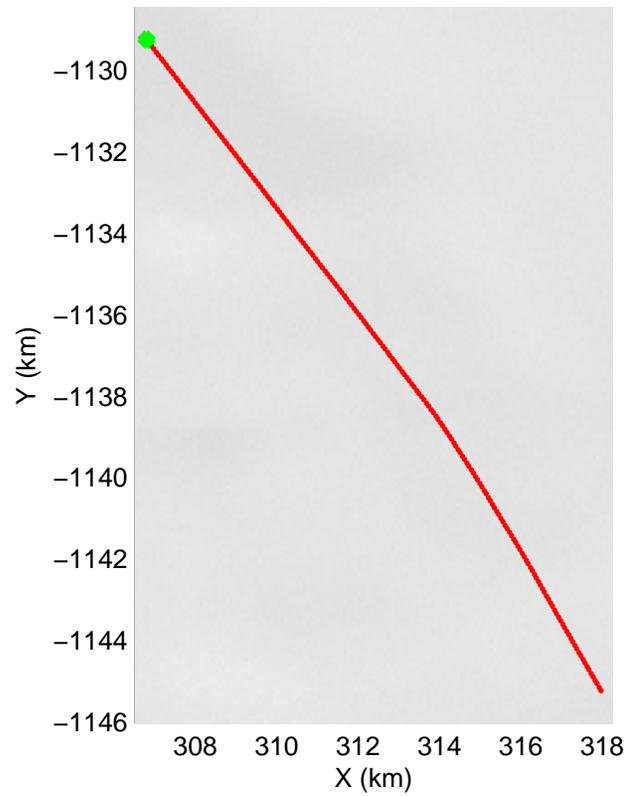
accum 2011_Greenland_P3: "NEIS 04" 20110502_01_051: 13:03:13.0 to 13:05:33.4 GPS






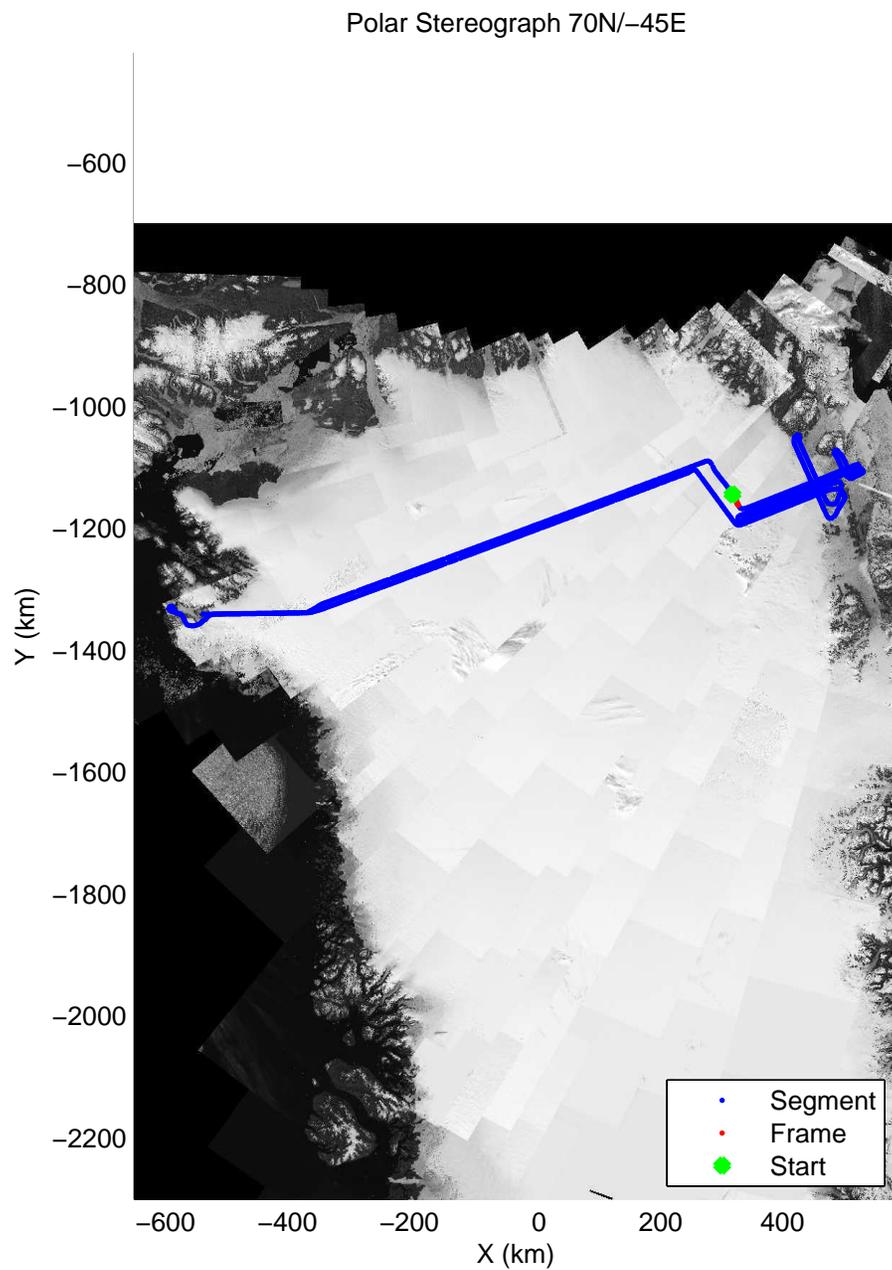
accum 2011_Greenland_P3: "NEIS 04" 20110502_01_052: 13:05:33.6 to 13:07:55.0 GPS






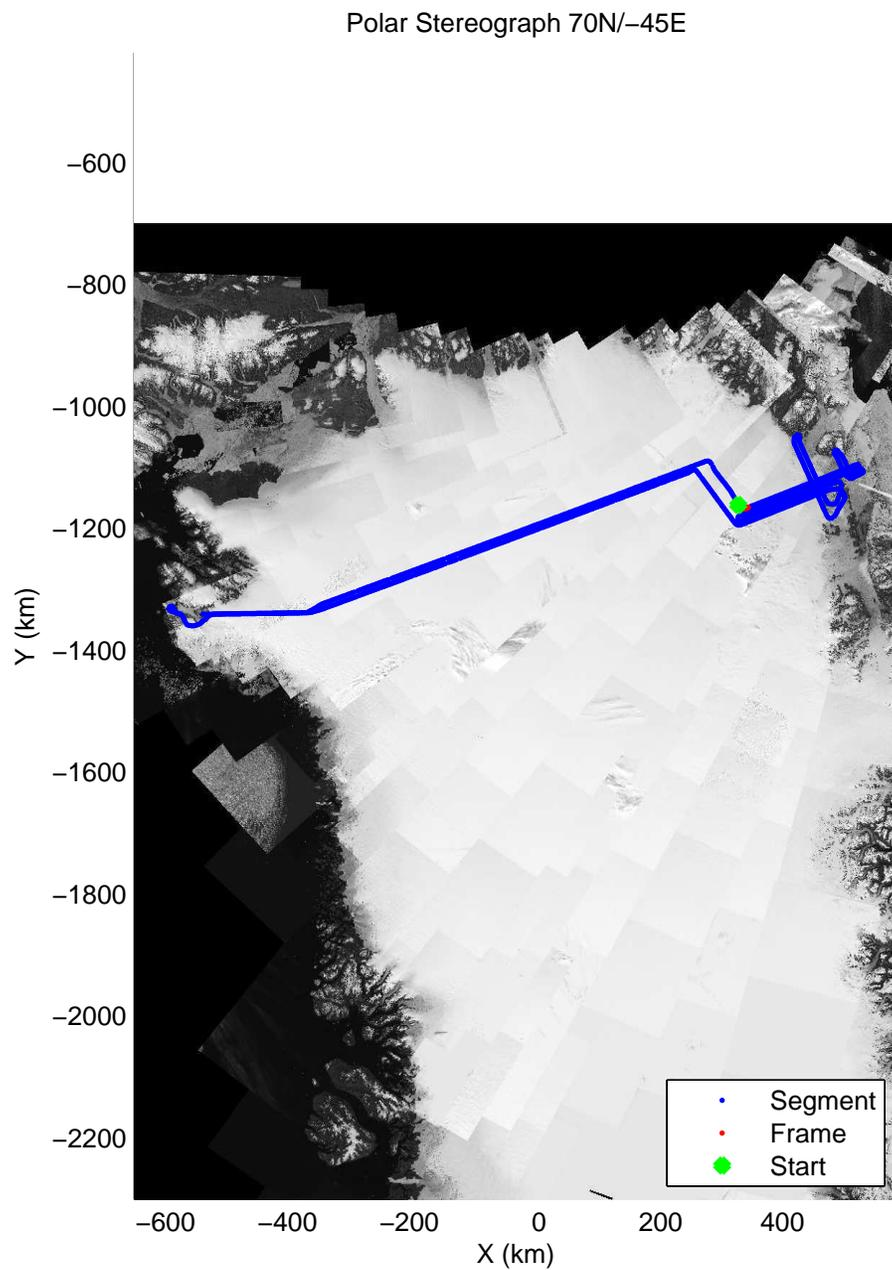
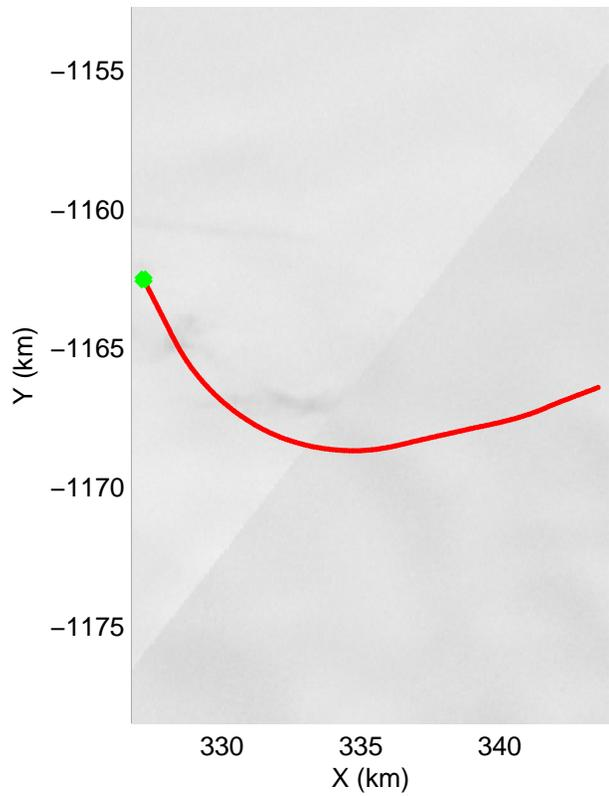
accum 2011_Greenland_P3: "NEIS 04" 20110502_01_053: 13:07:55.2 to 13:10:15.3 GPS






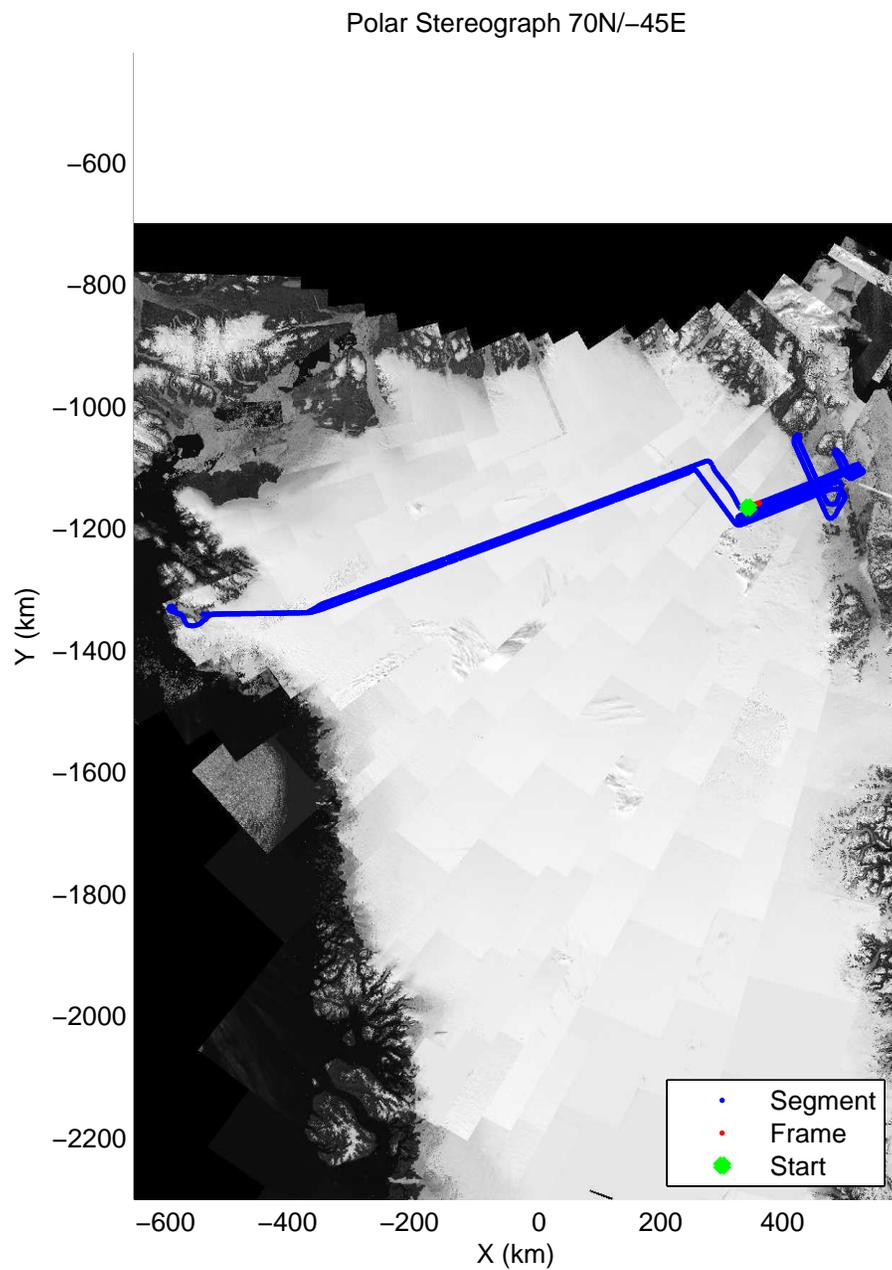
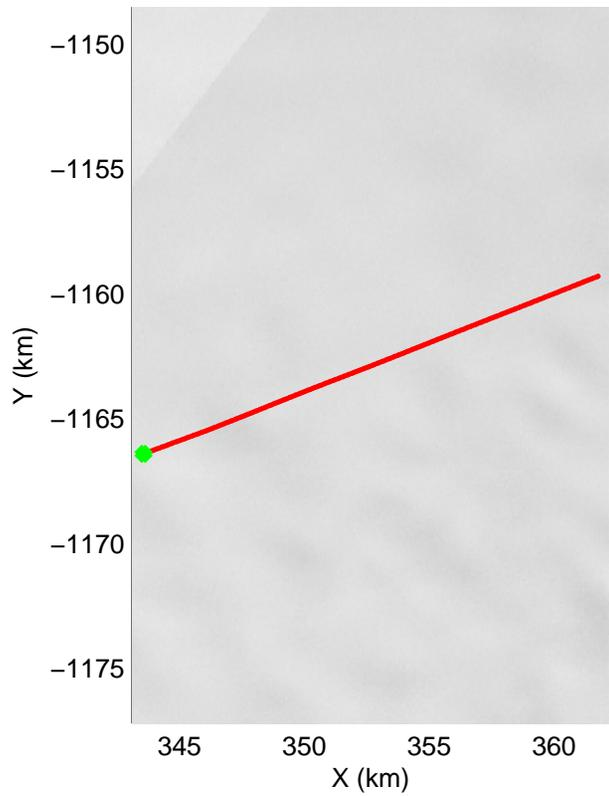
accum 2011_Greenland_P3: "NEIS 04" 20110502_01_054: 13:10:15.5 to 13:12:37.2 GPS






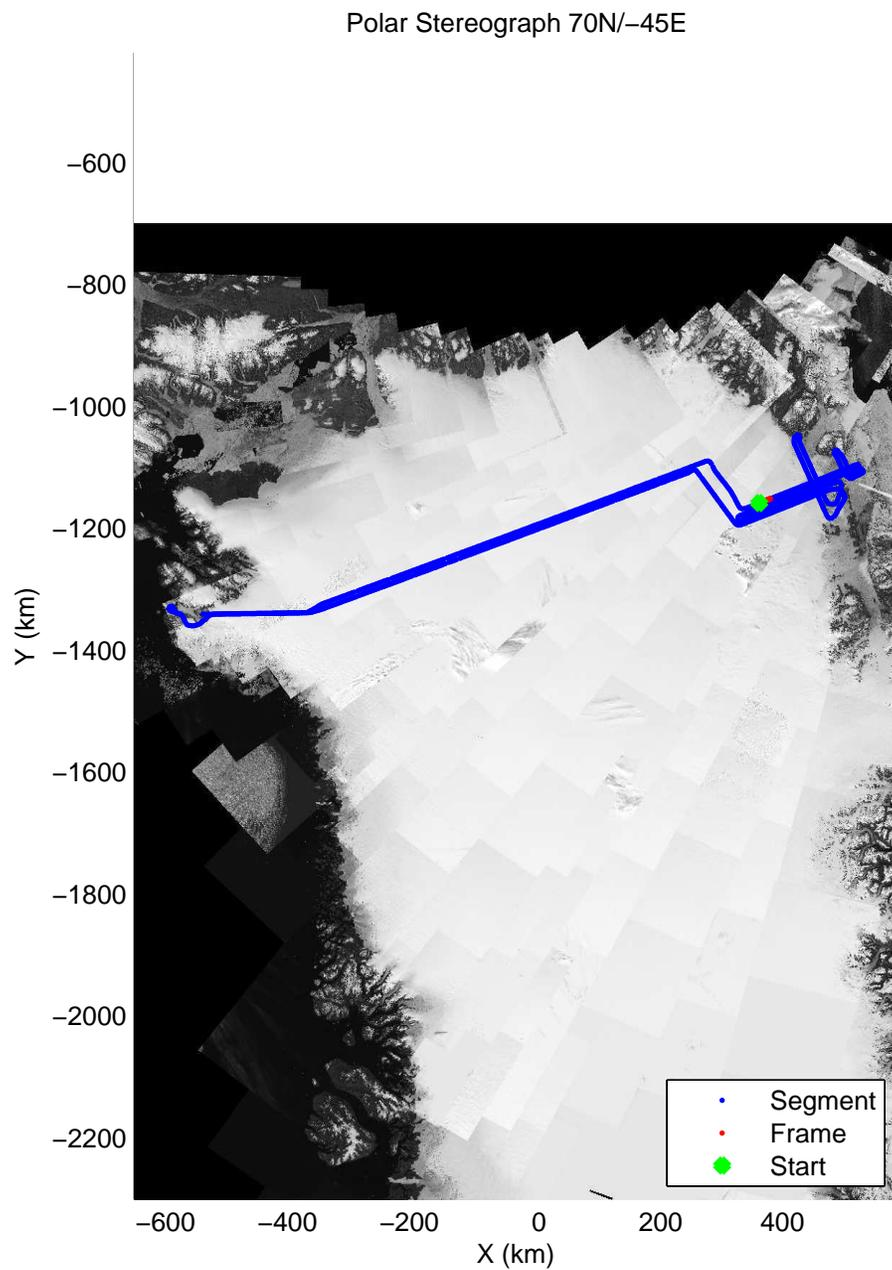
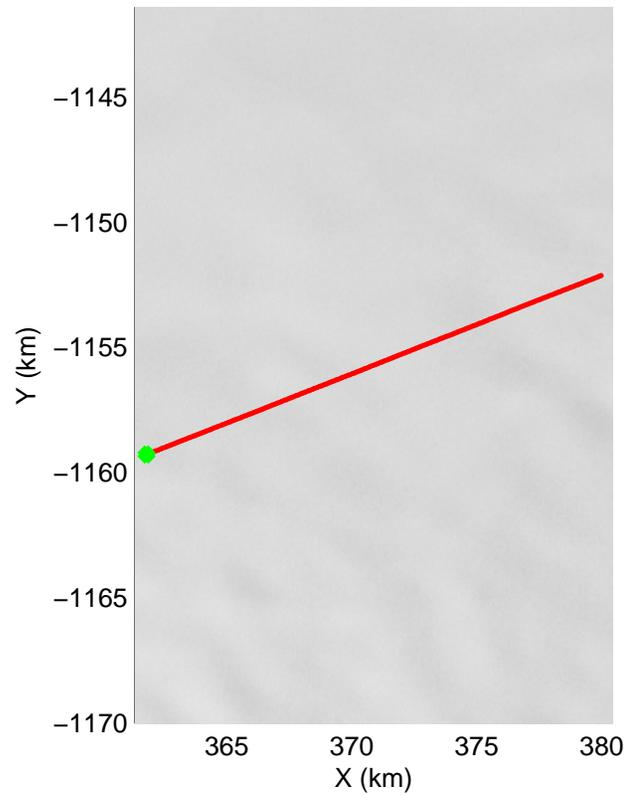
accum 2011_Greenland_P3: "NEIS 04" 20110502_01_055: 13:12:37.3 to 13:15:02.1 GPS






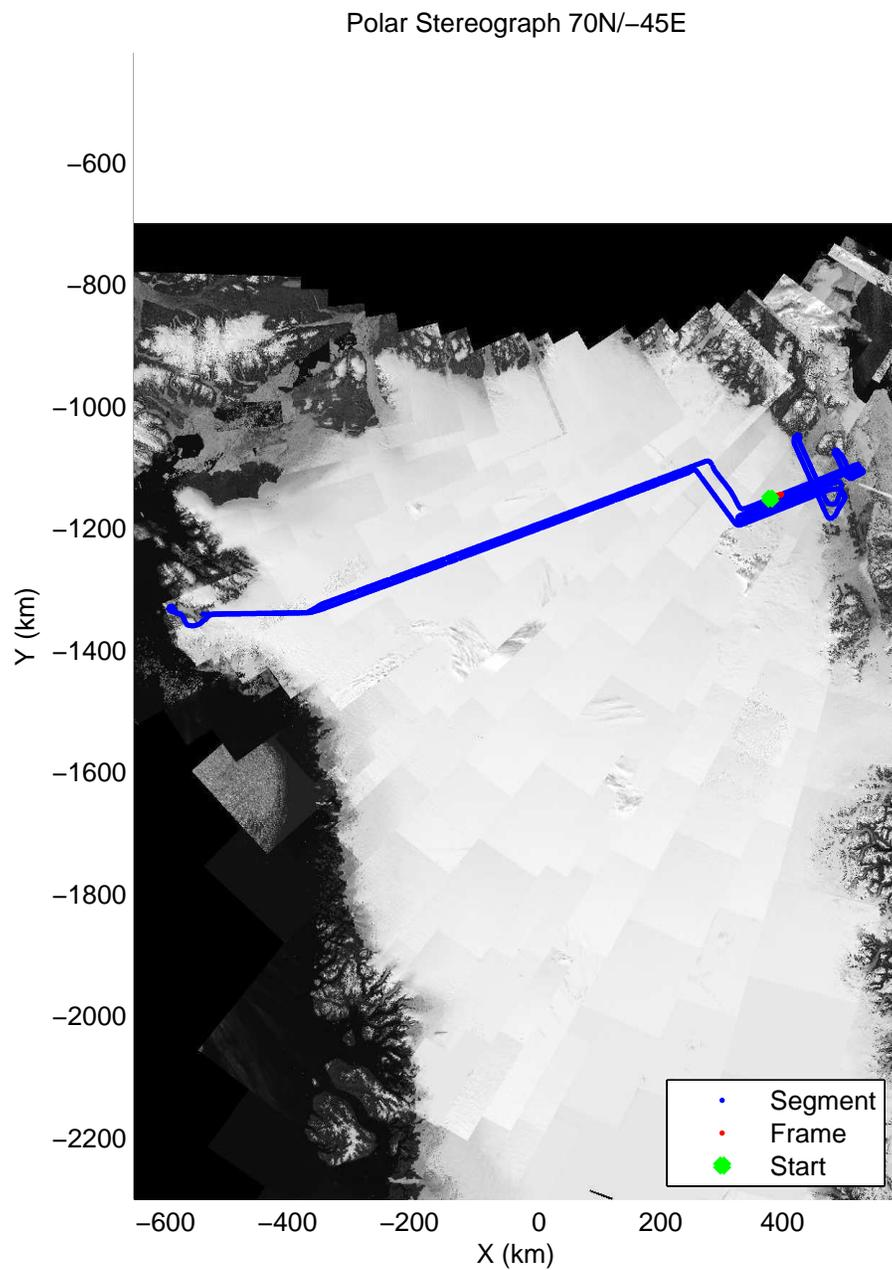
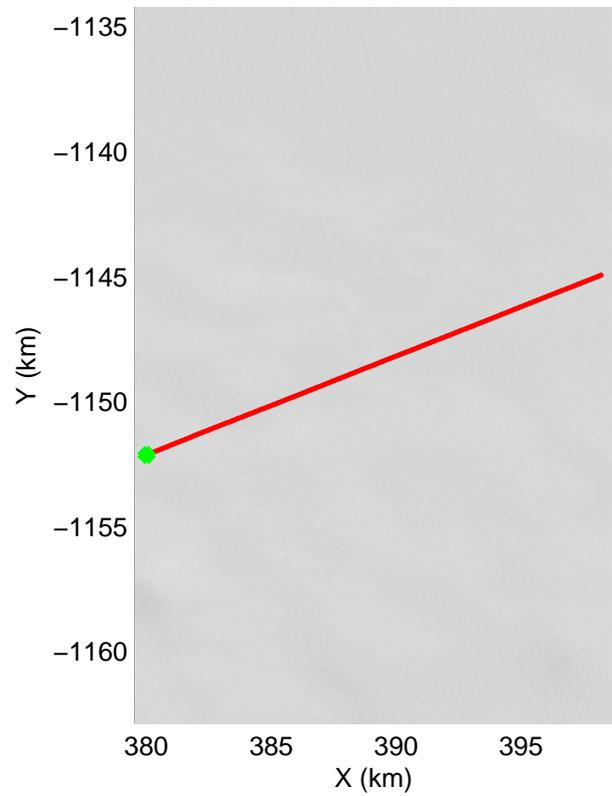
accum 2011_Greenland_P3: "NEIS 04" 20110502_01_056: 13:15:02.3 to 13:17:21.5 GPS






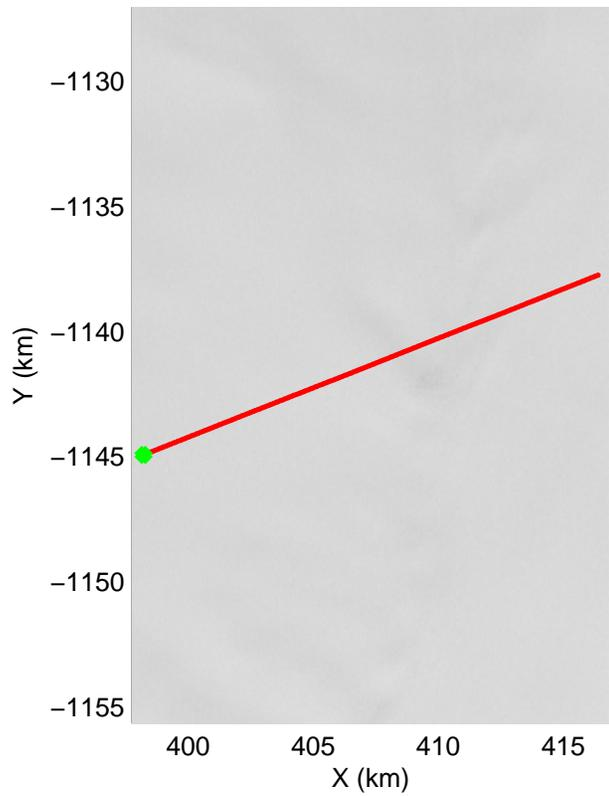
accum 2011_Greenland_P3: "NEIS 04" 20110502_01_057: 13:17:21.8 to 13:19:44.1 GPS



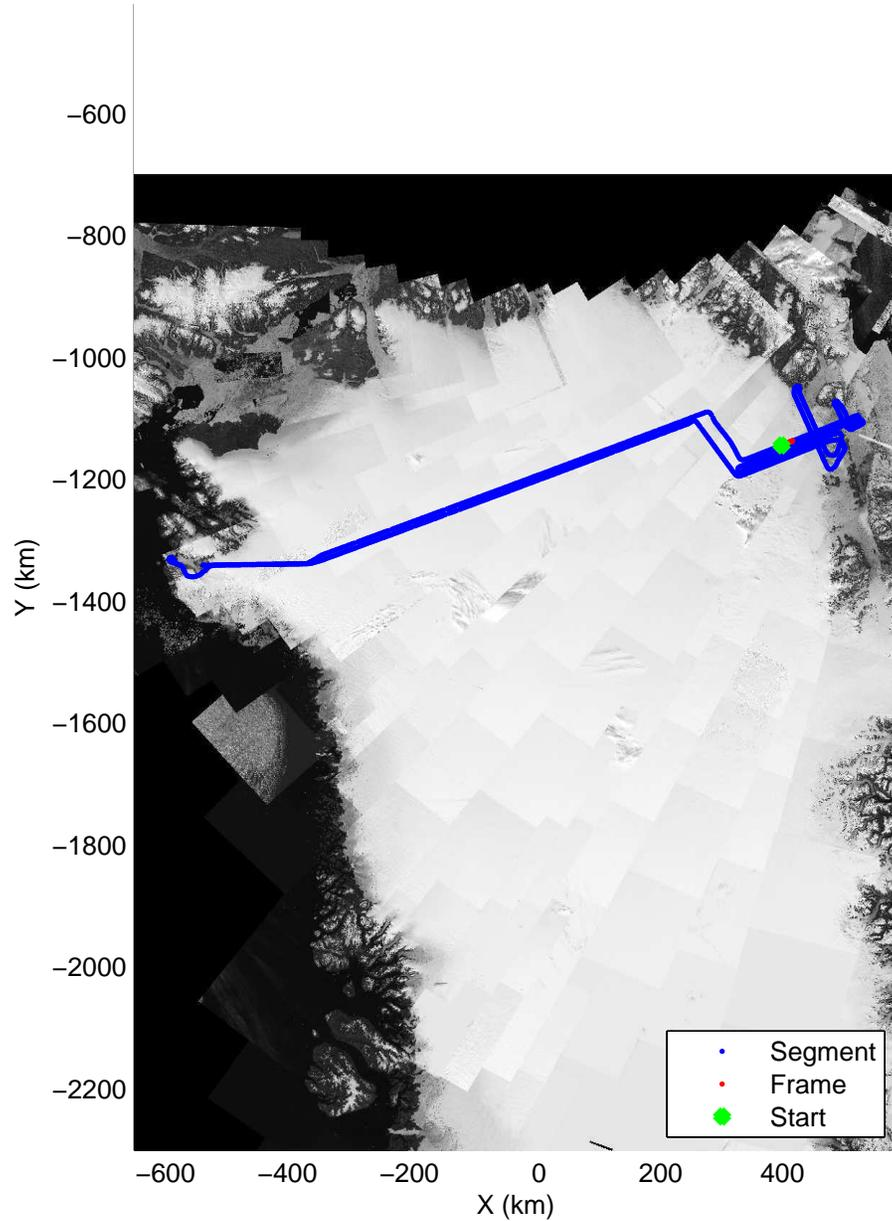


accum 2011_Greenland_P3: "NEIS 04" 20110502_01_058: 13:19:44.4 to 13:22:07.5 GPS




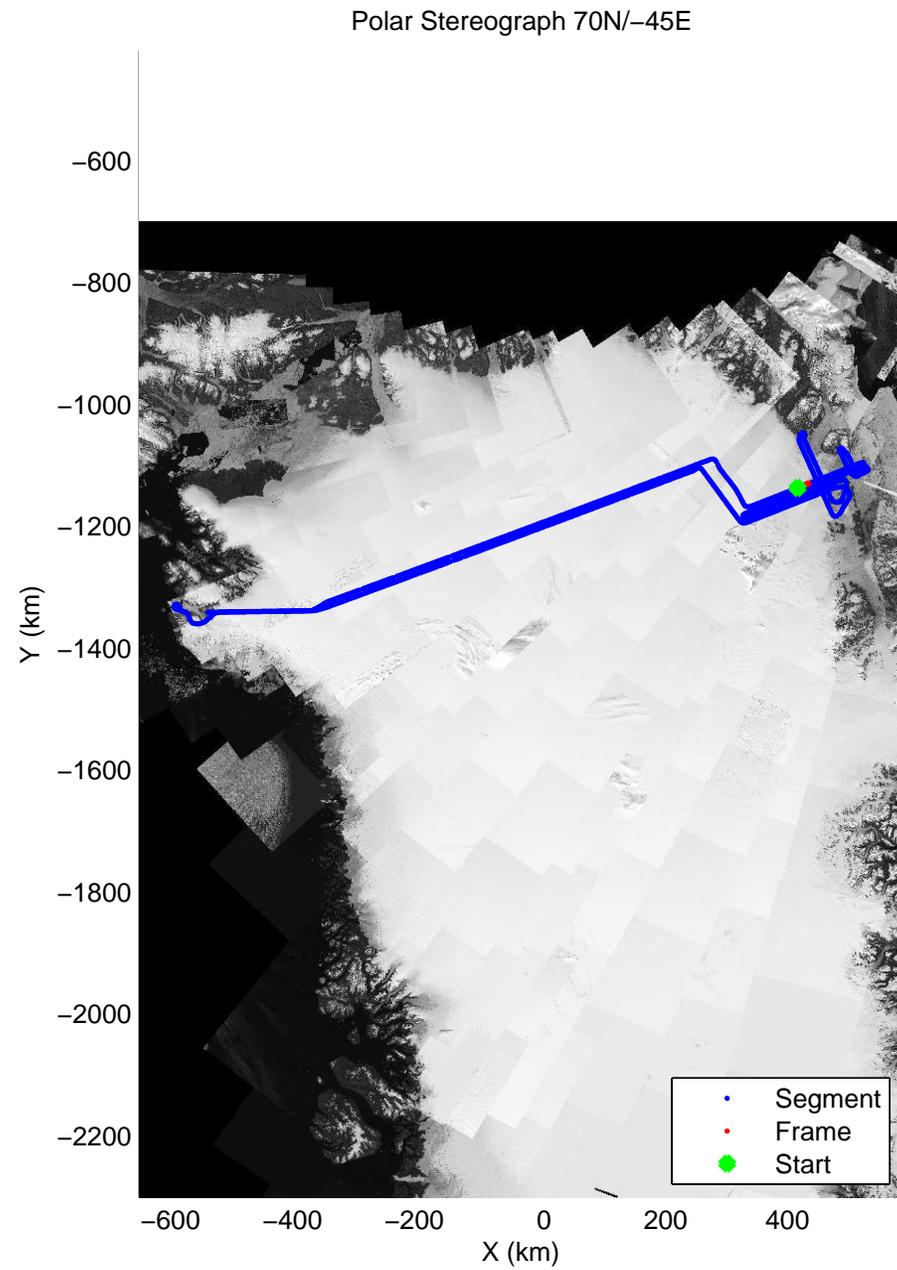
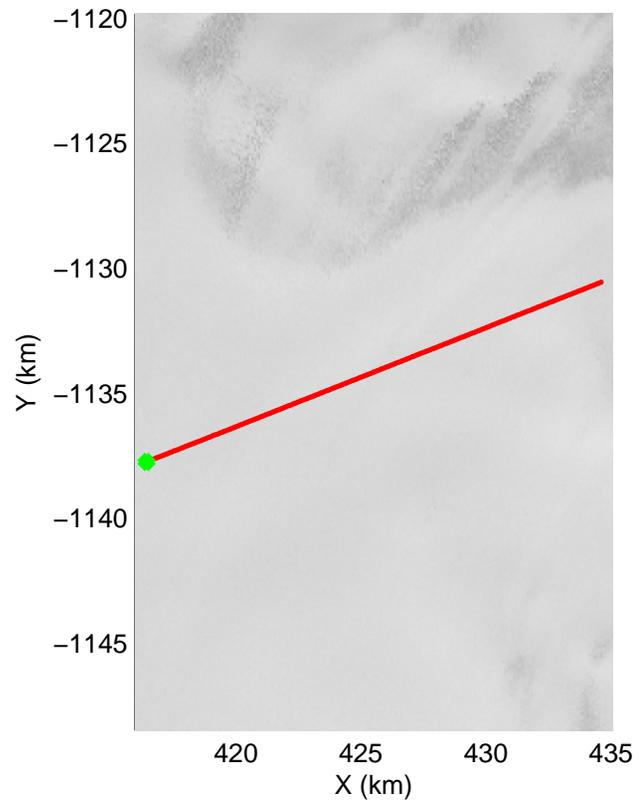



Polar Stereograph 70N/-45E




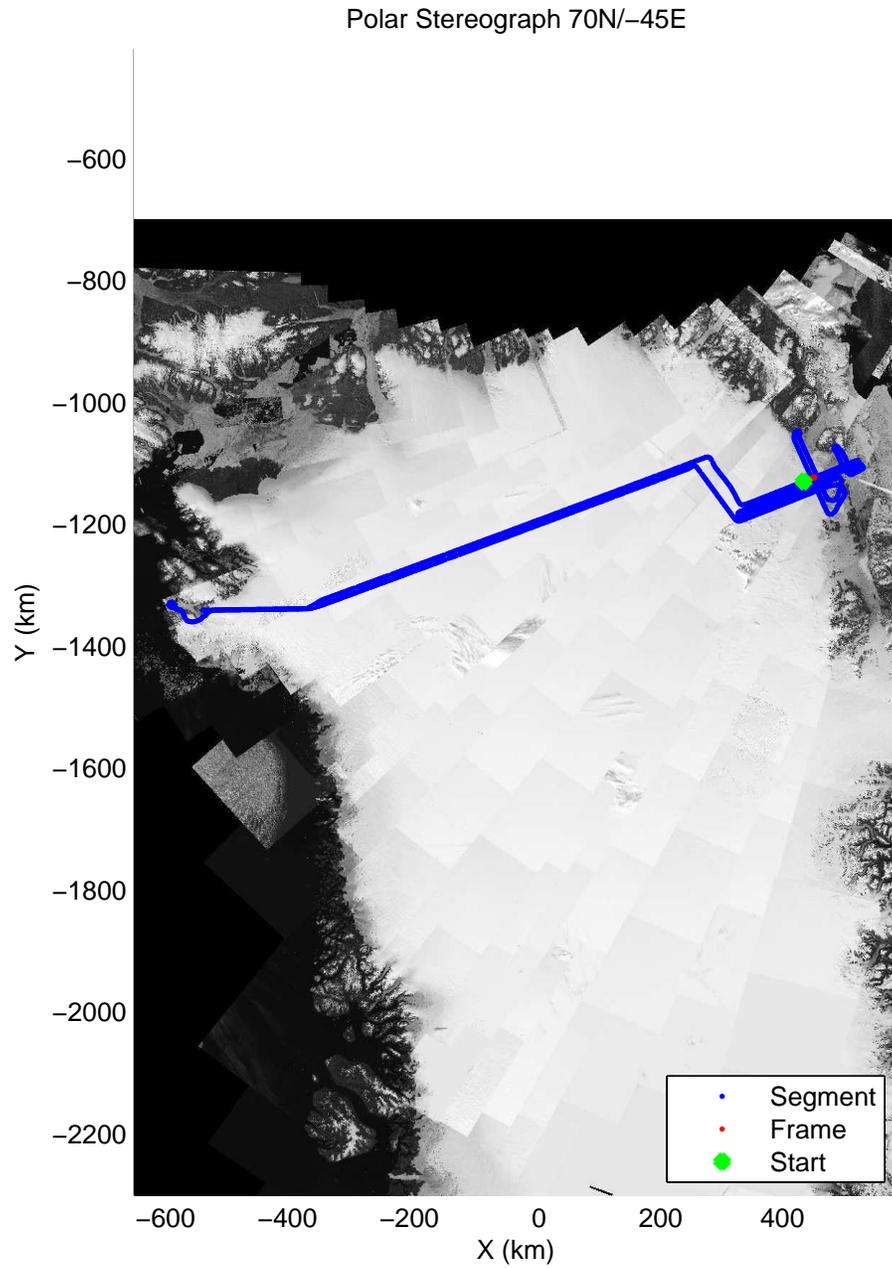

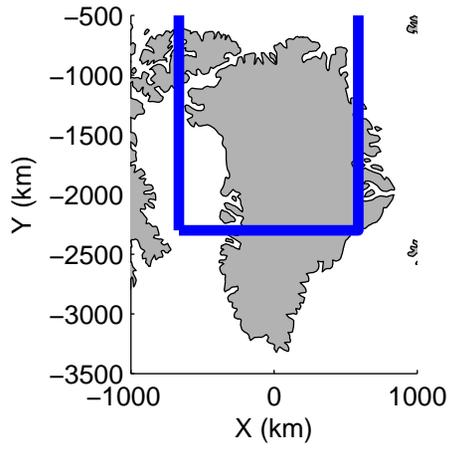
accum 2011_Greenland_P3: "NEIS 04" 20110502_01_059: 13:22:07.6 to 13:24:30.2 GPS






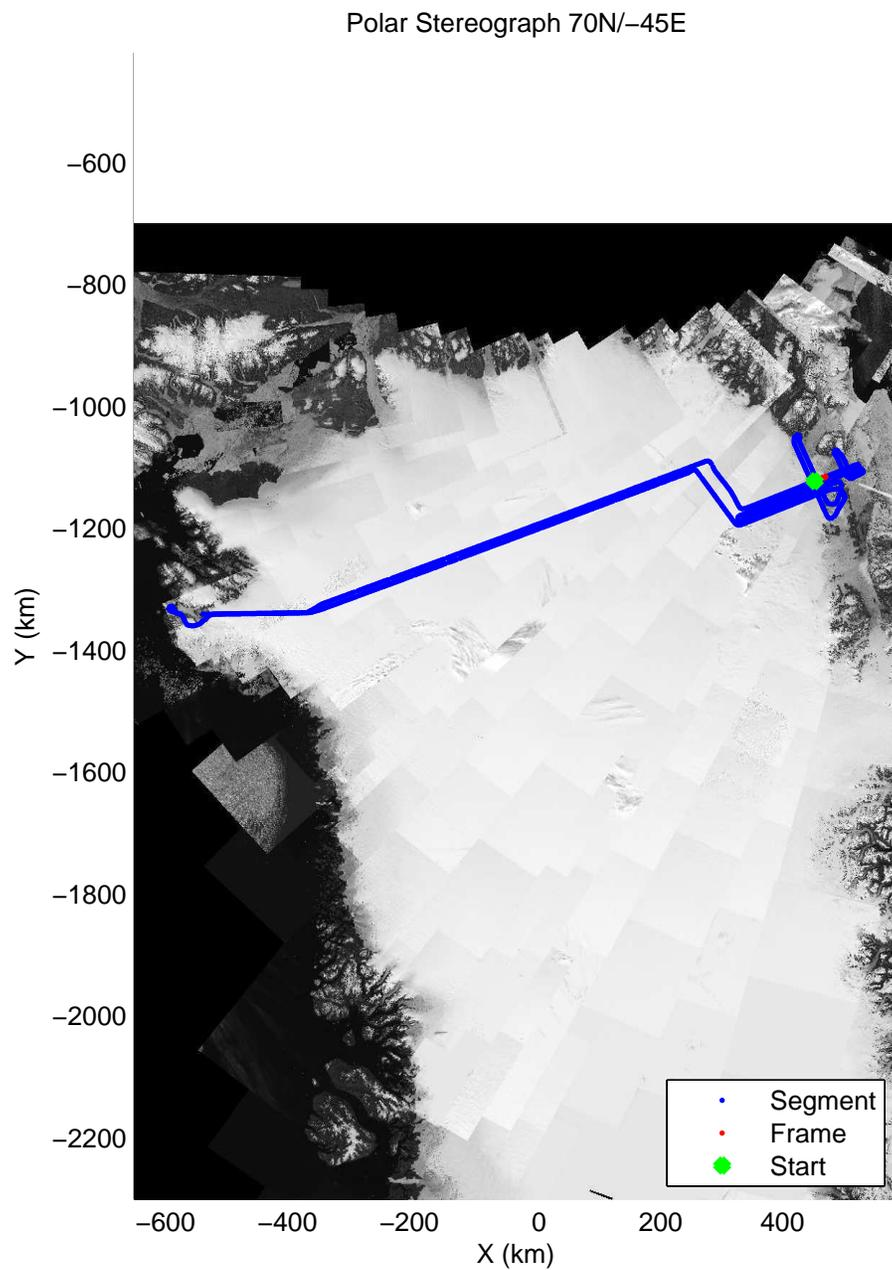

accum 2011_Greenland_P3: "NEIS 04" 20110502_01_060: 13:24:30.5 to 13:26:54.5 GPS






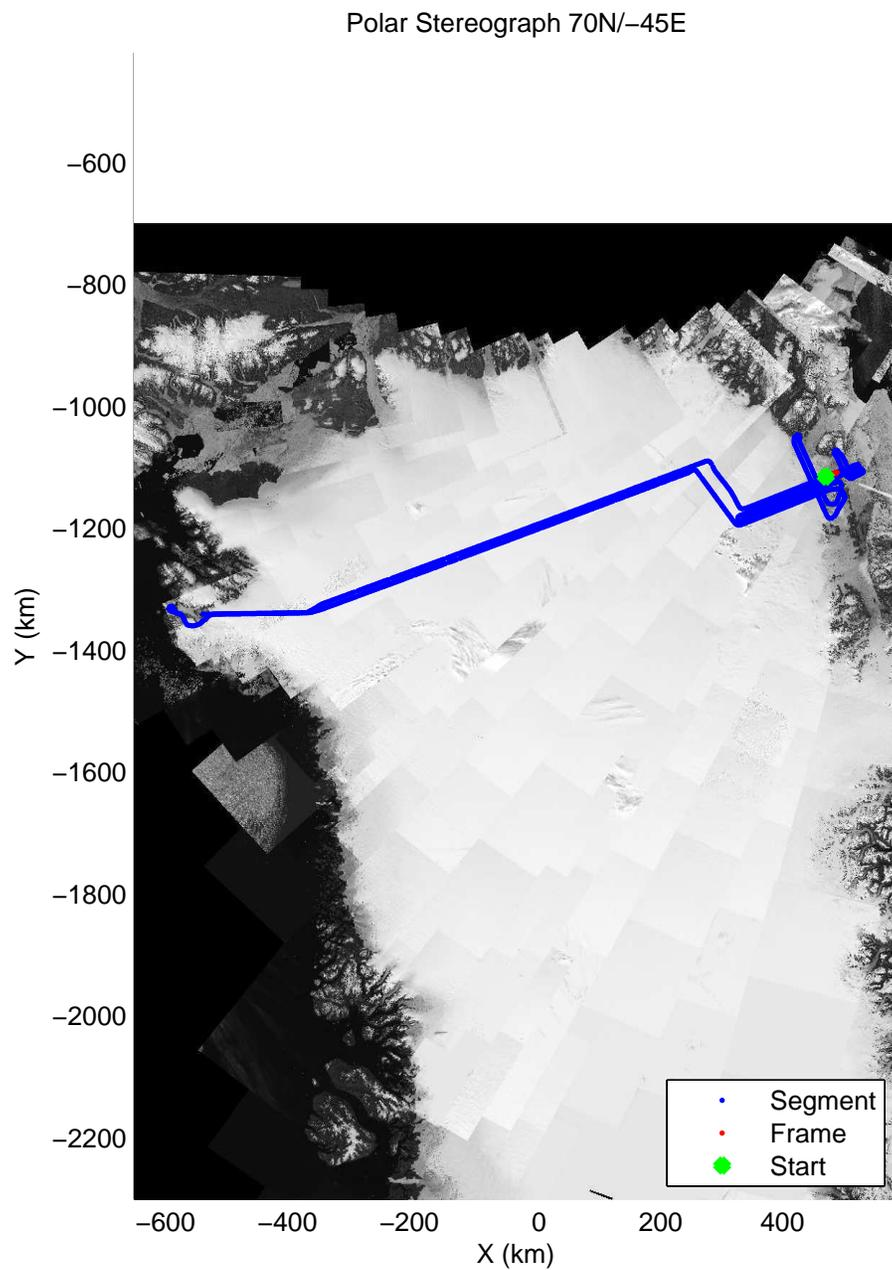

accum 2011_Greenland_P3: "NEIS 04" 20110502_01_061: 13:26:54.7 to 13:29:16.0 GPS






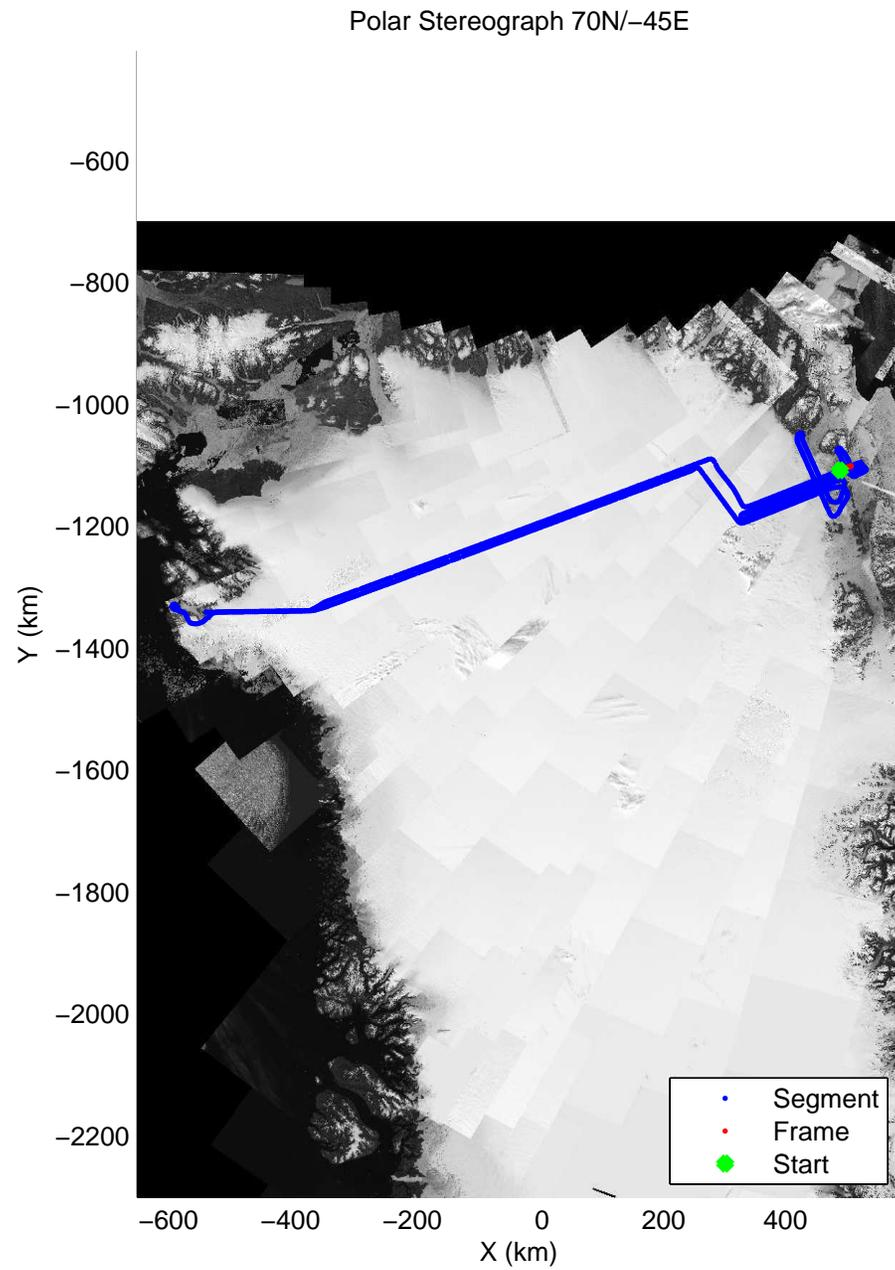
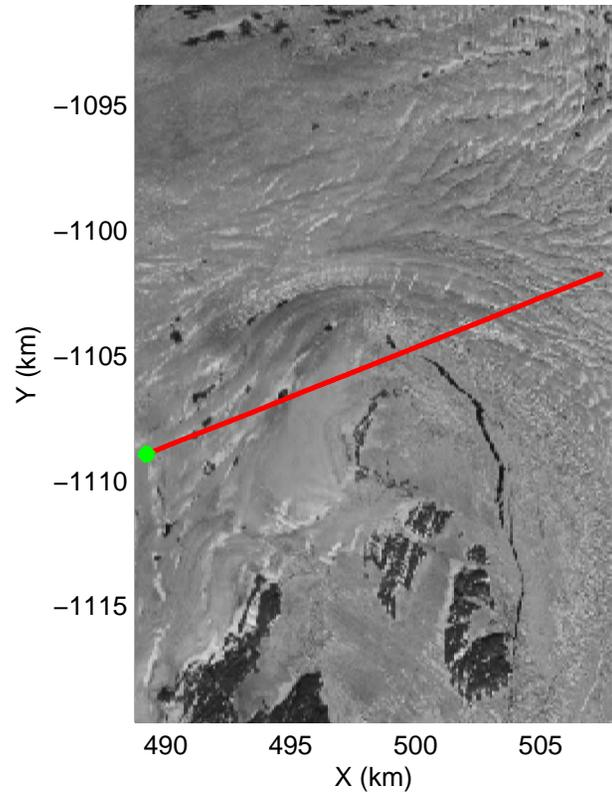

accum 2011_Greenland_P3: "NEIS 04" 20110502_01_062: 13:29:16.2 to 13:31:35.8 GPS






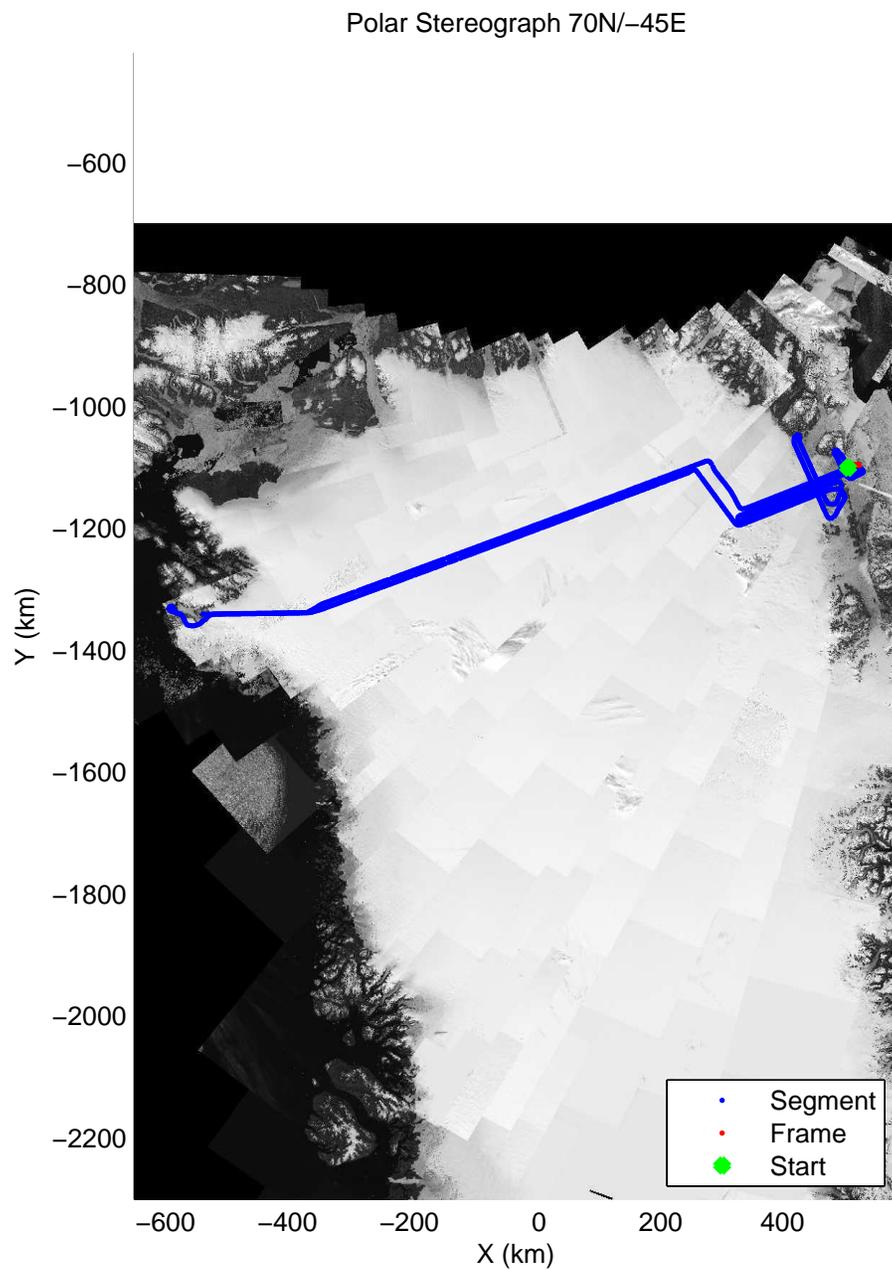

accum 2011_Greenland_P3: "NEIS 04" 20110502_01_063: 13:31:35.9 to 13:34:00.5 GPS






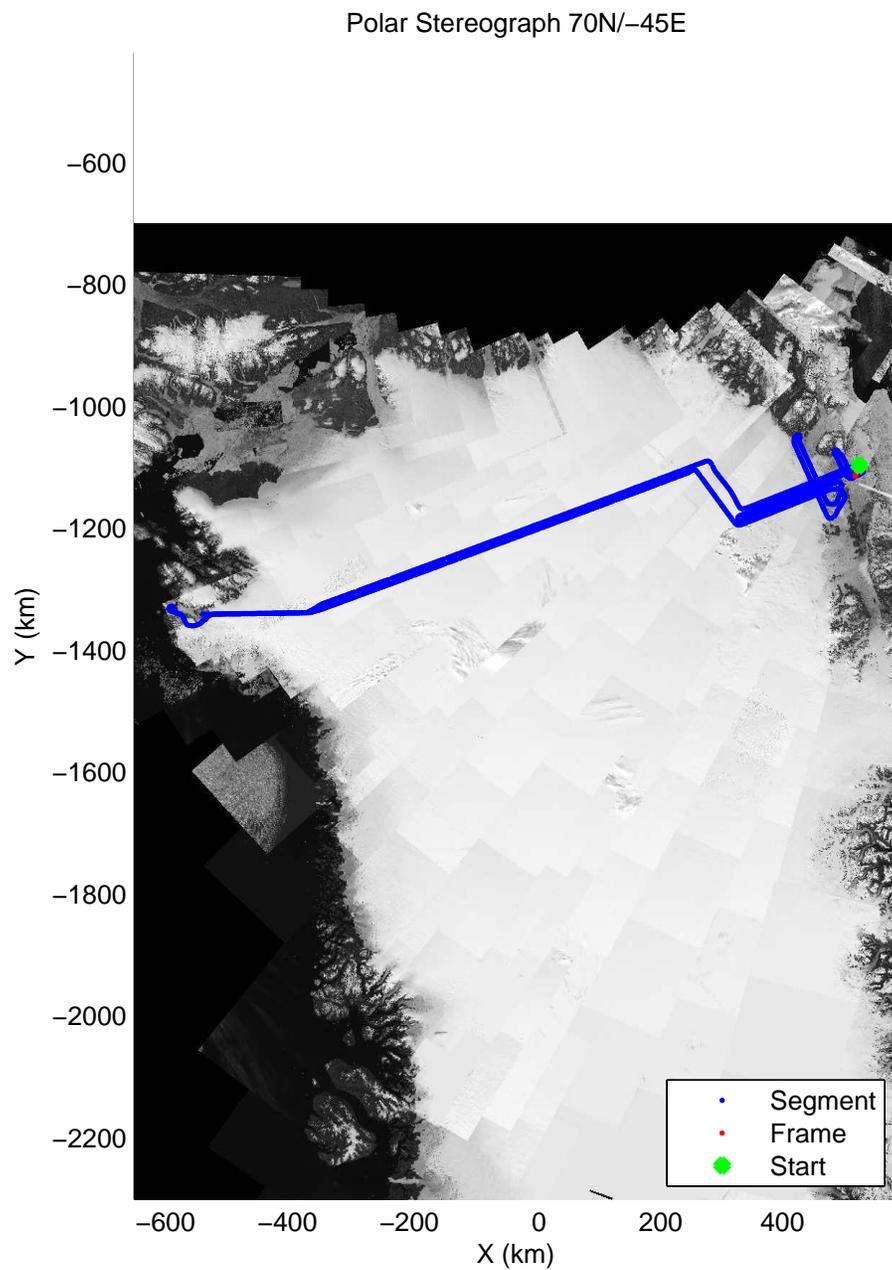

accum 2011_Greenland_P3: "NEIS 04" 20110502_01_064: 13:34:00.6 to 13:36:28.1 GPS






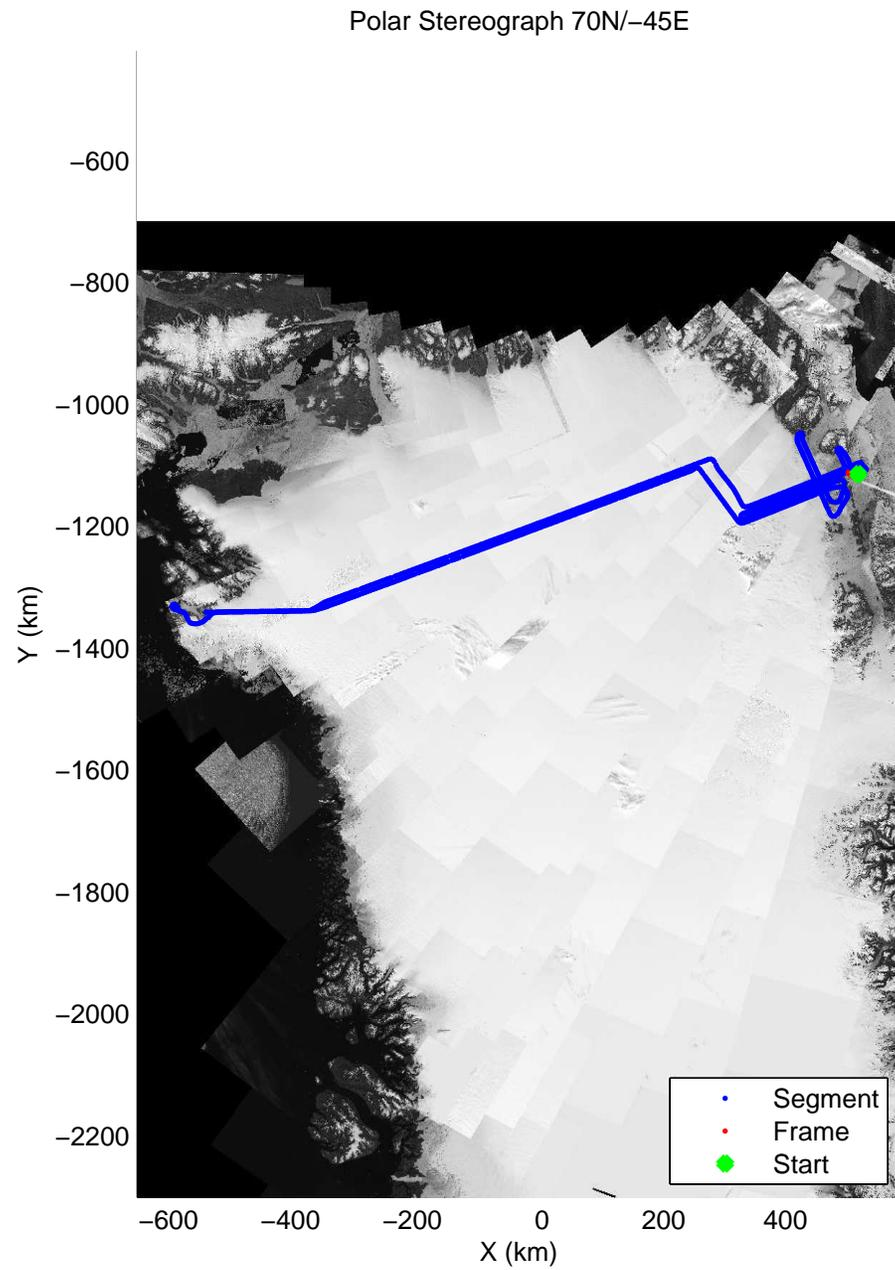


accum 2011_Greenland_P3: "NEIS 04" 20110502_01_065: 13:36:28.2 to 13:39:26.3 GPS






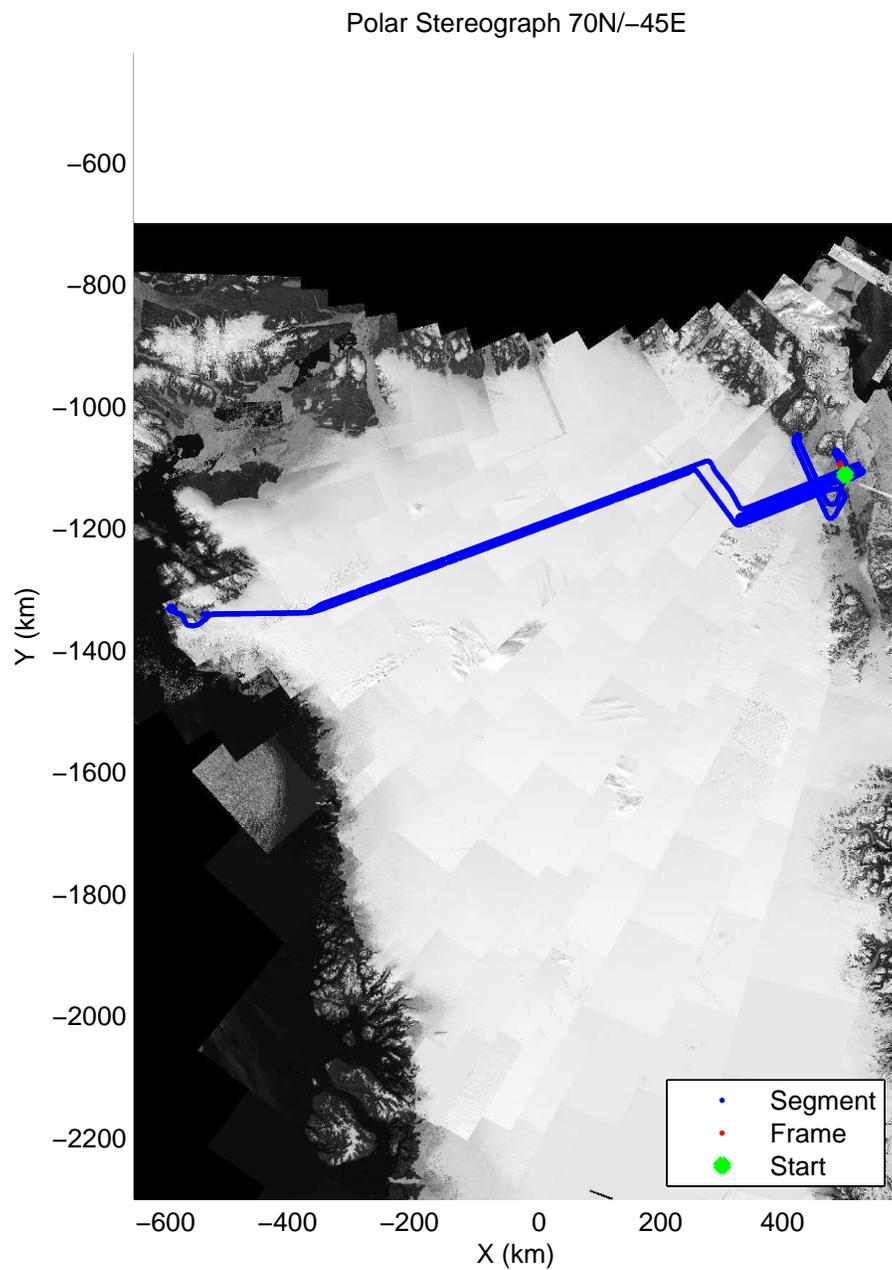
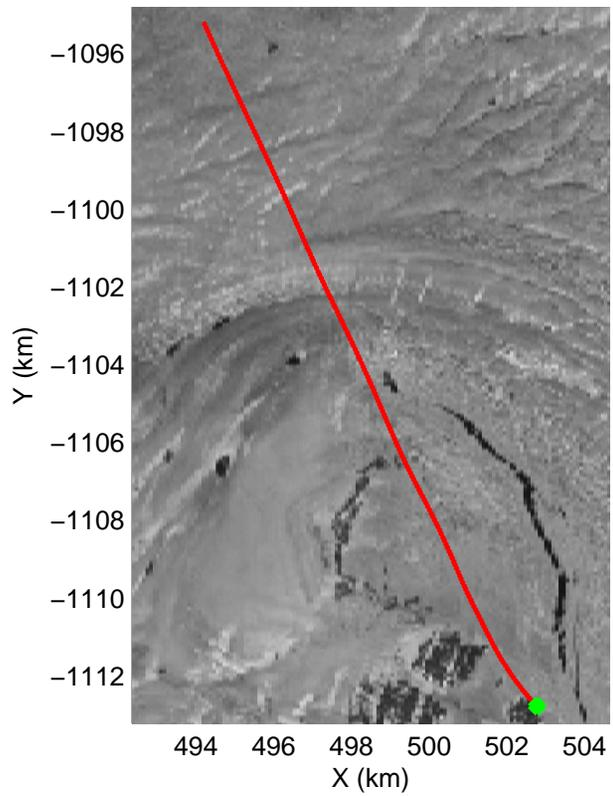
accum 2011_Greenland_P3: "NEIS 04" 20110502_01_066: 13:39:26.5 to 13:42:42.9 GPS






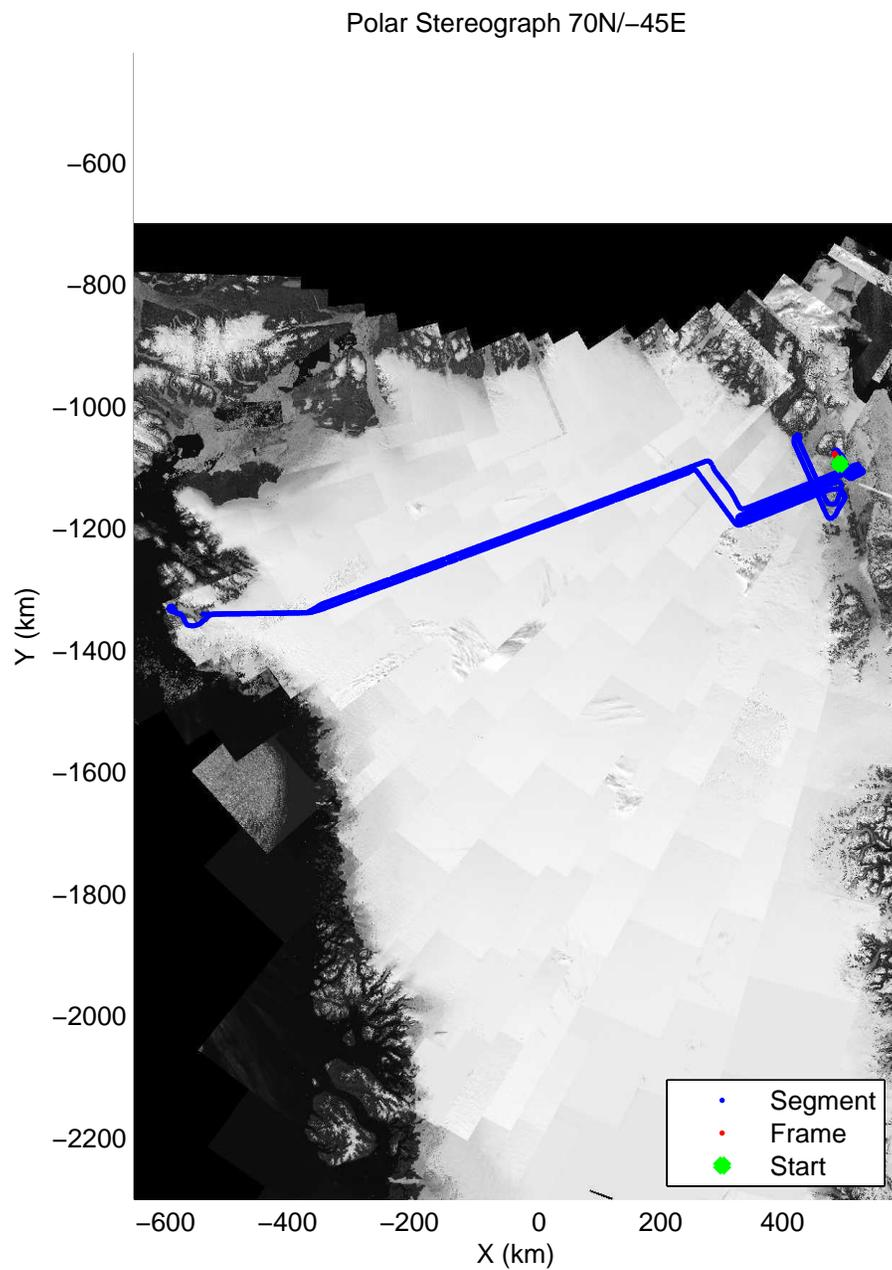

accum 2011_Greenland_P3: "NEIS 04" 20110502_01_067: 13:42:43.1 to 13:45:48.9 GPS






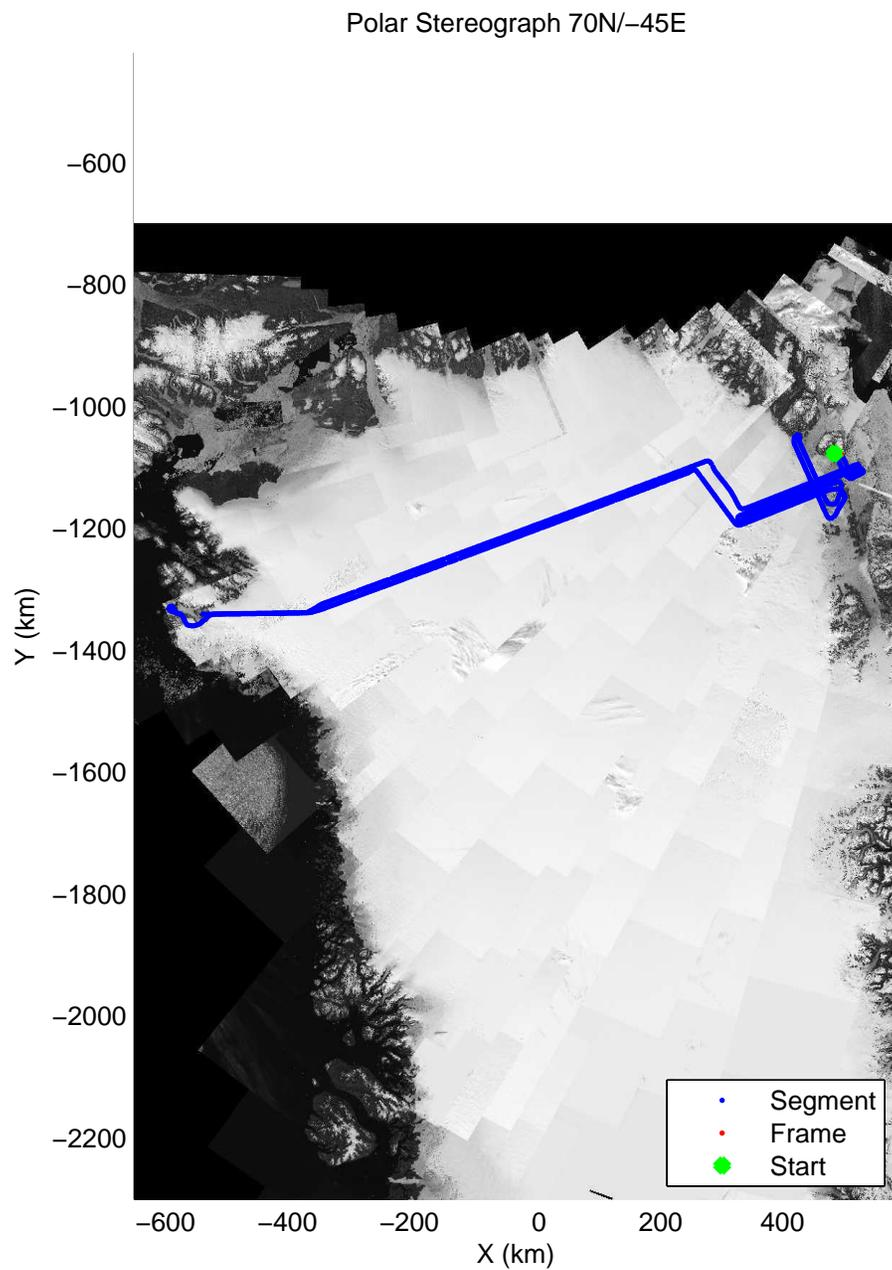

accum 2011_Greenland_P3: "NEIS 04" 20110502_01_068: 13:45:49.0 to 13:48:40.2 GPS






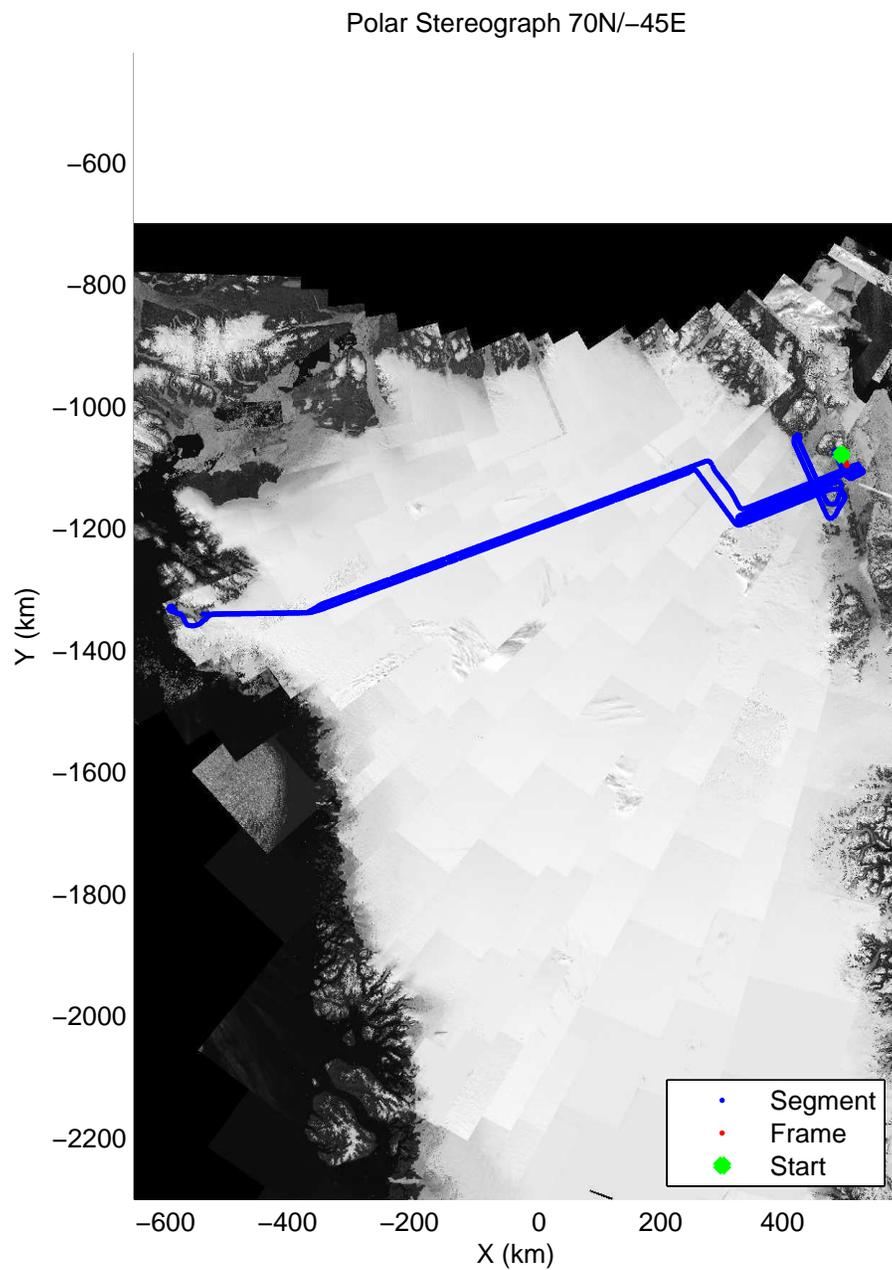

accum 2011_Greenland_P3: "NEIS 04" 20110502_01_069: 13:48:40.4 to 13:51:17.2 GPS






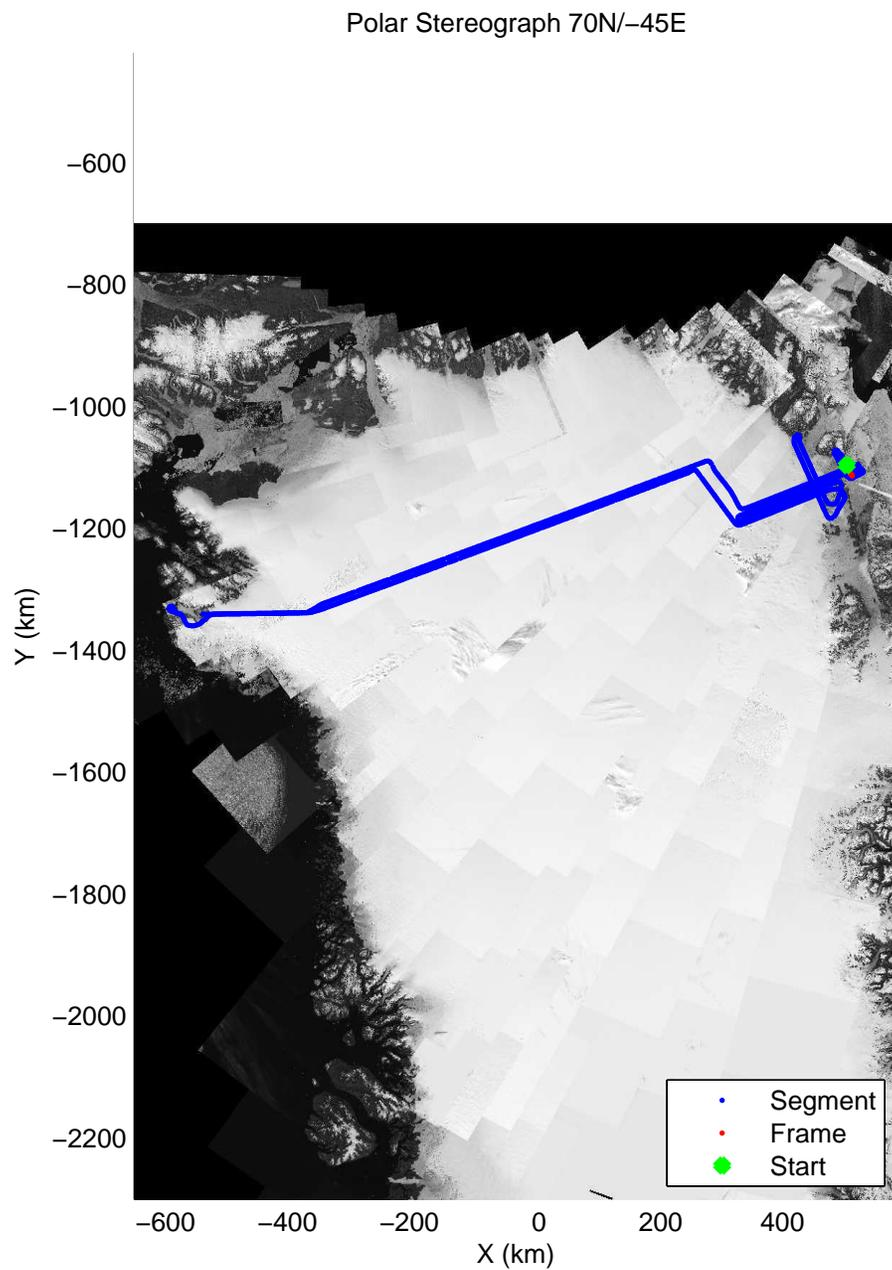


accum 2011_Greenland_P3: "NEIS 04" 20110502_01_070: 13:51:17.4 to 13:54:24.1 GPS






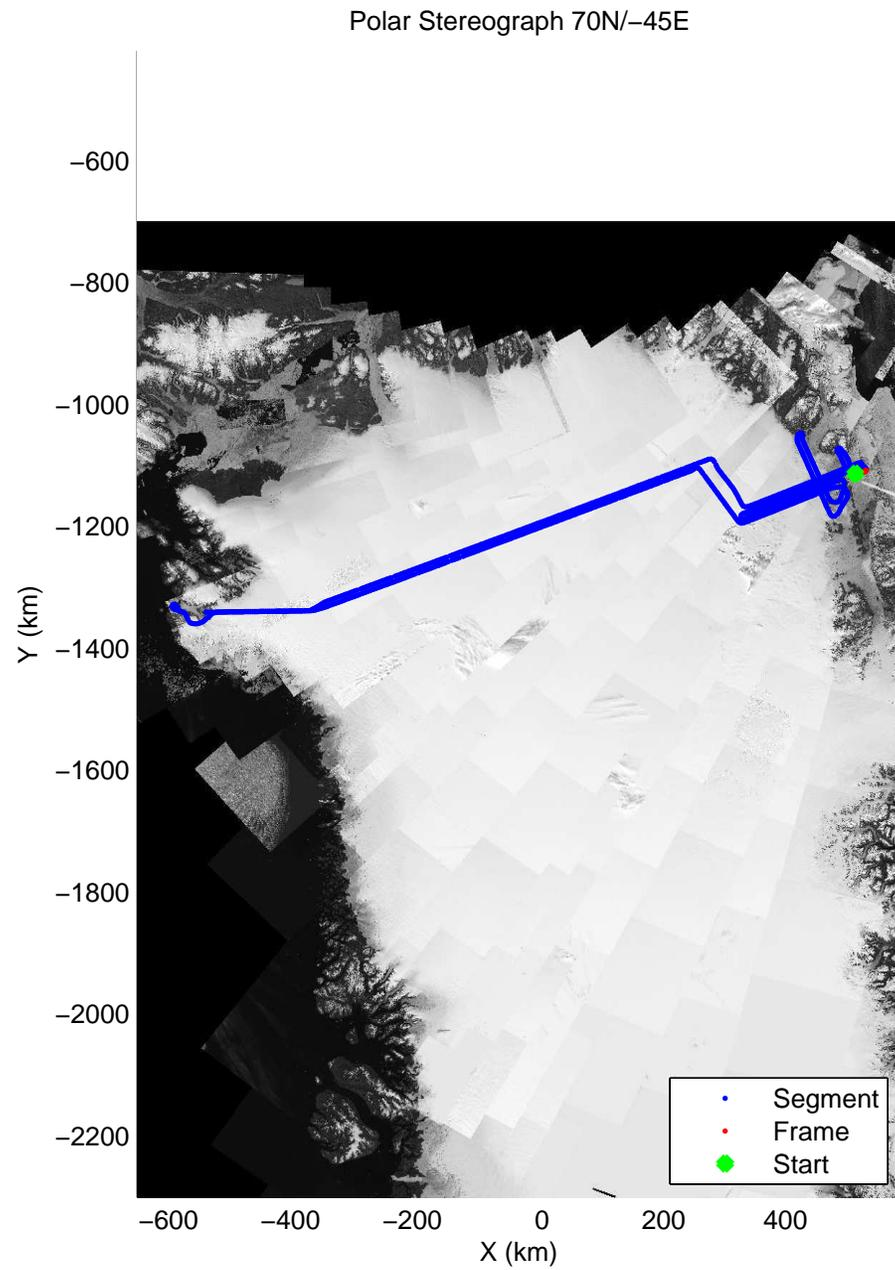
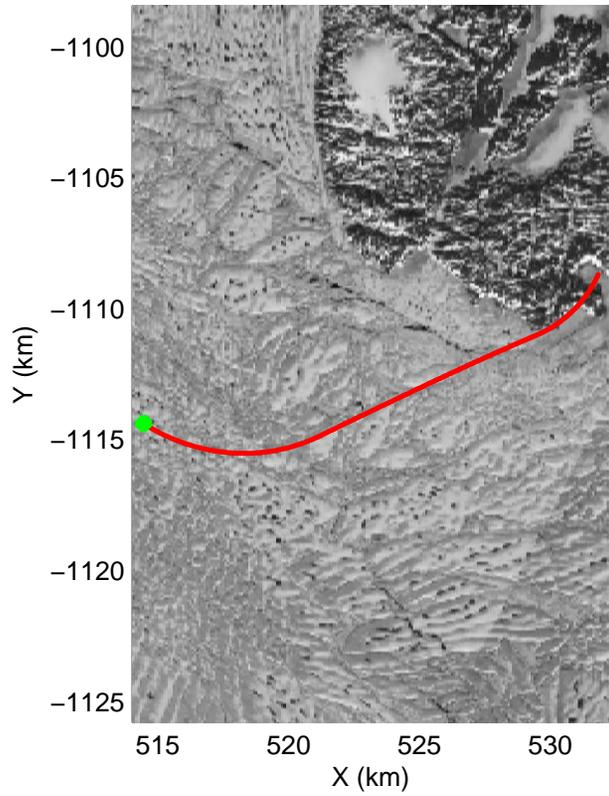
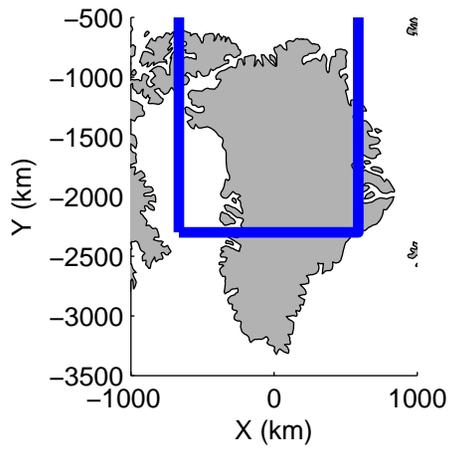
accum 2011_Greenland_P3: "NEIS 04" 20110502_01_071: 13:54:24.3 to 13:57:12.2 GPS






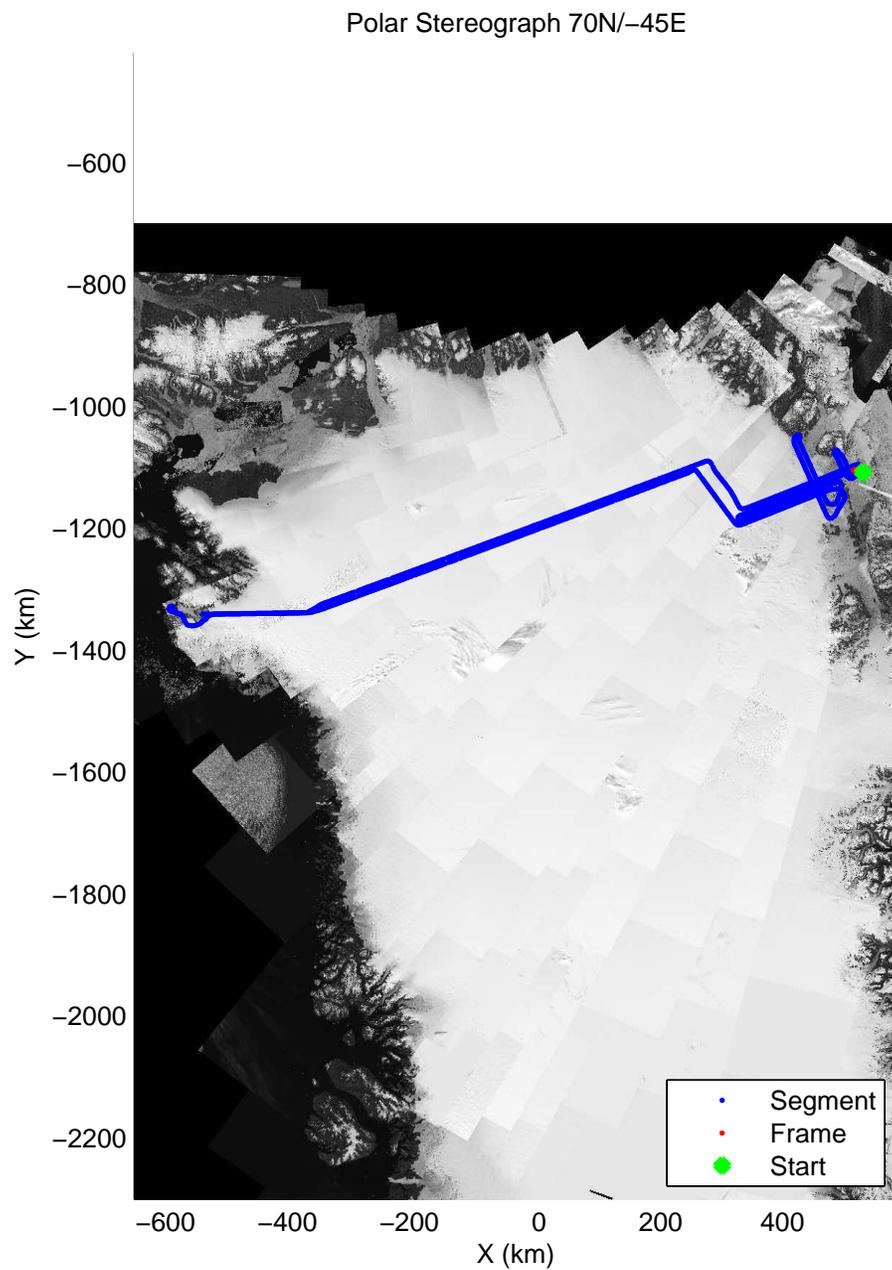

accum 2011_Greenland_P3: "NEIS 04" 20110502_01_072: 13:57:12.4 to 13:59:41.5 GPS






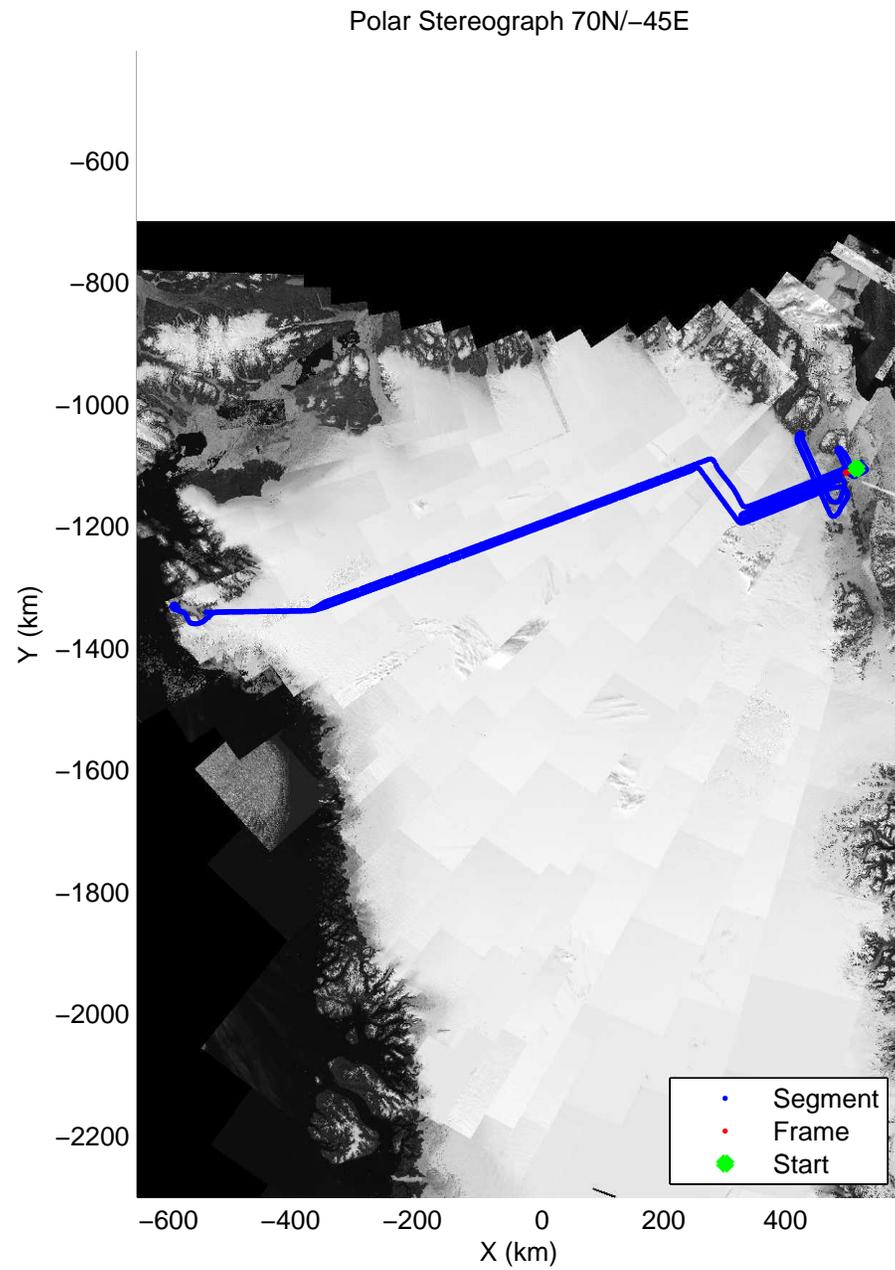


accum 2011_Greenland_P3: "NEIS 04" 20110502_01_073: 13:59:41.8 to 14:02:23.4 GPS






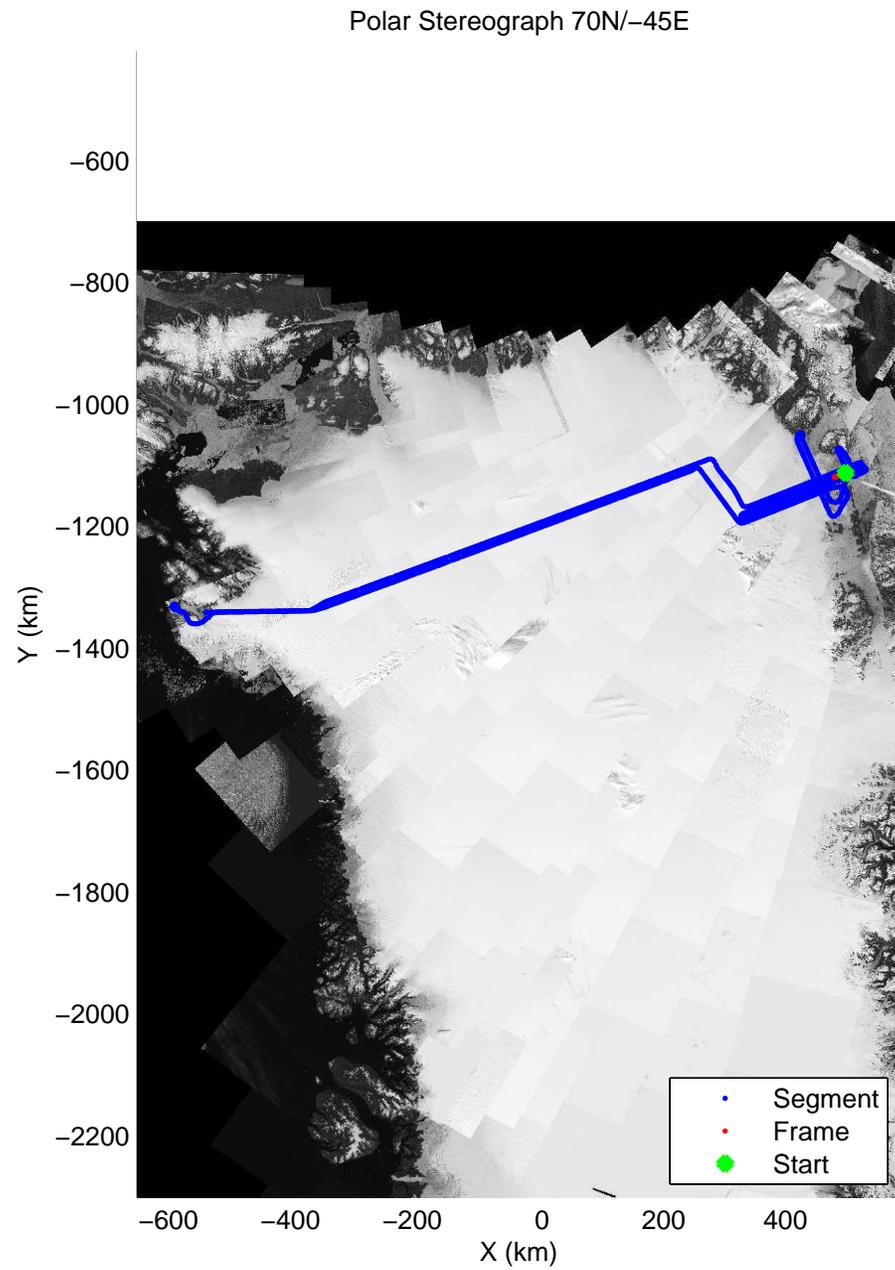


accum 2011_Greenland_P3: "NEIS 04" 20110502_01_074: 14:02:23.7 to 14:05:36.0 GPS






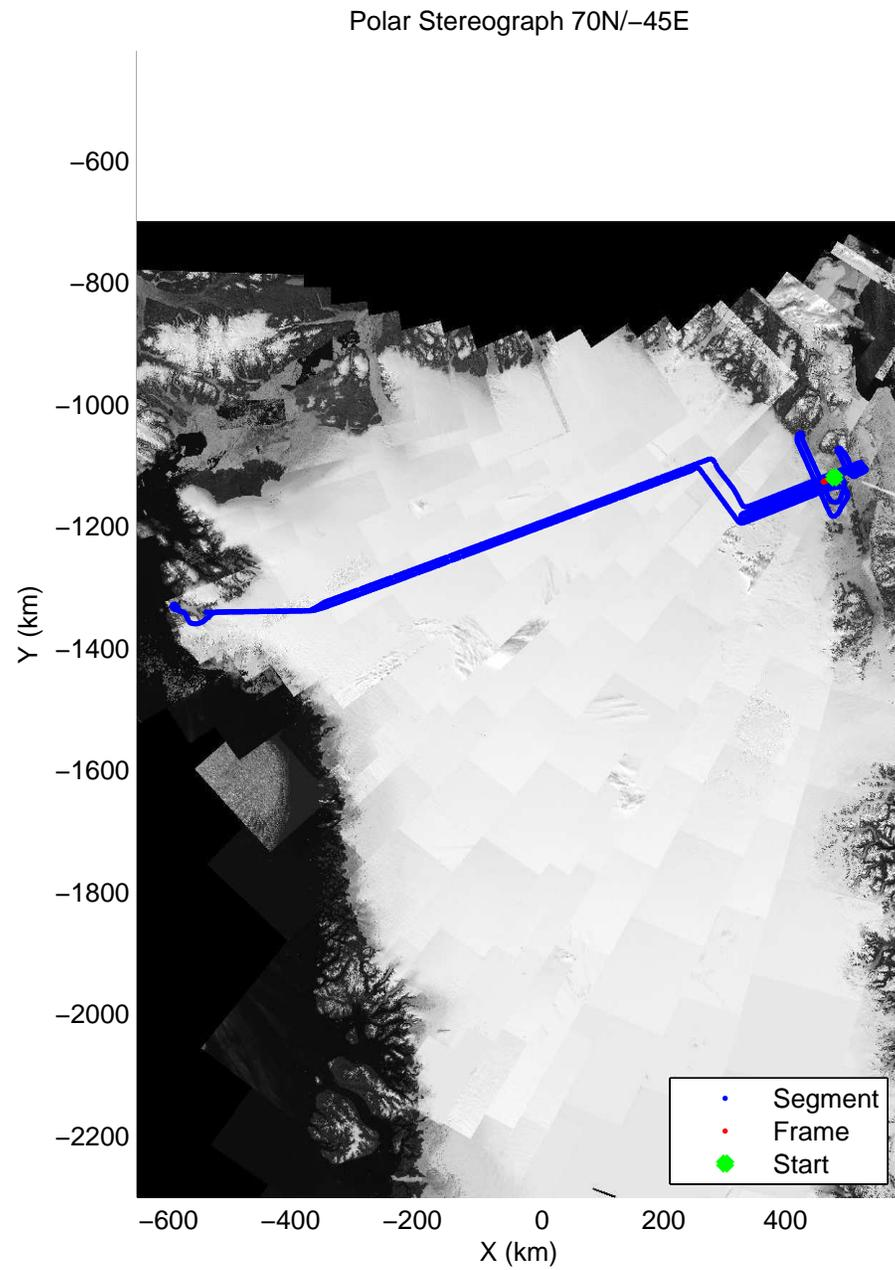


accum 2011_Greenland_P3: "NEIS 04" 20110502_01_075: 14:05:36.3 to 14:08:21.4 GPS






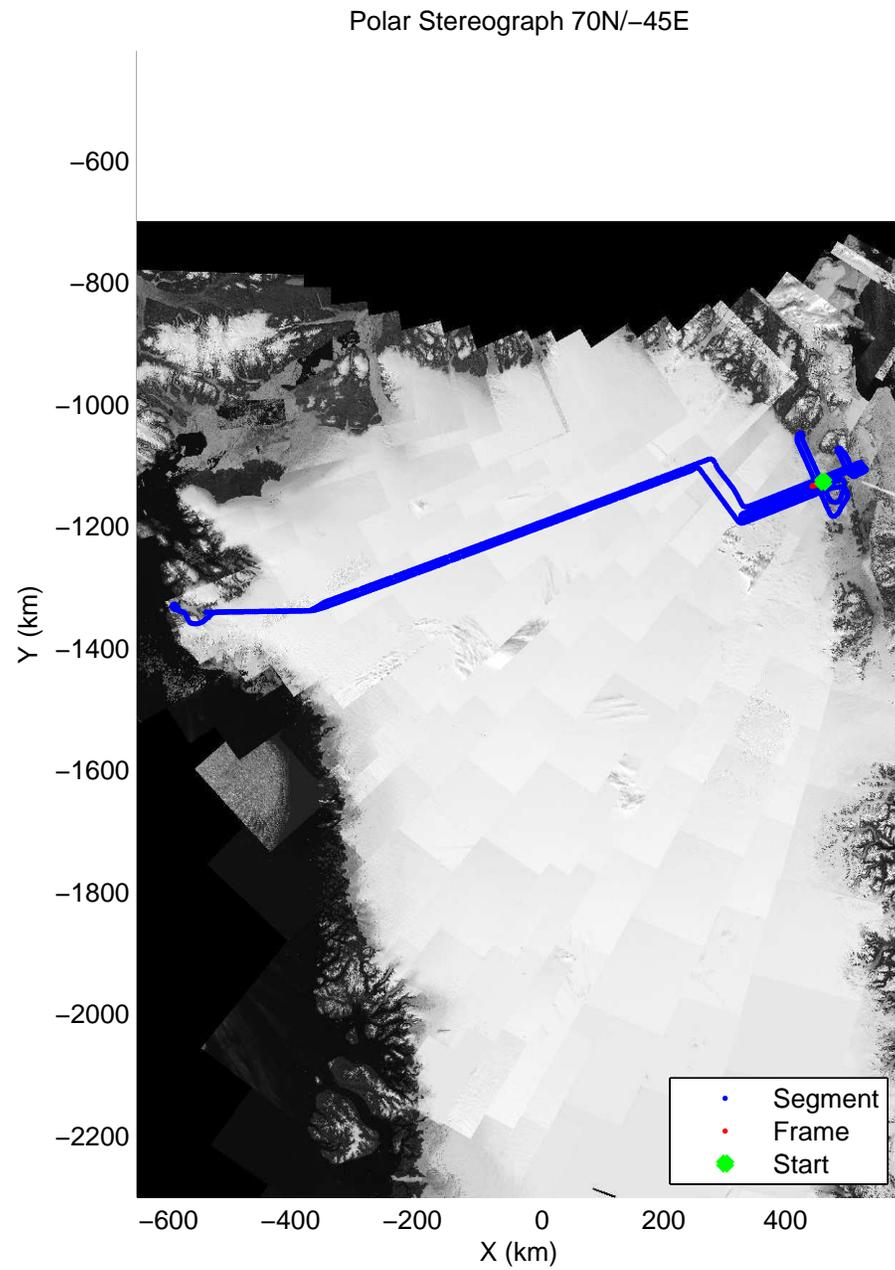
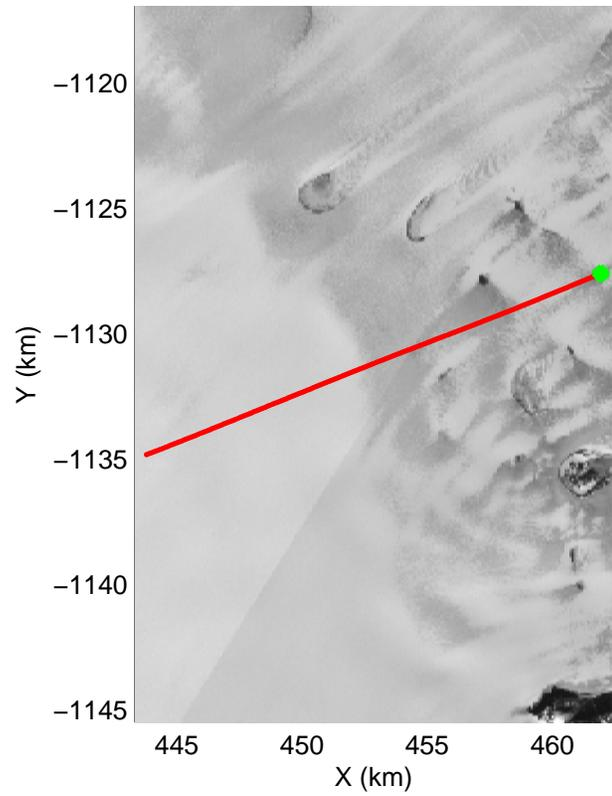

accum 2011_Greenland_P3: "NEIS 04" 20110502_01_076: 14:08:21.5 to 14:10:58.9 GPS






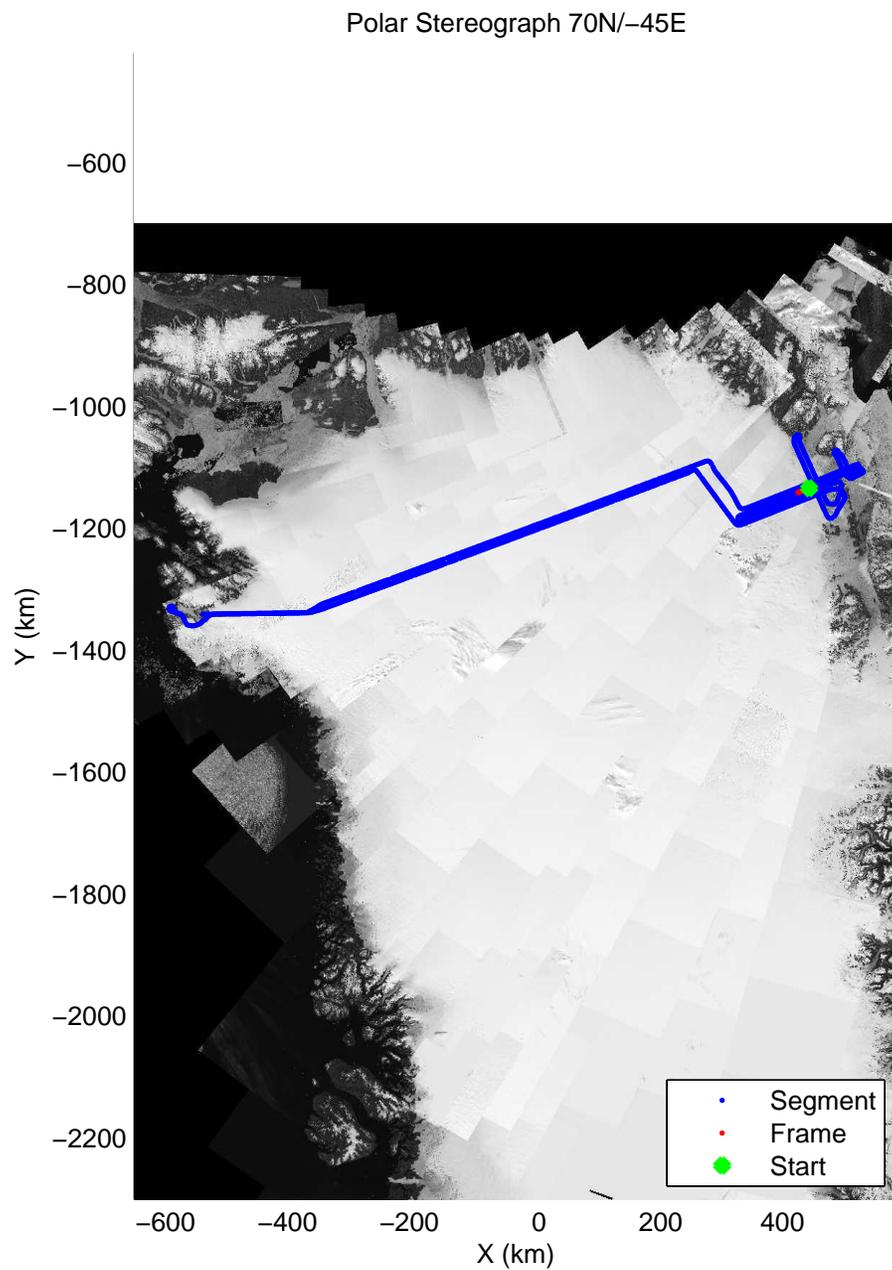
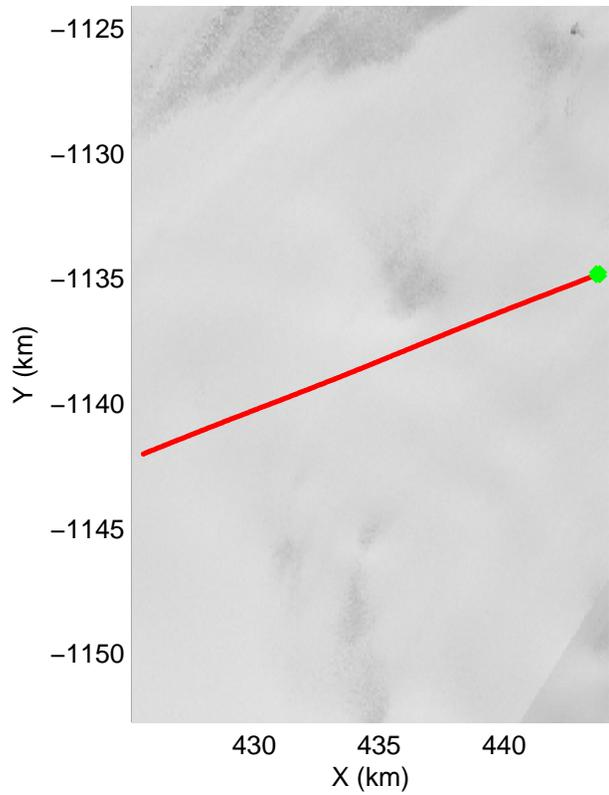
accum 2011_Greenland_P3: "NEIS 04" 20110502_01_077: 14:10:59.1 to 14:13:36.3 GPS






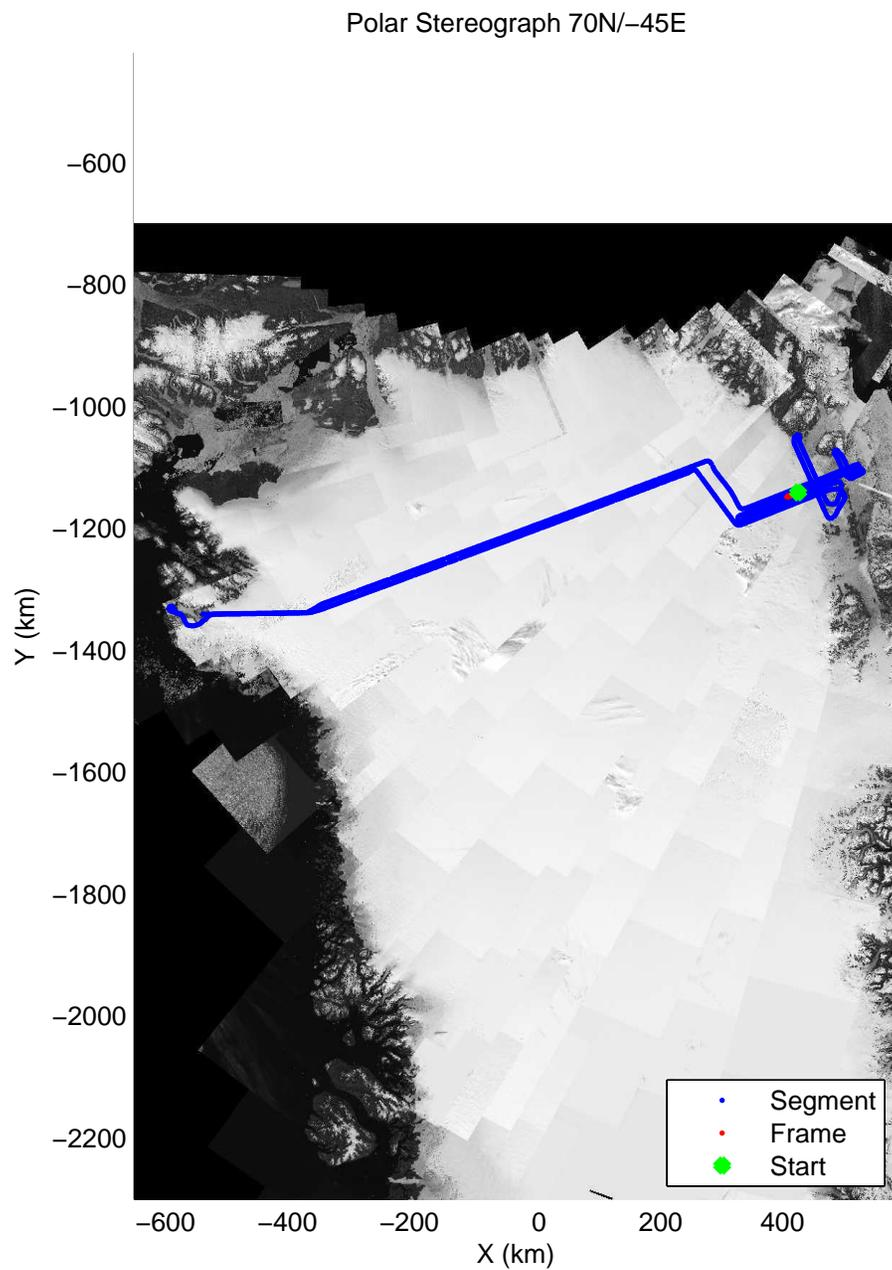
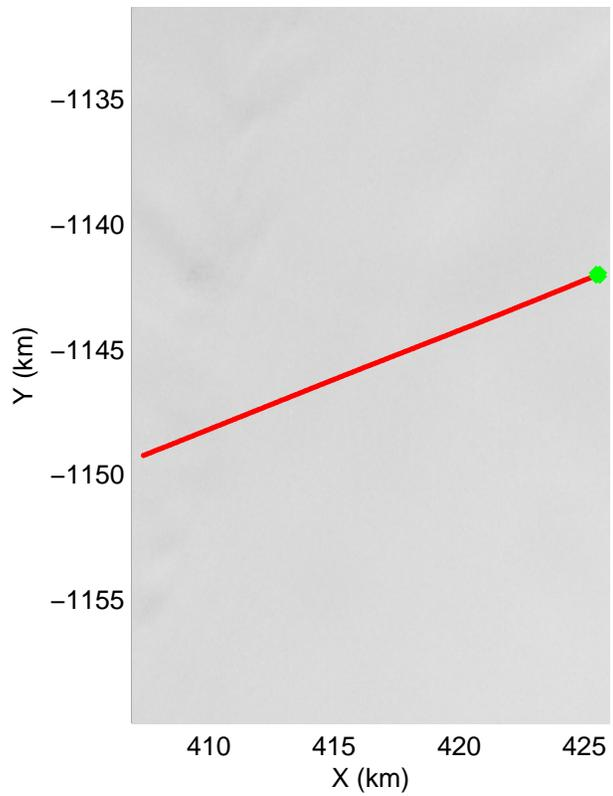
accum 2011_Greenland_P3: "NEIS 04" 20110502_01_078: 14:13:36.5 to 14:16:11.0 GPS






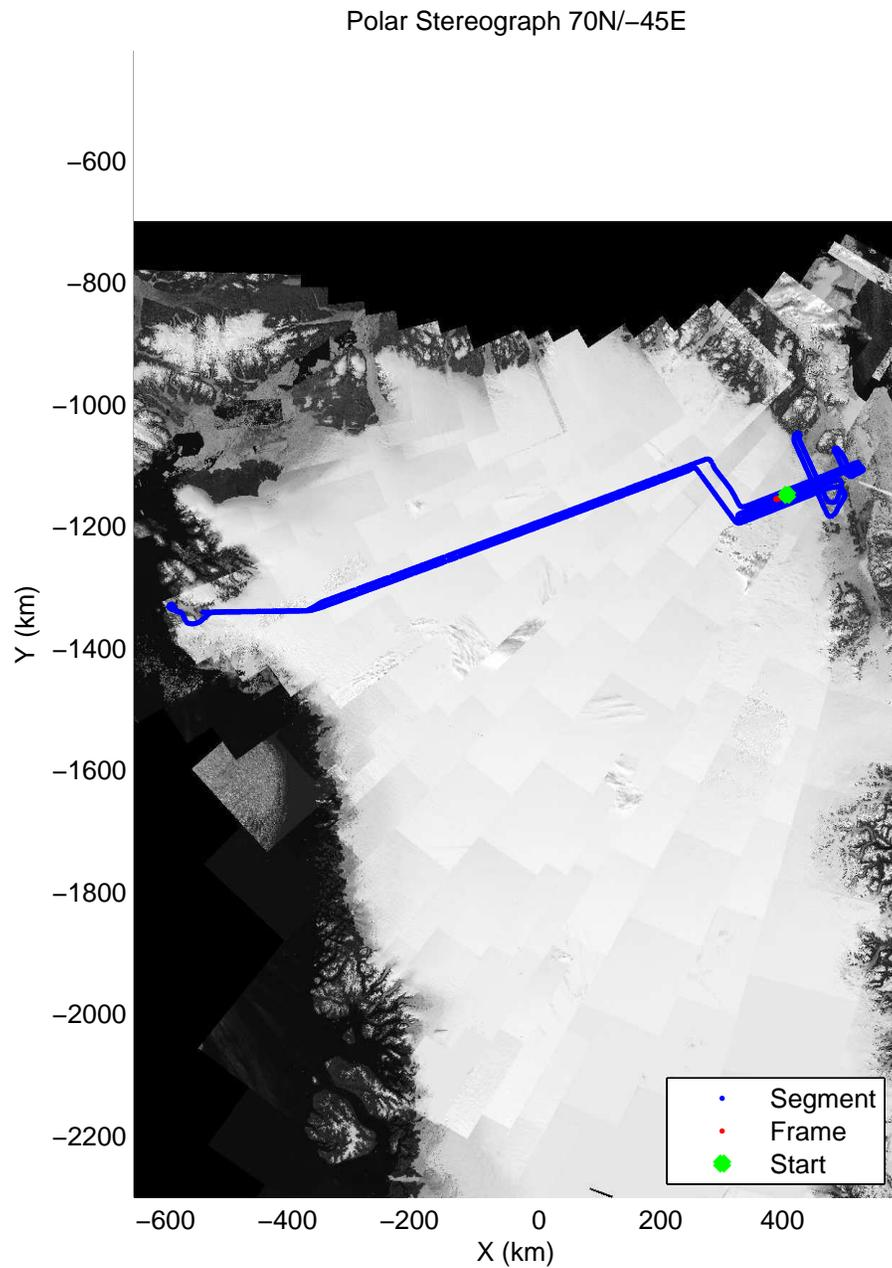
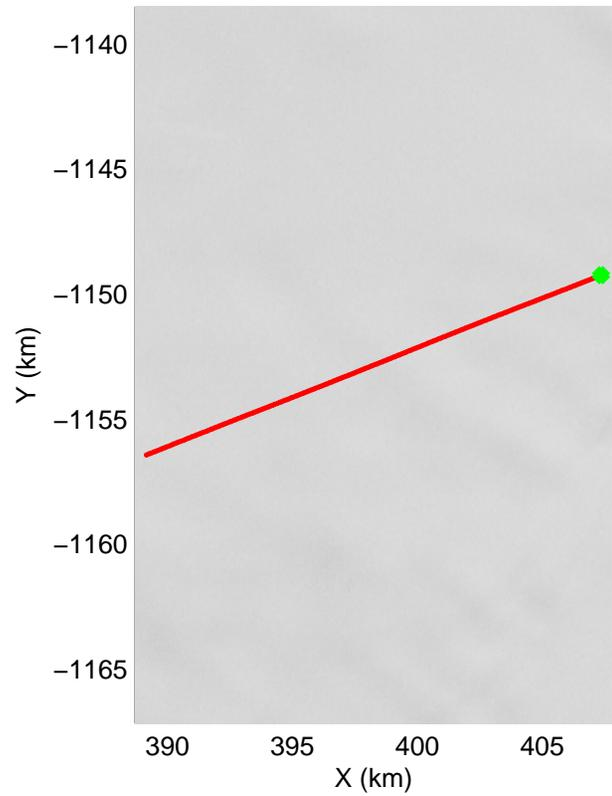
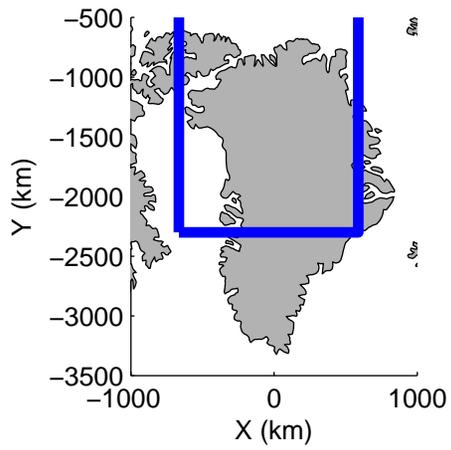
accum 2011_Greenland_P3: "NEIS 04" 20110502_01_079: 14:16:11.3 to 14:18:39.6 GPS






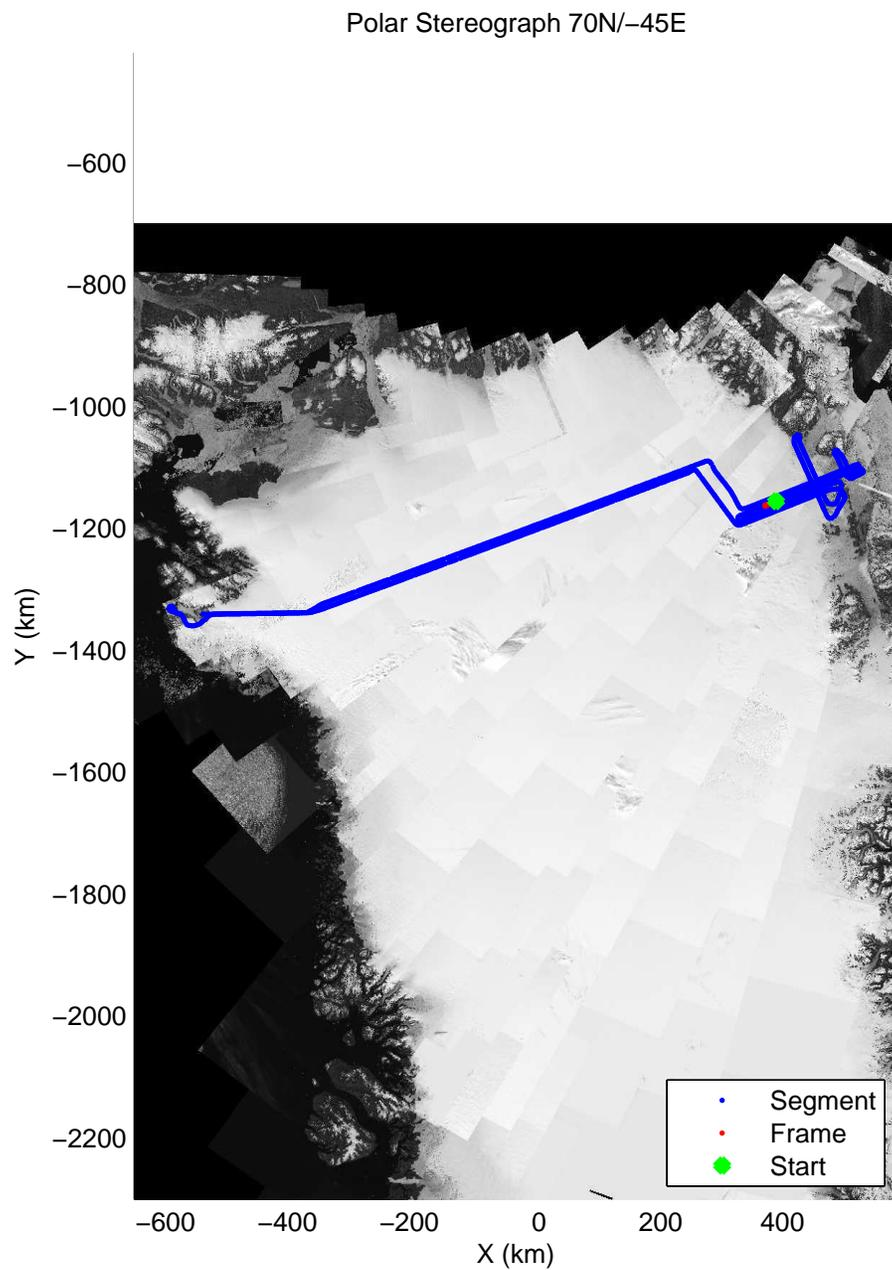
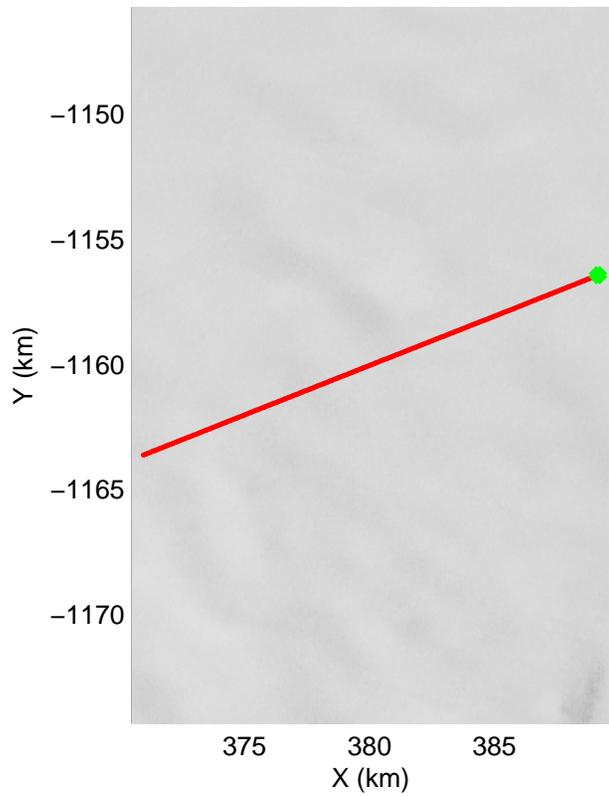
accum 2011_Greenland_P3: "NEIS 04" 20110502_01_080: 14:18:39.8 to 14:21:02.7 GPS






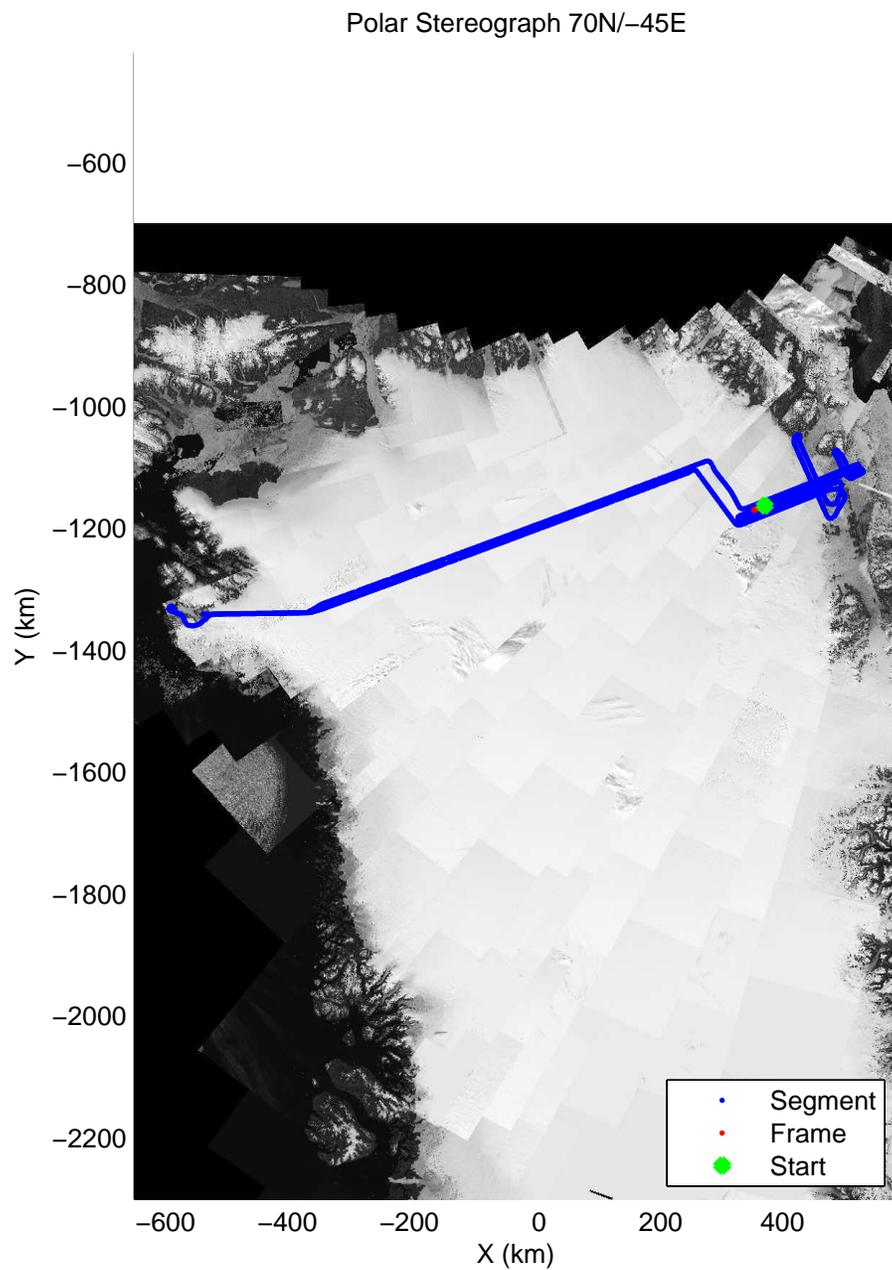
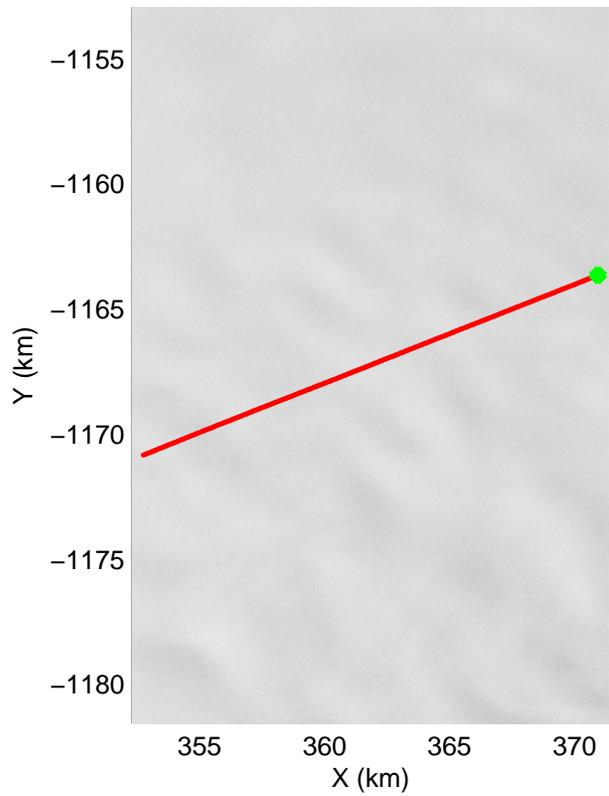
accum 2011_Greenland_P3: "NEIS 04" 20110502_01_081: 14:21:02.9 to 14:23:25.5 GPS






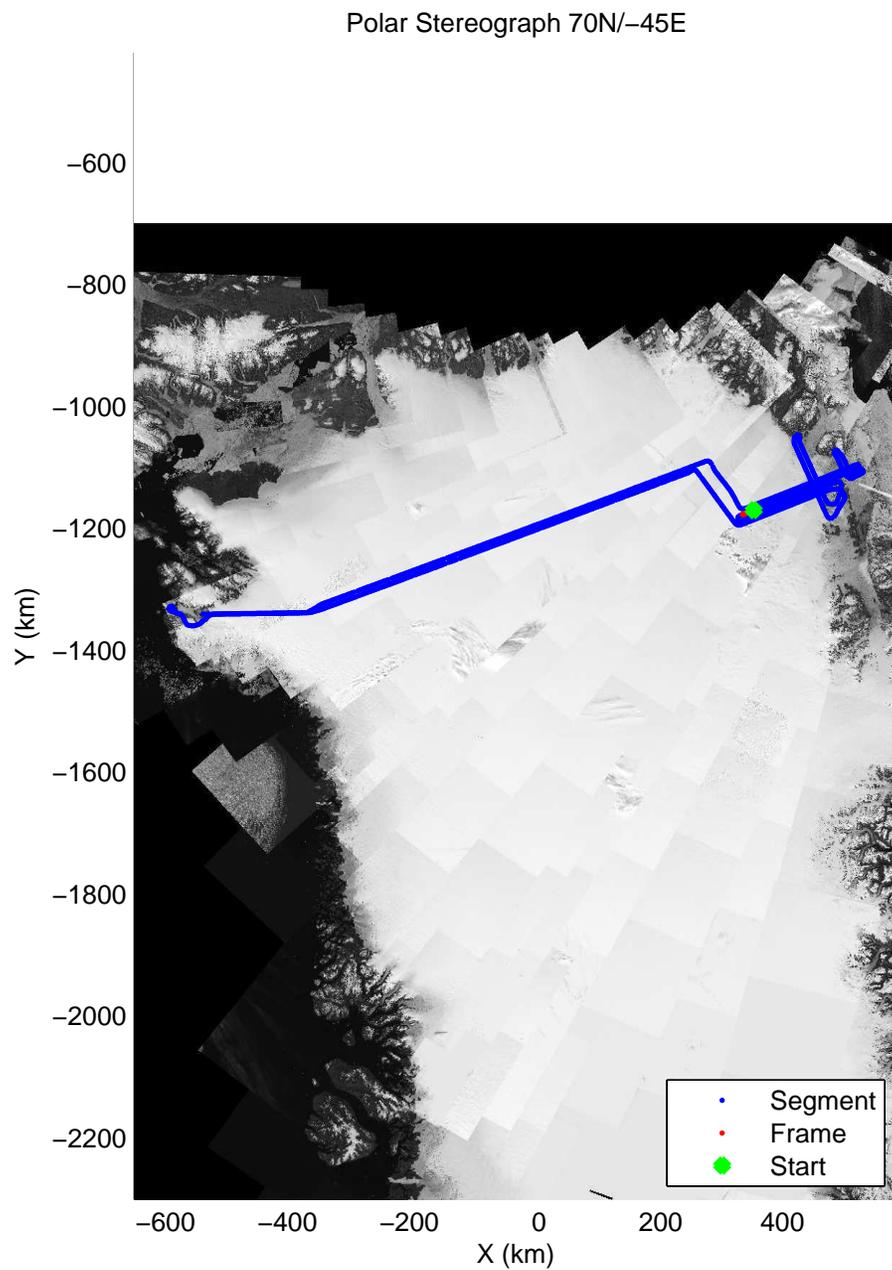
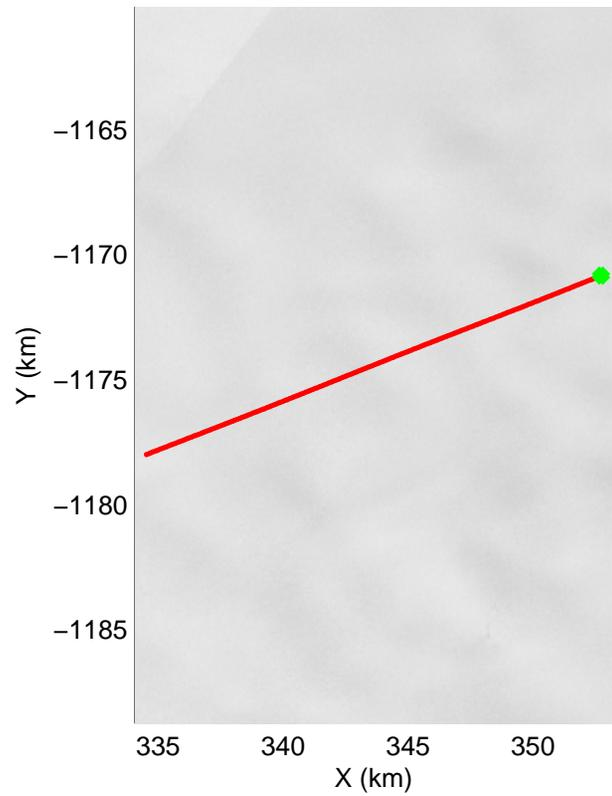
accum 2011_Greenland_P3: "NEIS 04" 20110502_01_082: 14:23:25.7 to 14:25:49.7 GPS






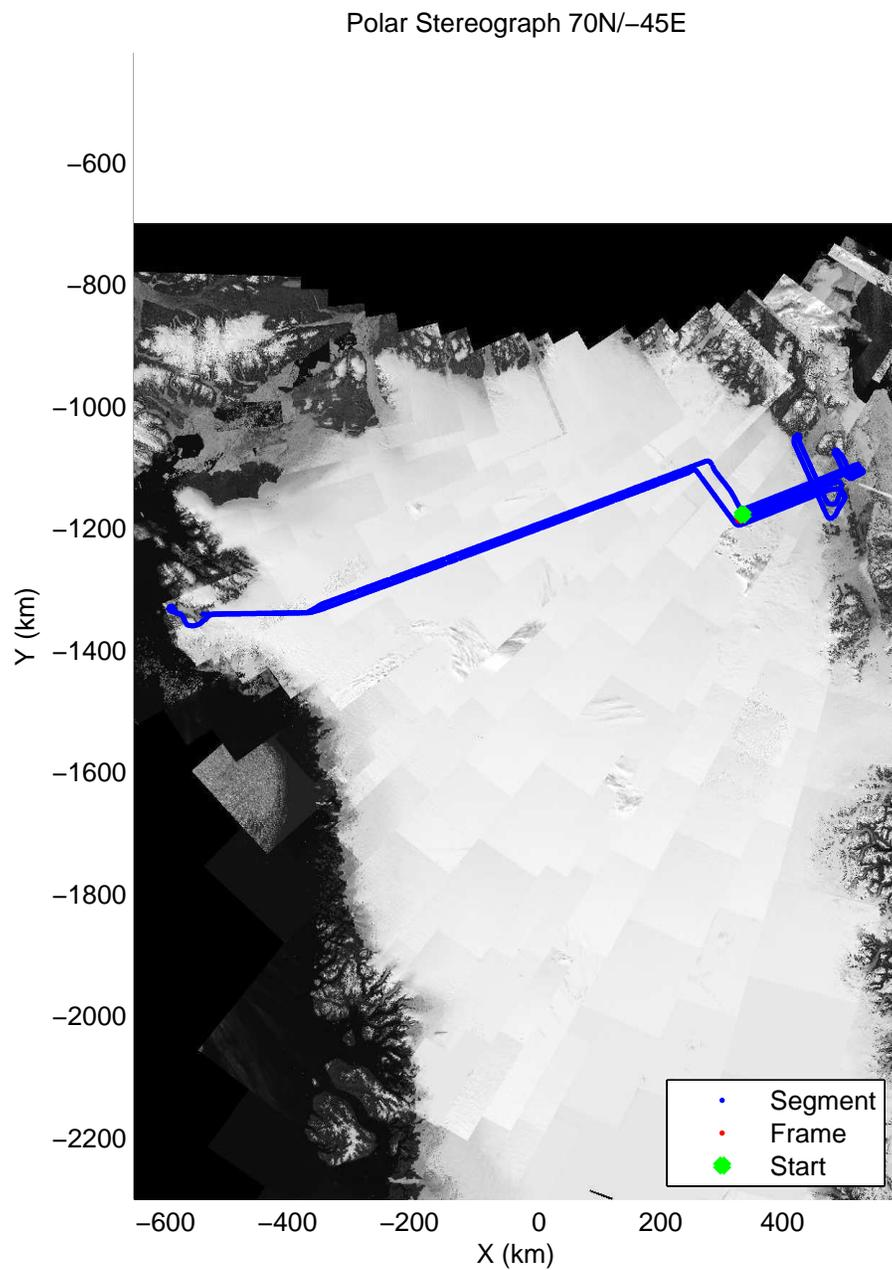

accum 2011_Greenland_P3: "NEIS 04" 20110502_01_083: 14:25:49.9 to 14:28:14.5 GPS






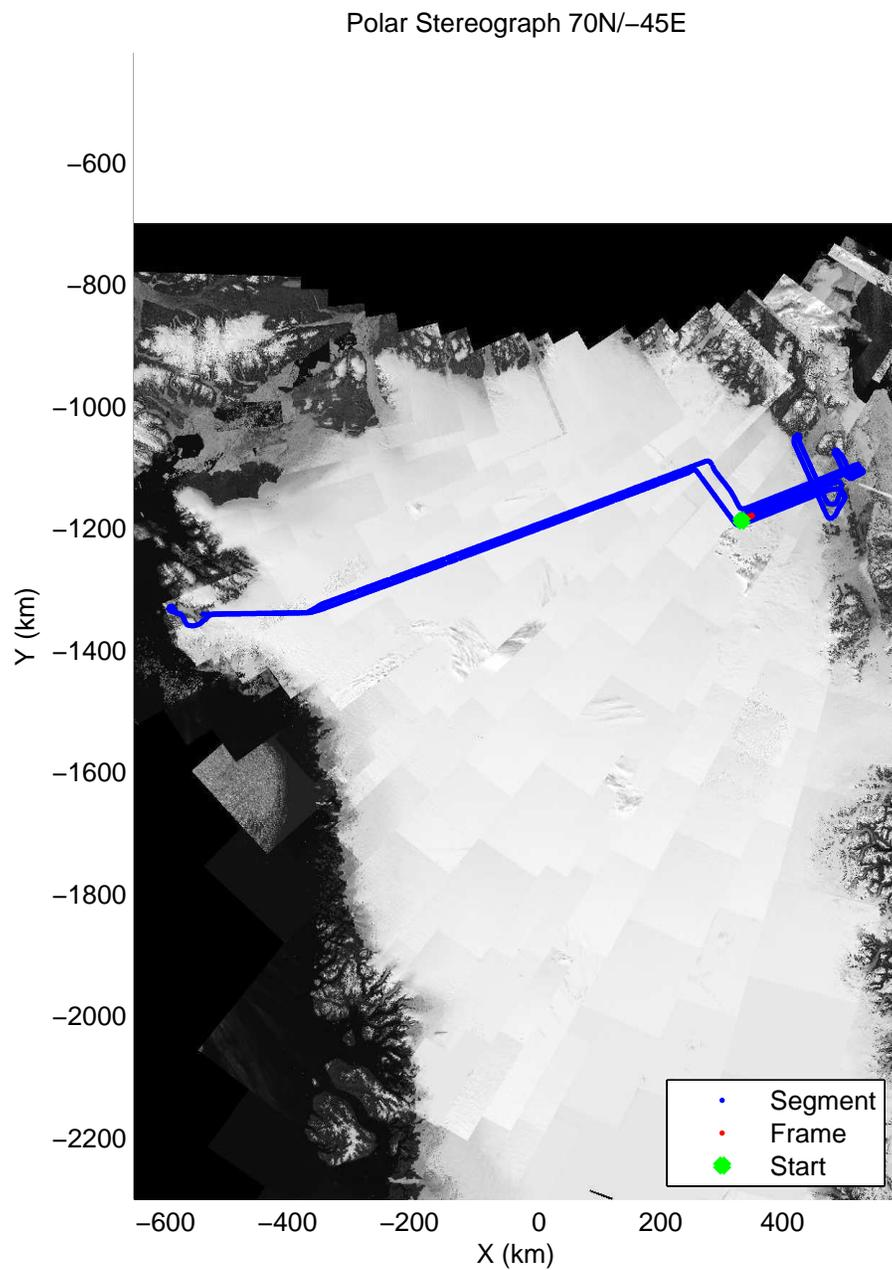
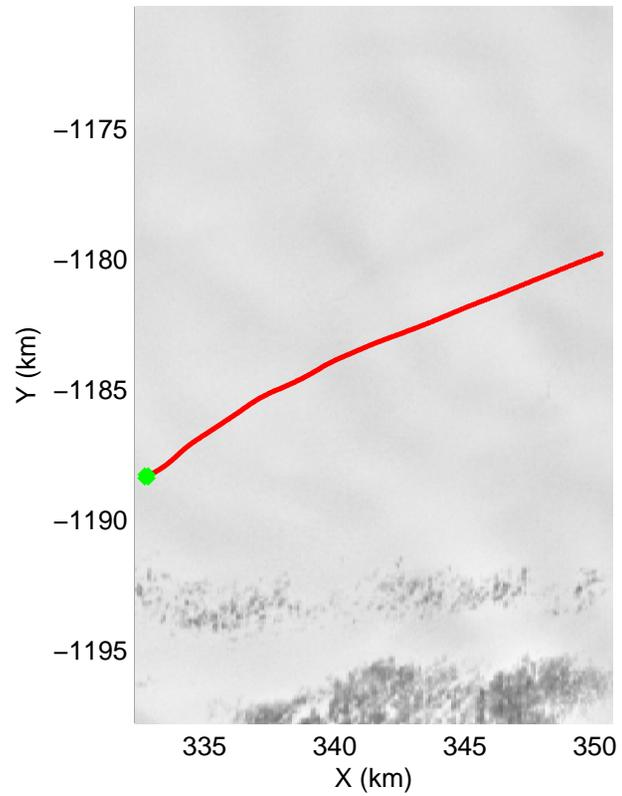
accum 2011_Greenland_P3: "NEIS 04" 20110502_01_084: 14:28:14.7 to 14:30:39.9 GPS






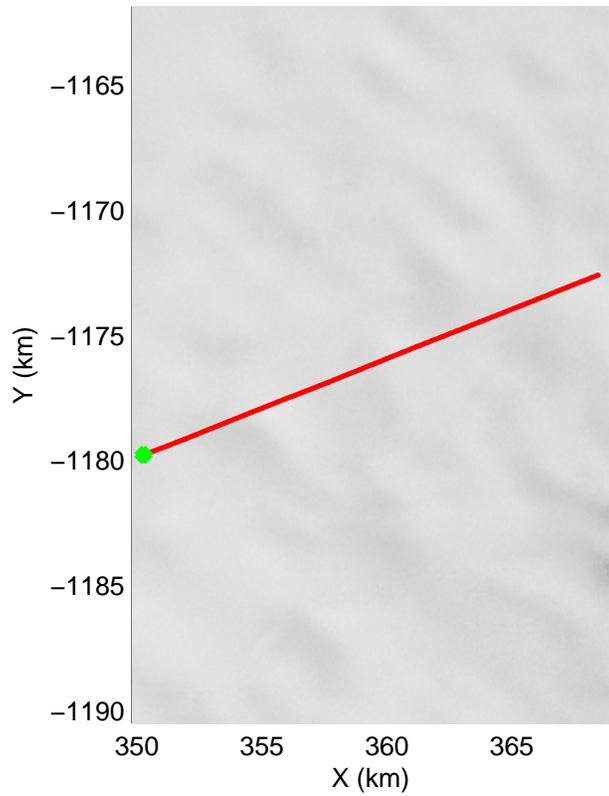
accum 2011_Greenland_P3: "NEIS 04" 20110502_01_085: 14:30:40.1 to 14:33:28.3 GPS



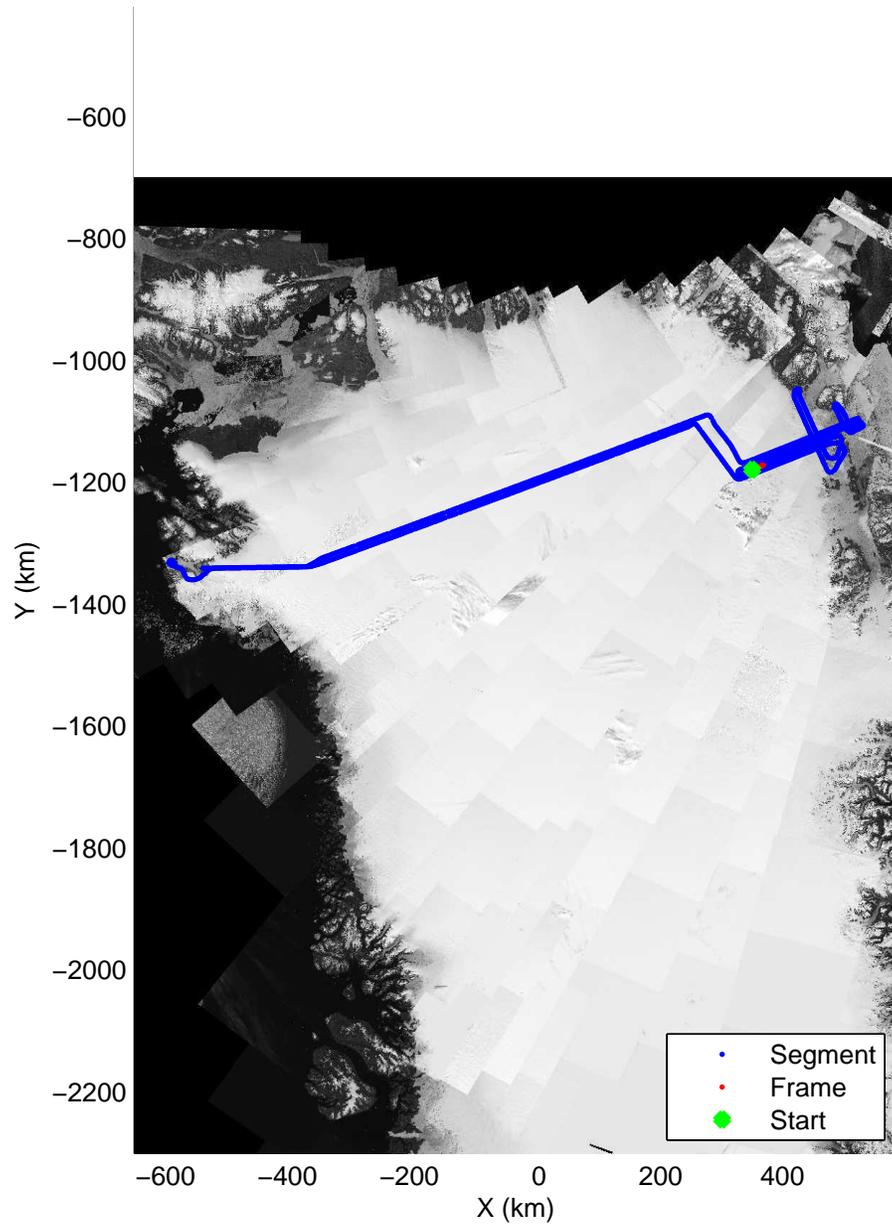


accum 2011_Greenland_P3: "NEIS 04" 20110502_01_086: 14:33:28.5 to 14:36:11.2 GPS




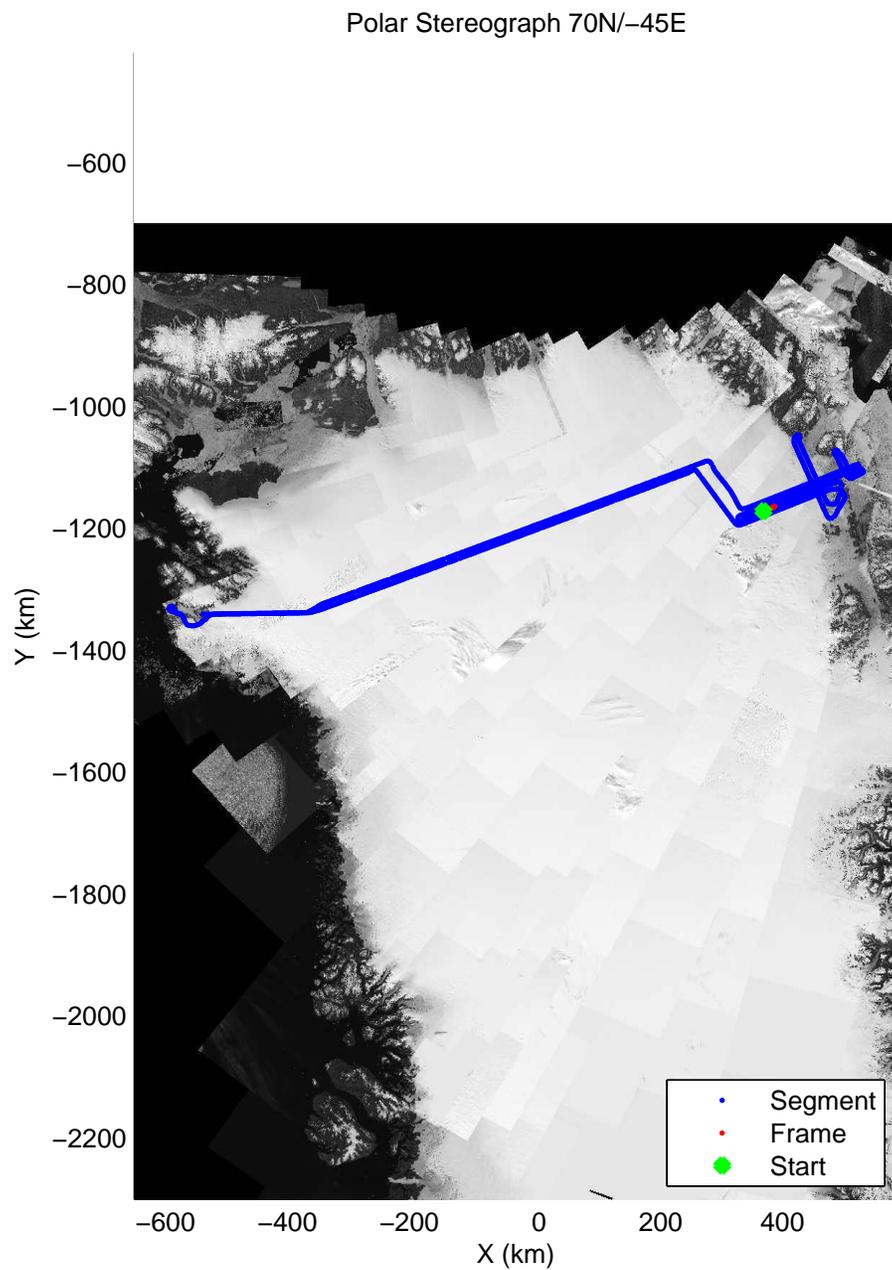
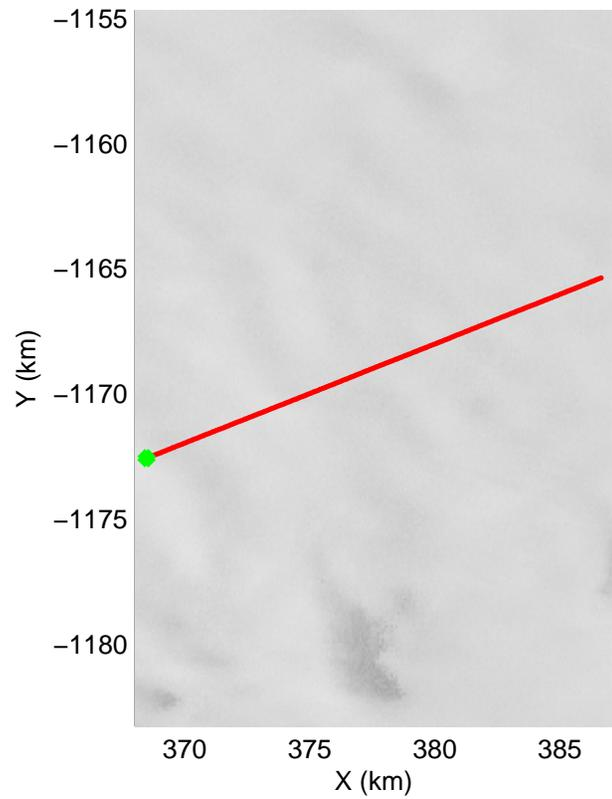


Polar Stereograph 70N/-45E




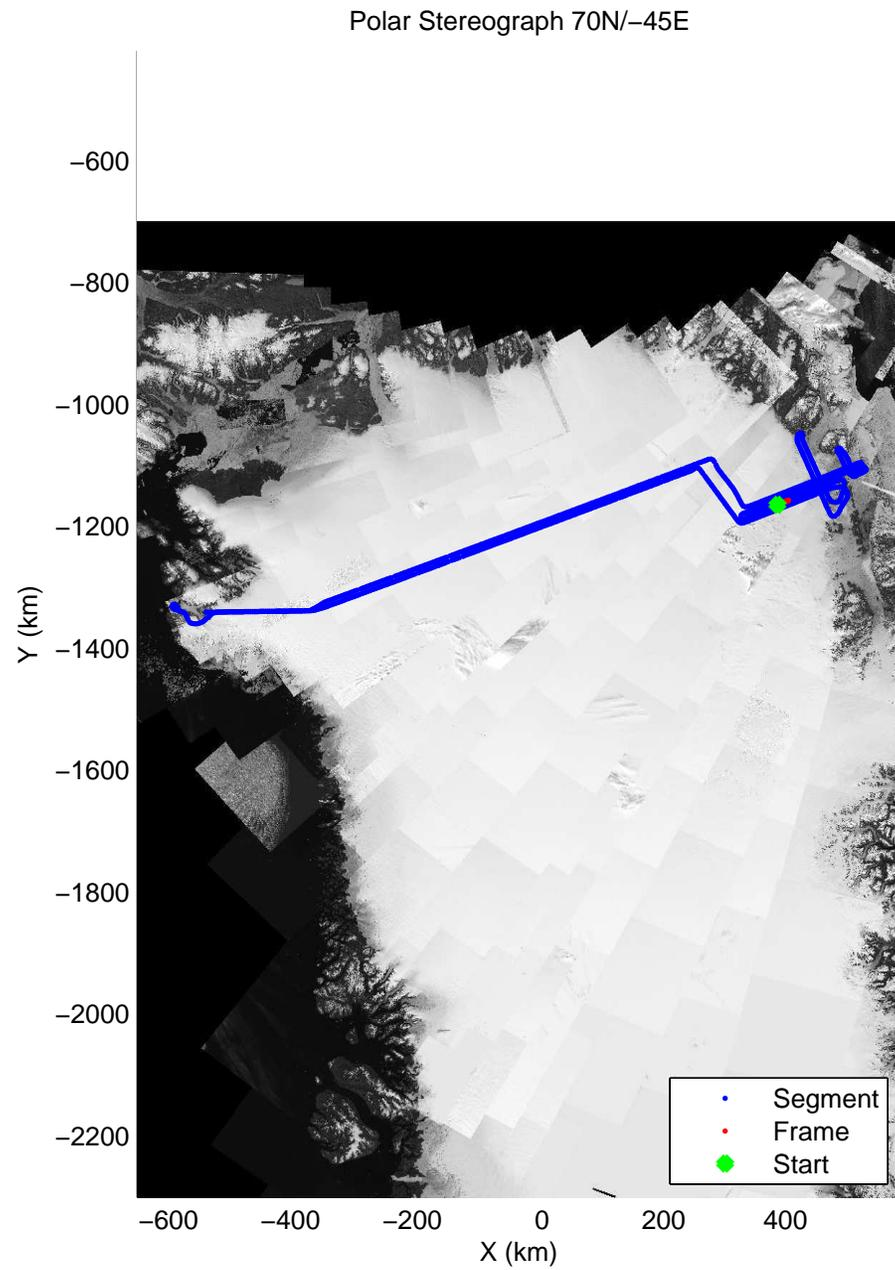
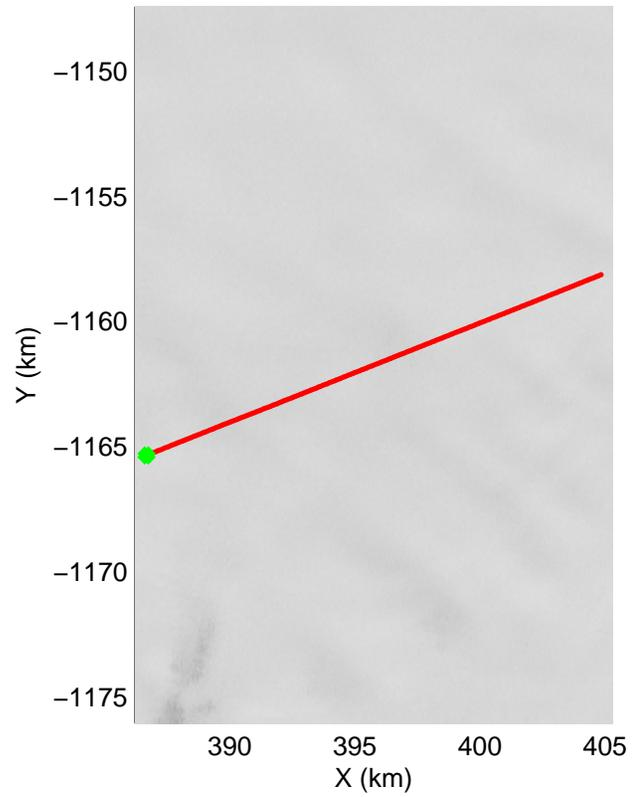

accum 2011_Greenland_P3: "NEIS 04" 20110502_01_087: 14:36:11.4 to 14:38:25.9 GPS







accum 2011_Greenland_P3: "NEIS 04" 20110502_01_088: 14:38:26.1 to 14:40:53.1 GPS



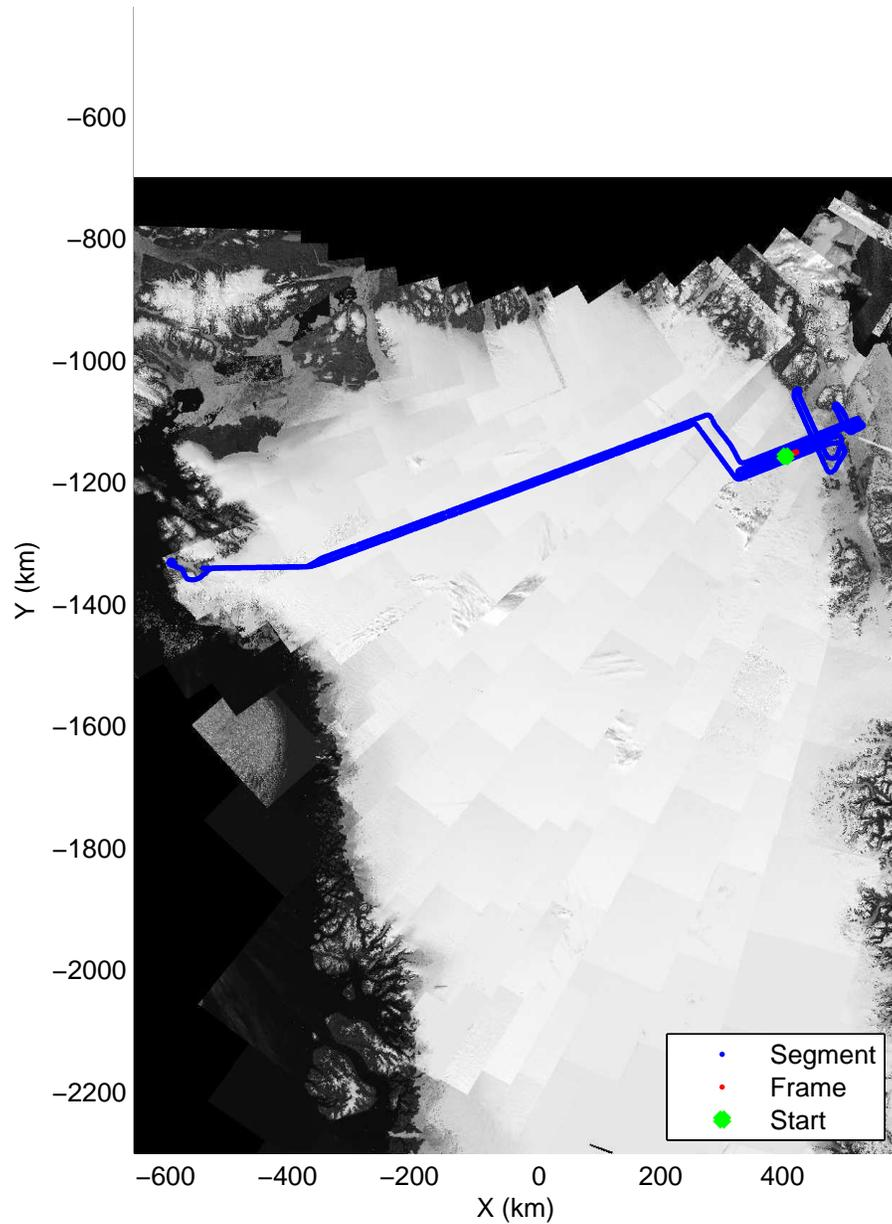


accum 2011_Greenland_P3: "NEIS 04" 20110502_01_089: 14:40:53.3 to 14:43:19.7 GPS




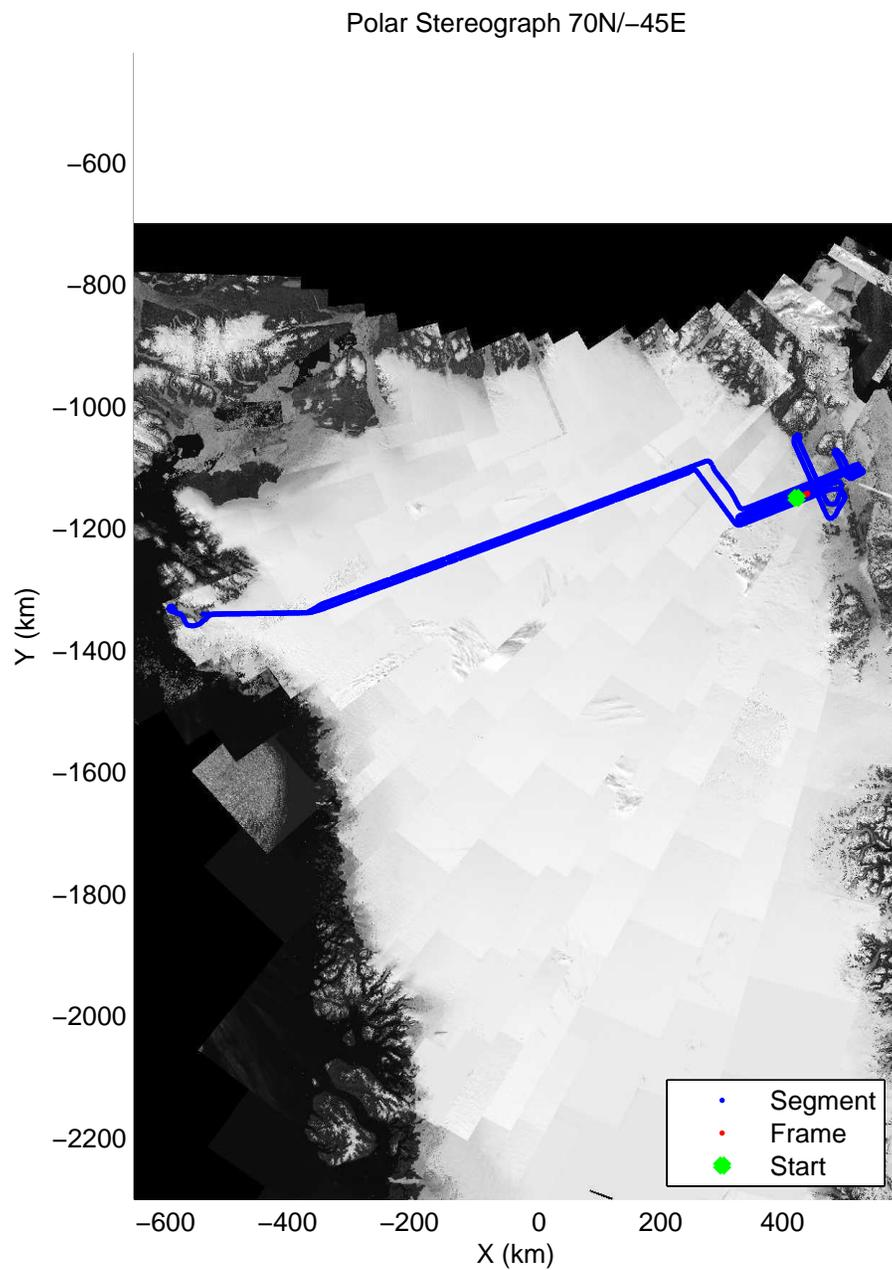
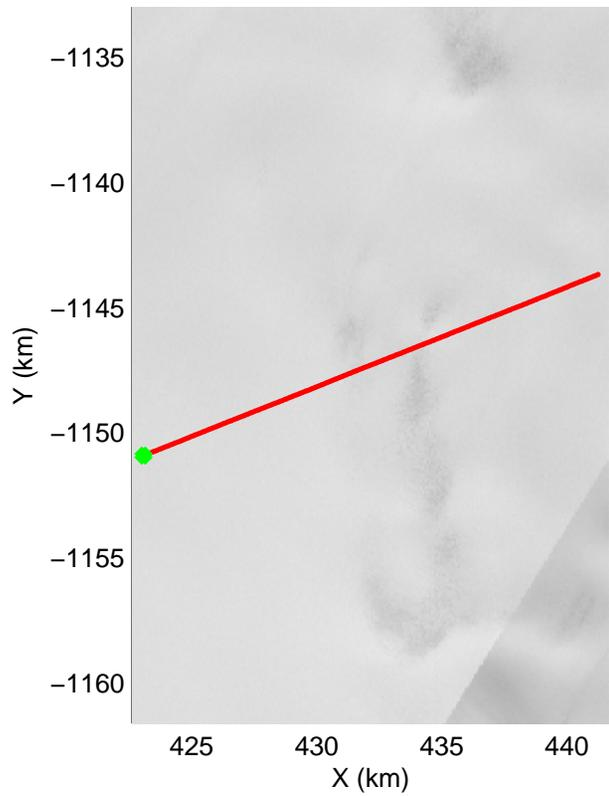


Polar Stereograph 70N/-45E





accum 2011_Greenland_P3: "NEIS 04" 20110502_01_090: 14:43:19.9 to 14:45:44.6 GPS



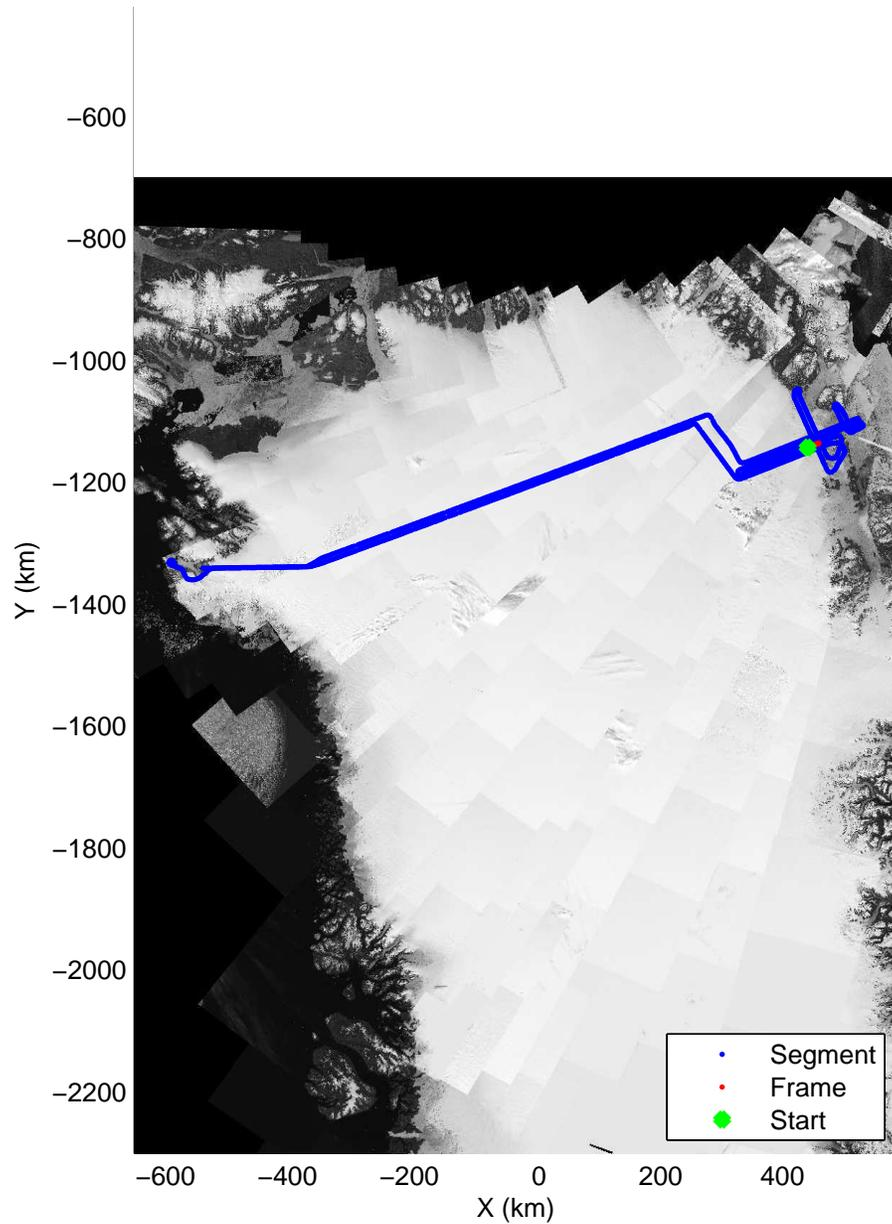


accum 2011_Greenland_P3: "NEIS 04" 20110502_01_091: 14:45:44.9 to 14:48:09.4 GPS




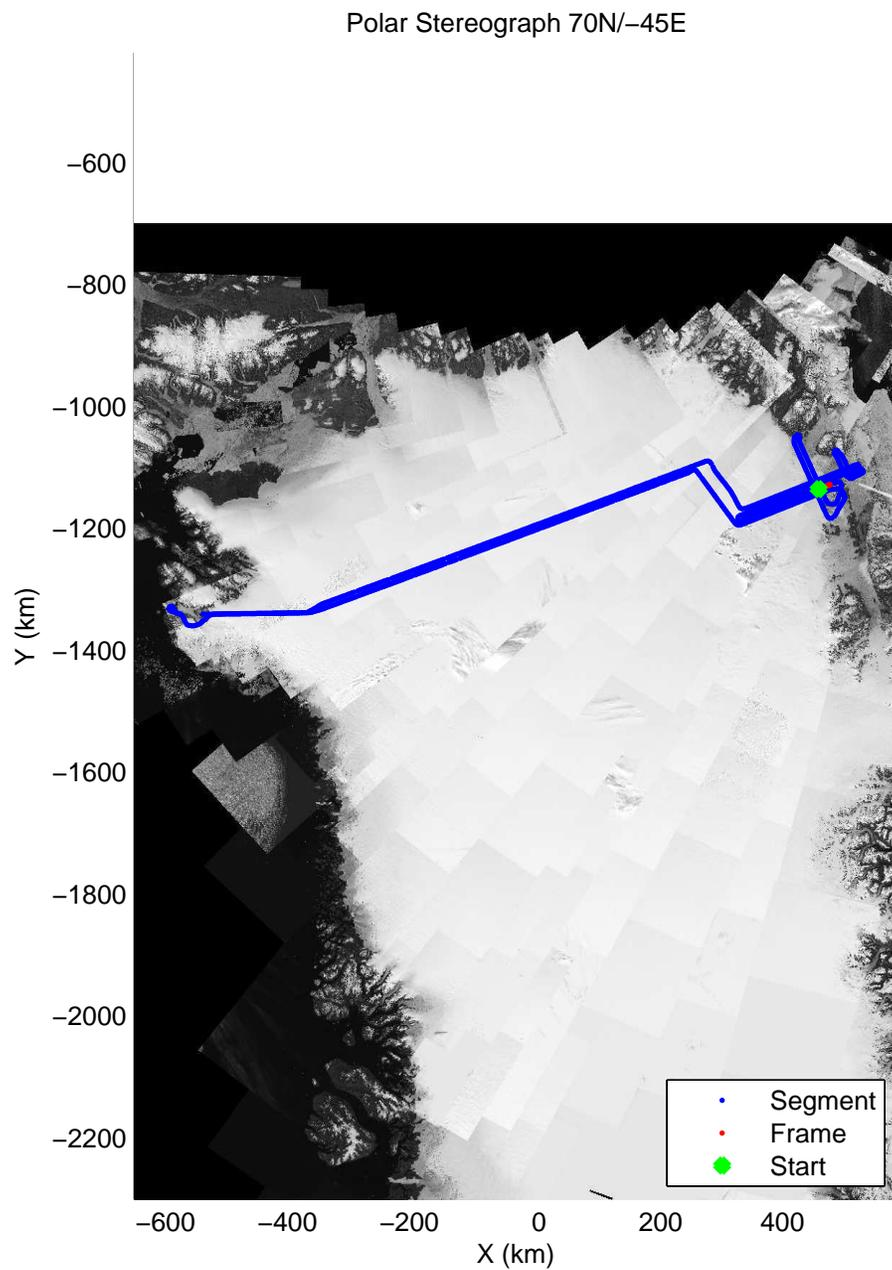



Polar Stereograph 70N/-45E




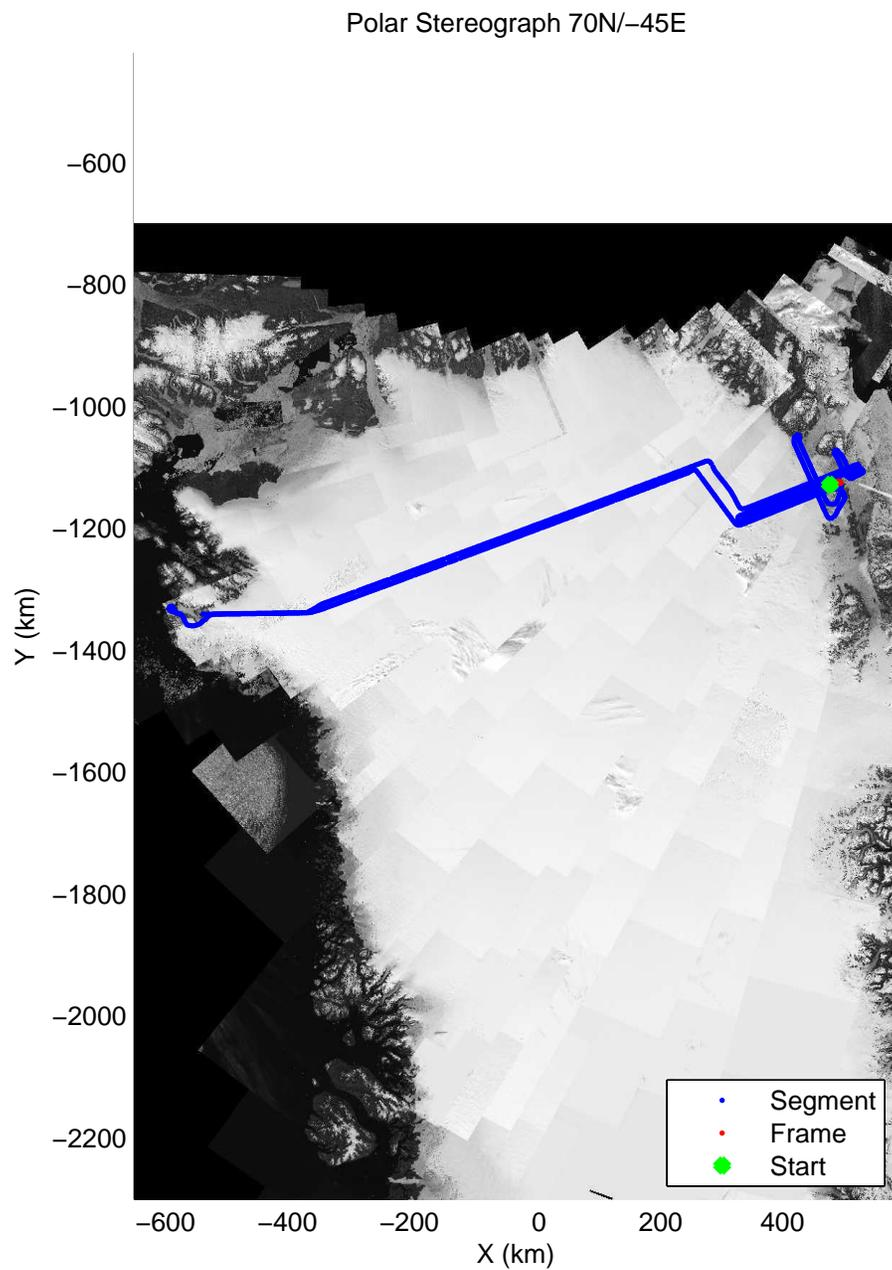

accum 2011_Greenland_P3: "NEIS 04" 20110502_01_092: 14:48:09.6 to 14:50:35.5 GPS






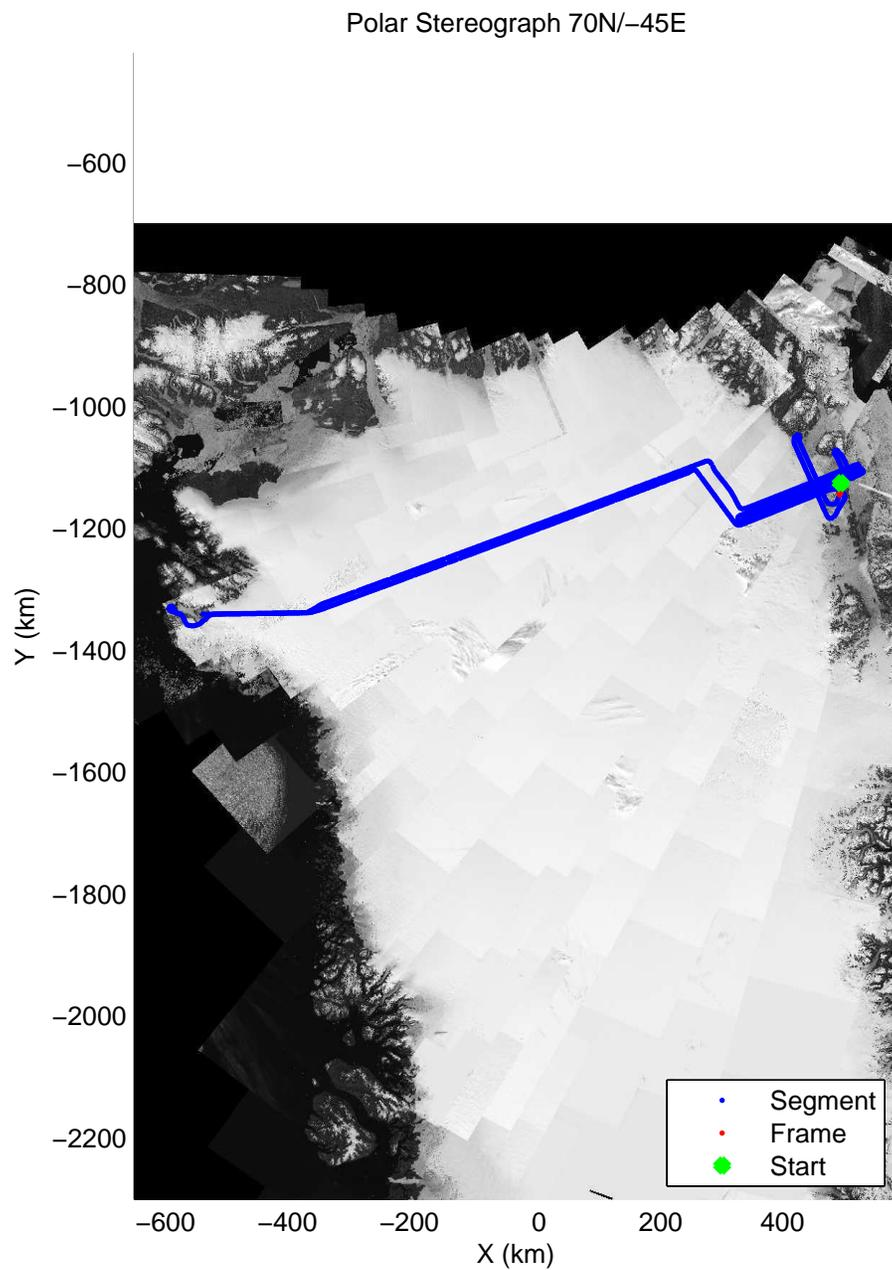
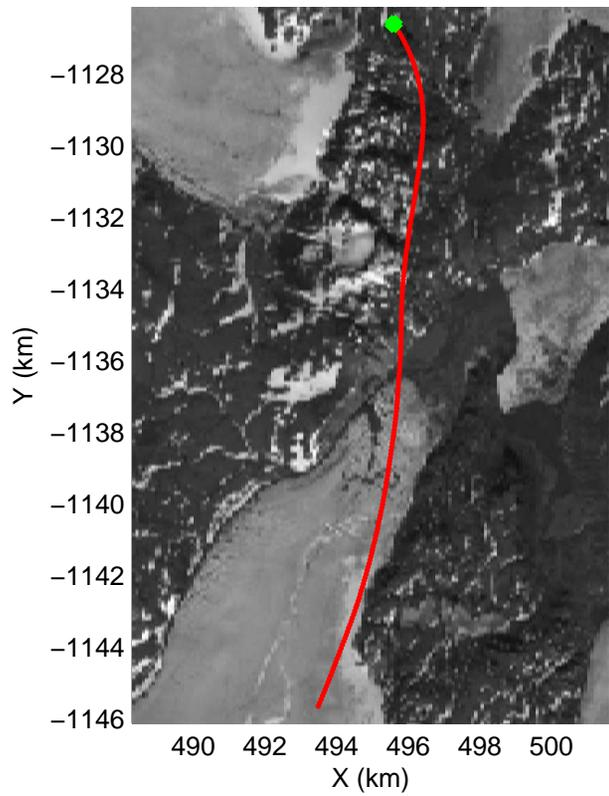
accum 2011_Greenland_P3: "NEIS 04" 20110502_01_093: 14:50:35.7 to 14:52:58.3 GPS






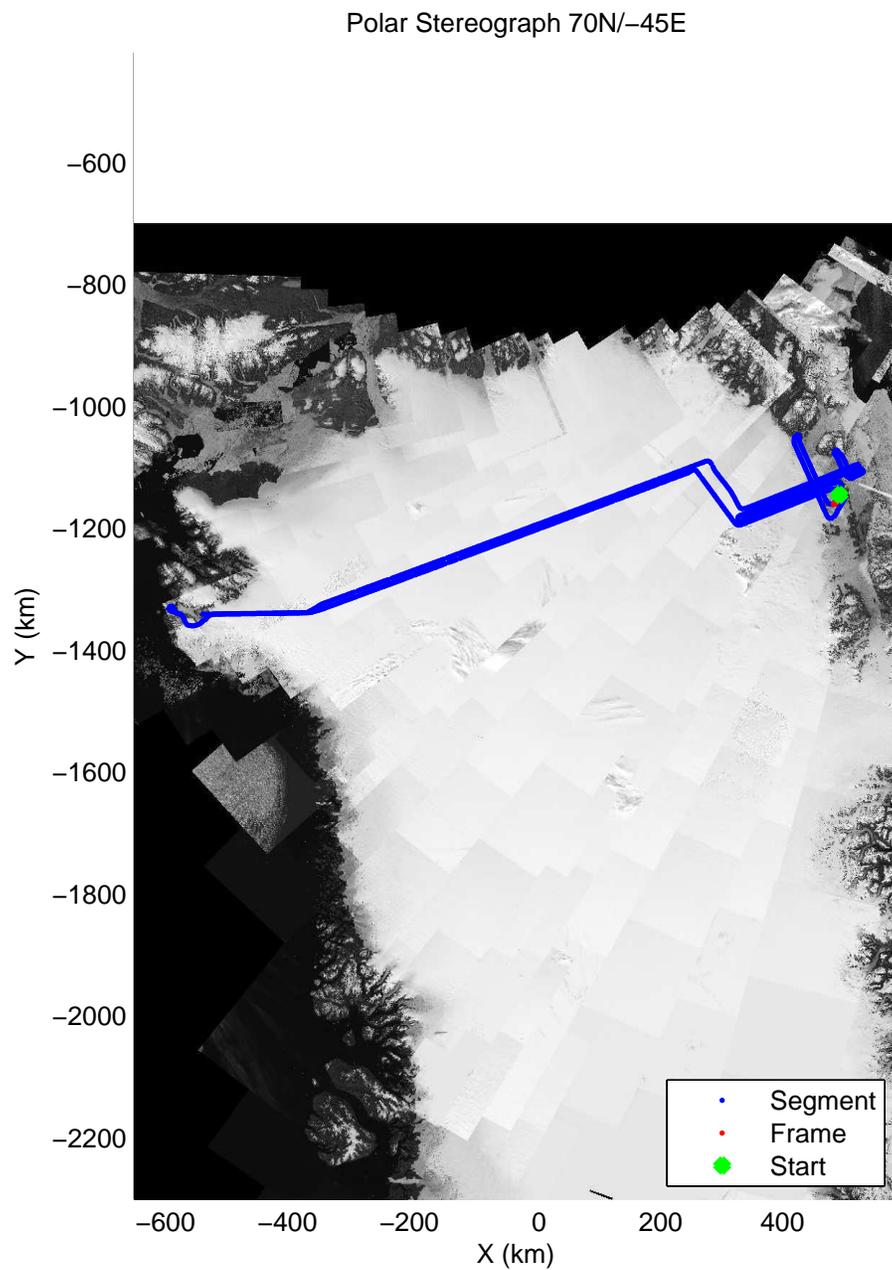

accum 2011_Greenland_P3: "NEIS 04" 20110502_01_094: 14:52:58.5 to 14:55:34.1 GPS






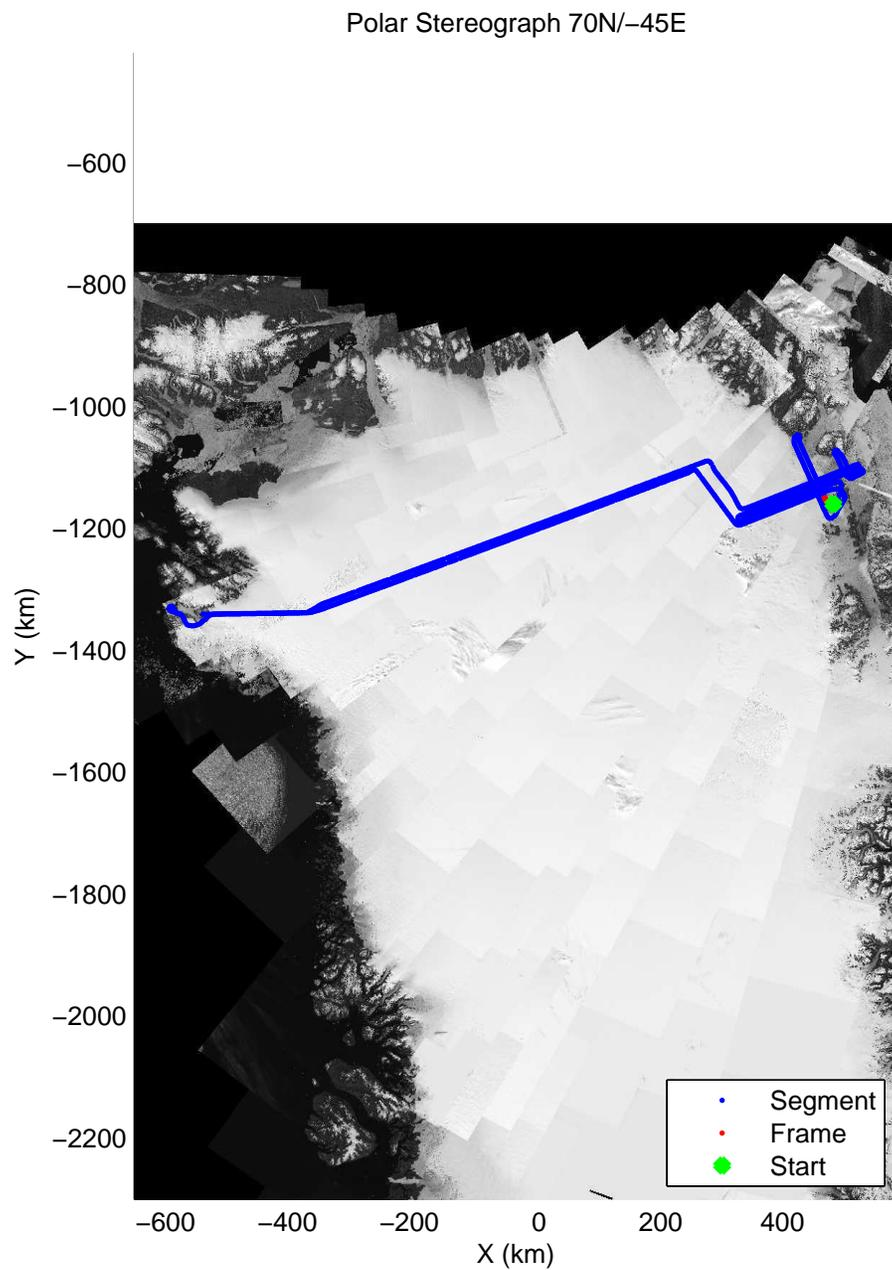
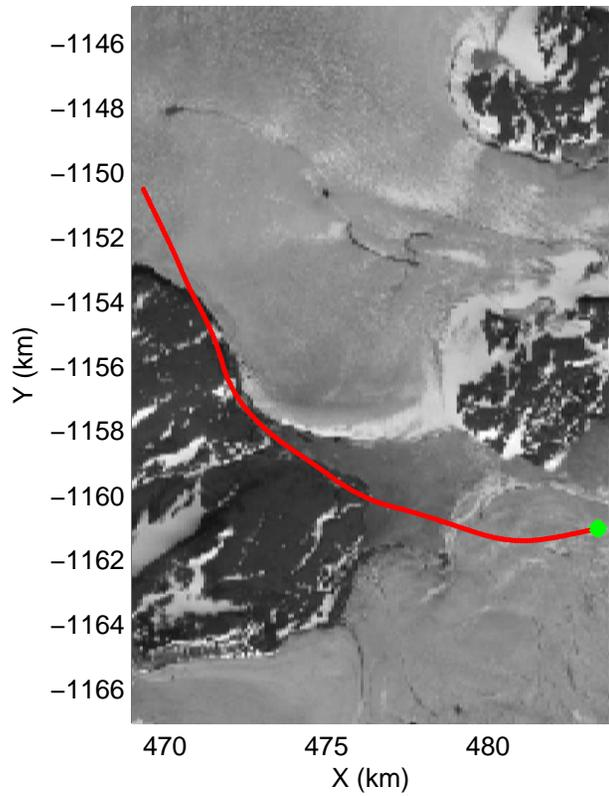
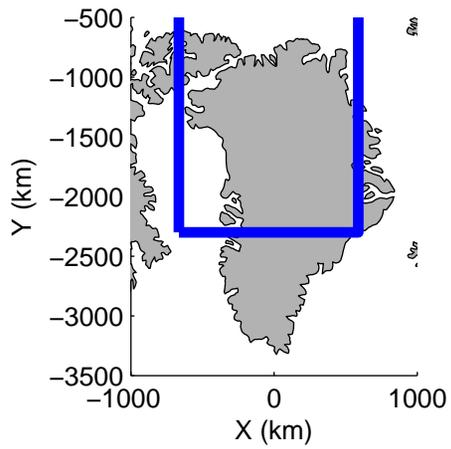
accum 2011_Greenland_P3: "NEIS 04" 20110502_01_095: 14:55:34.3 to 14:58:29.5 GPS






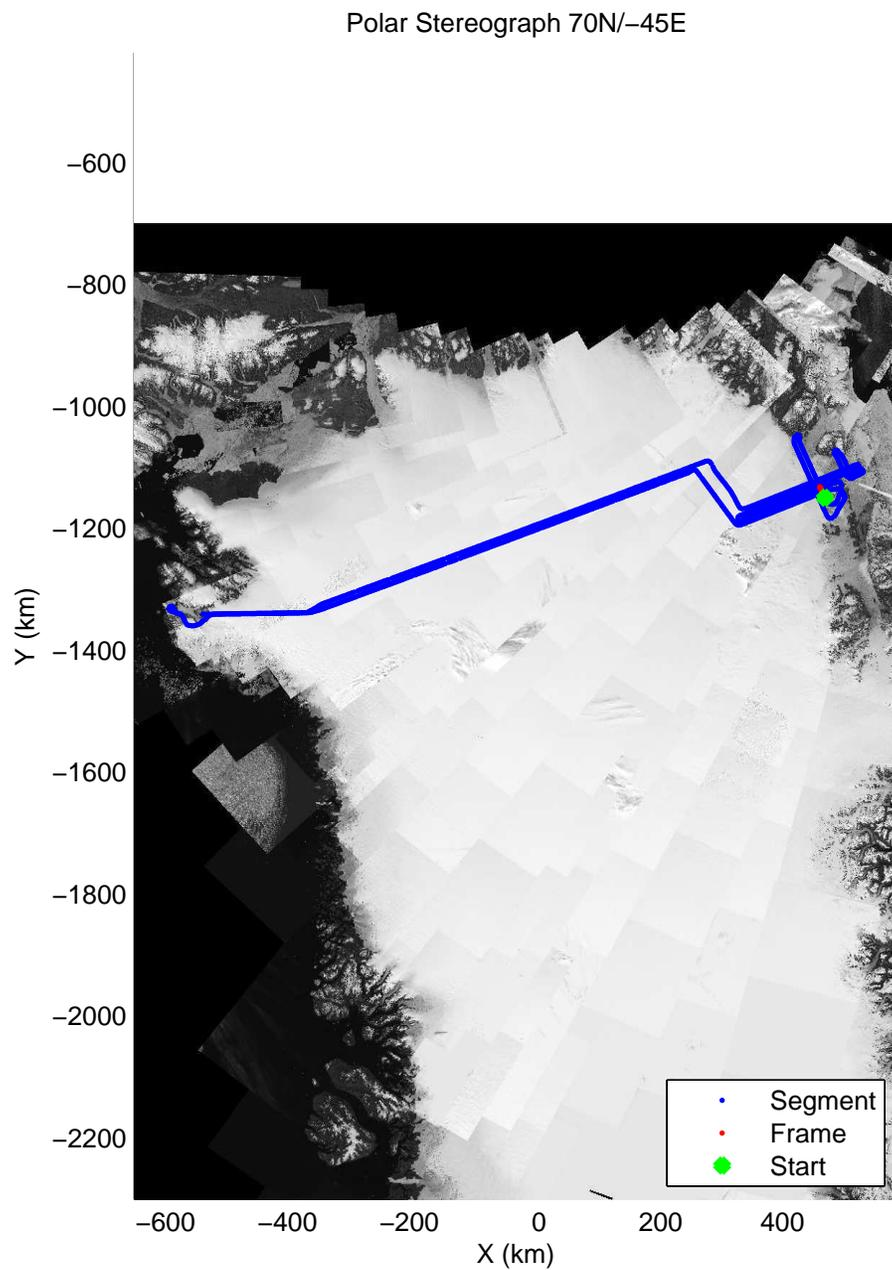

accum 2011_Greenland_P3: "NEIS 04" 20110502_01_096: 14:58:29.7 to 15:01:28.8 GPS






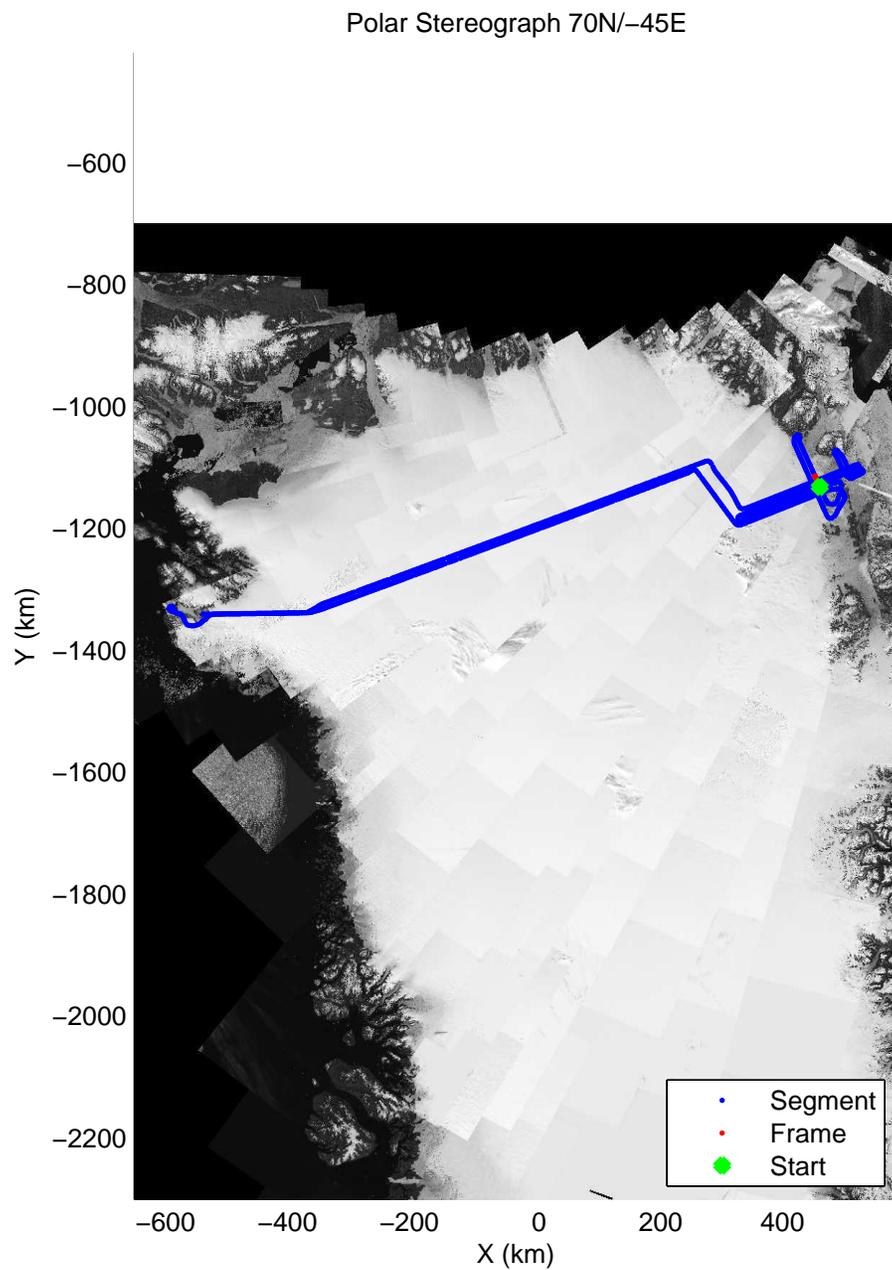
accum 2011_Greenland_P3: "NEIS 04" 20110502_01_097: 15:01:28.9 to 15:04:42.1 GPS






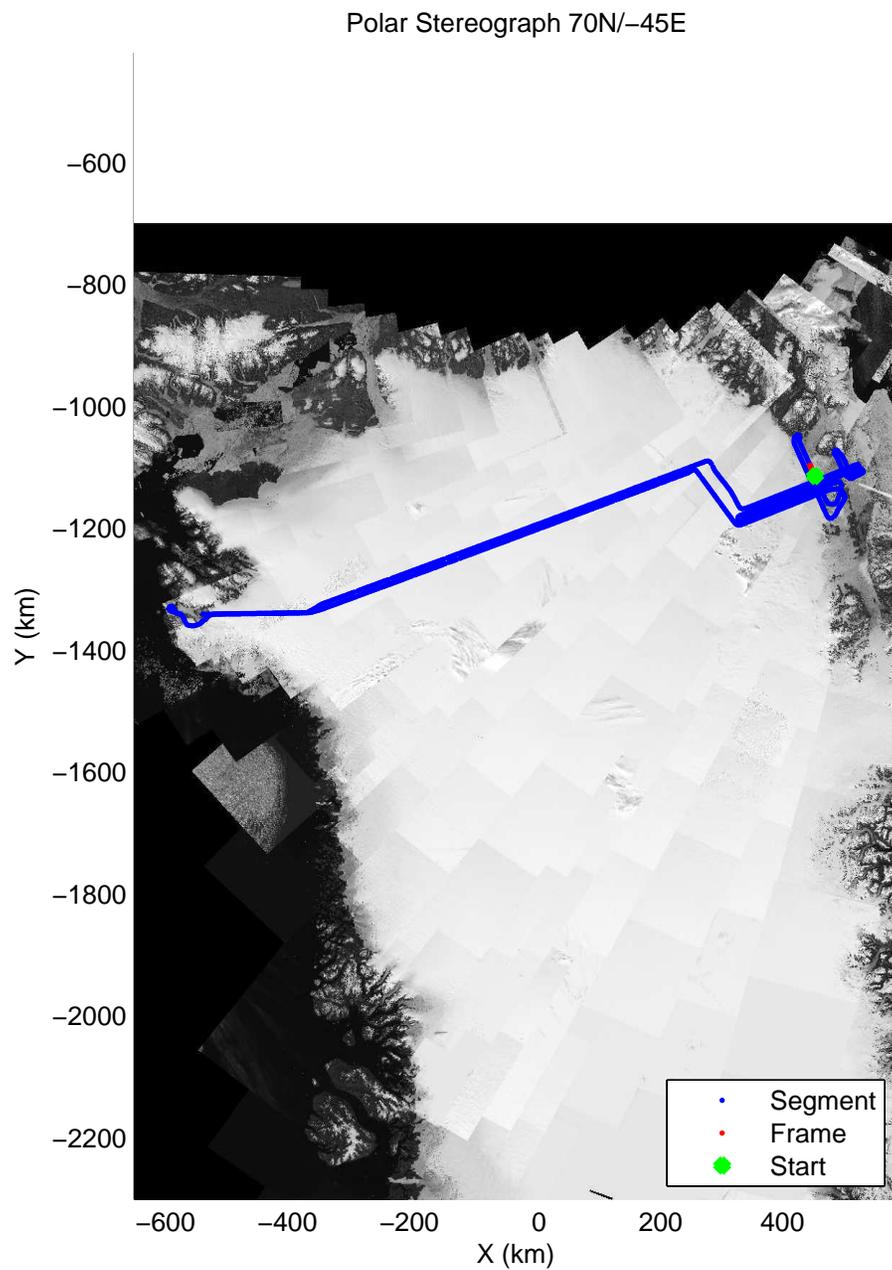

accum 2011_Greenland_P3: "NEIS 04" 20110502_01_098: 15:04:42.2 to 15:07:23.9 GPS






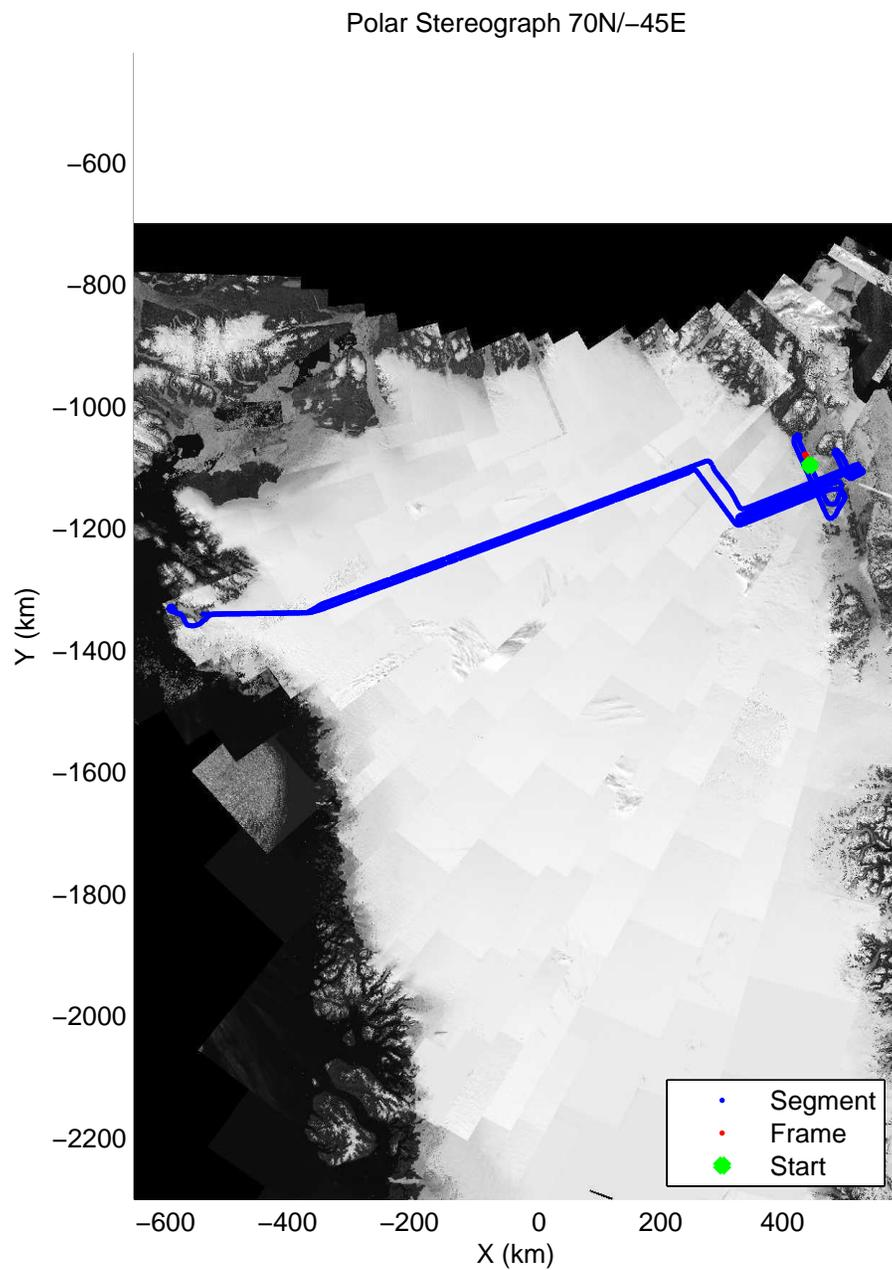

accum 2011_Greenland_P3: "NEIS 04" 20110502_01_099: 15:07:24.1 to 15:09:57.4 GPS






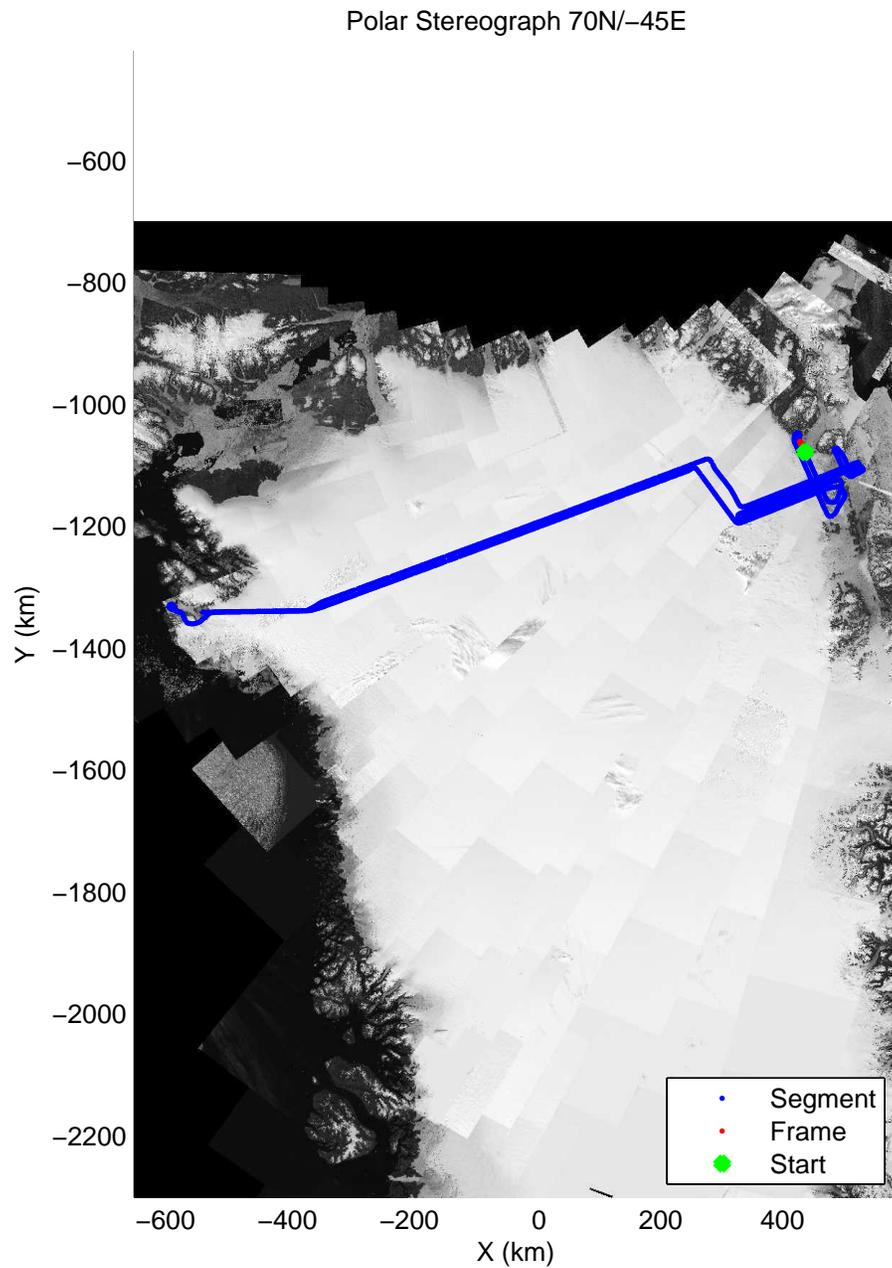


accum 2011_Greenland_P3: "NEIS 04" 20110502_01_100: 15:09:57.6 to 15:12:30.7 GPS






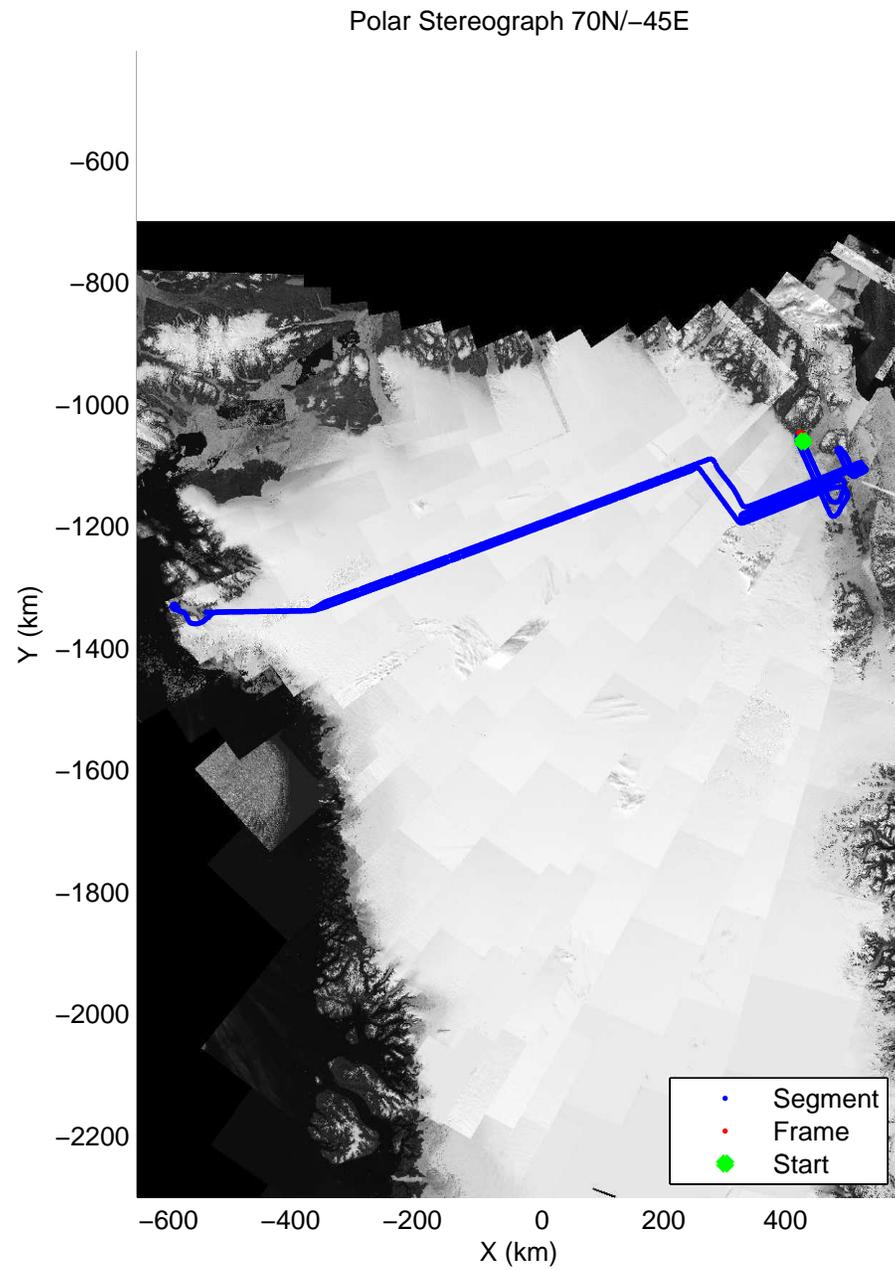


accum 2011_Greenland_P3: "NEIS 04" 20110502_01_101: 15:12:30.9 to 15:14:59.2 GPS






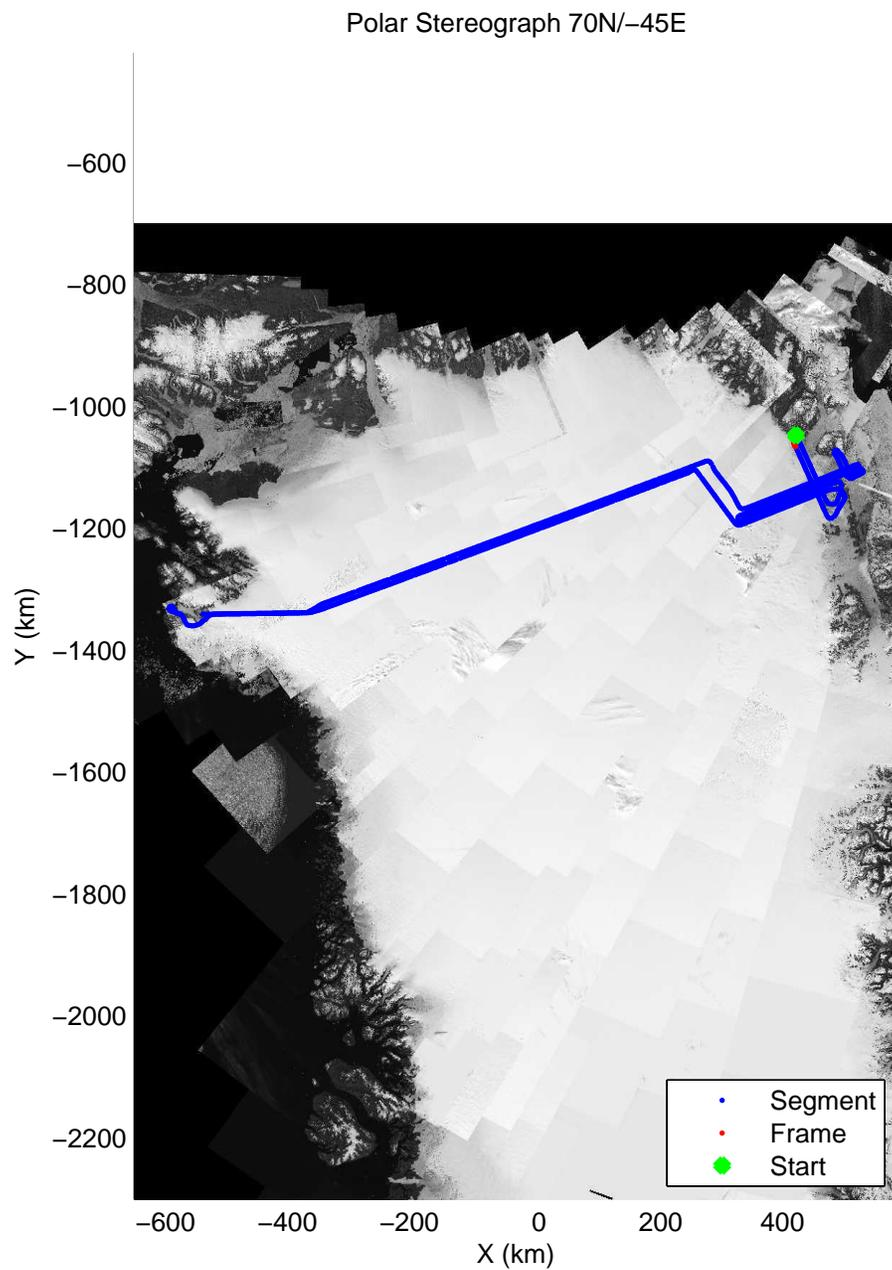
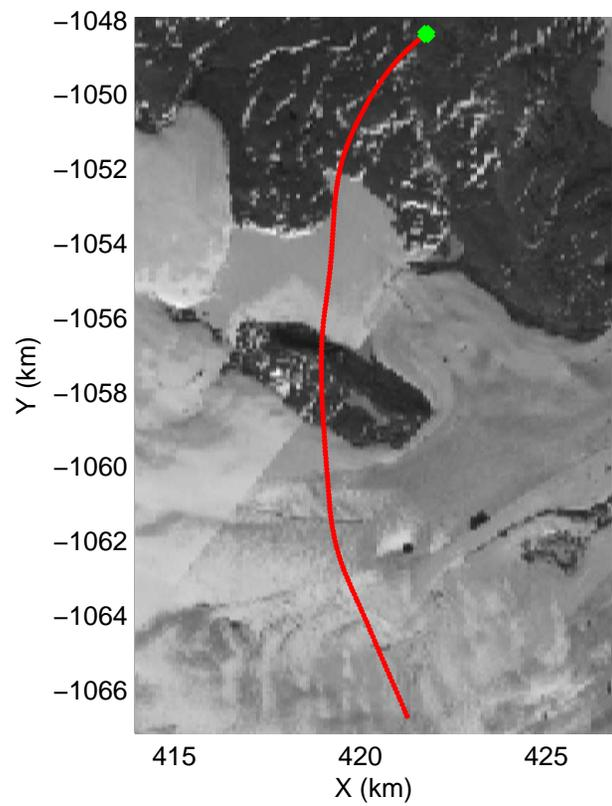
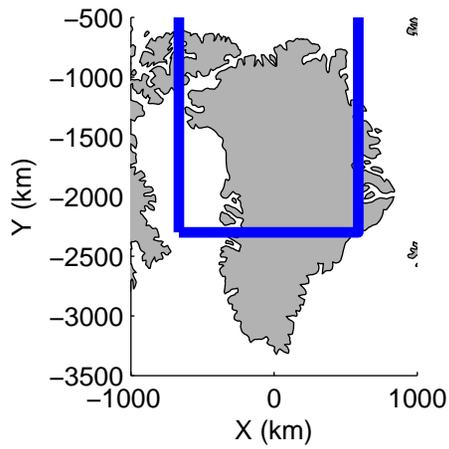
accum 2011_Greenland_P3: "NEIS 04" 20110502_01_102: 15:14:59.3 to 15:17:33.8 GPS






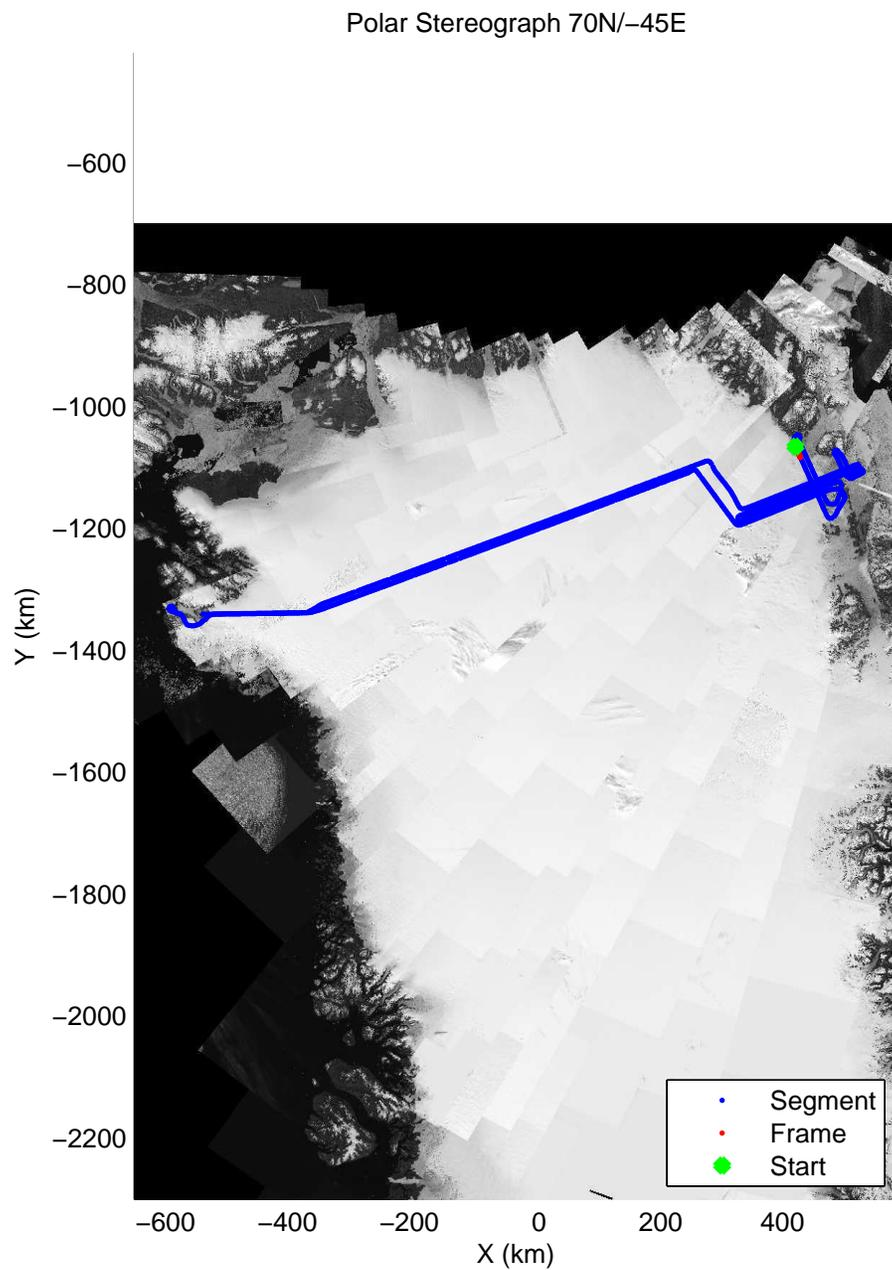

accum 2011_Greenland_P3: "NEIS 04" 20110502_01_103: 15:17:33.9 to 15:20:36.4 GPS






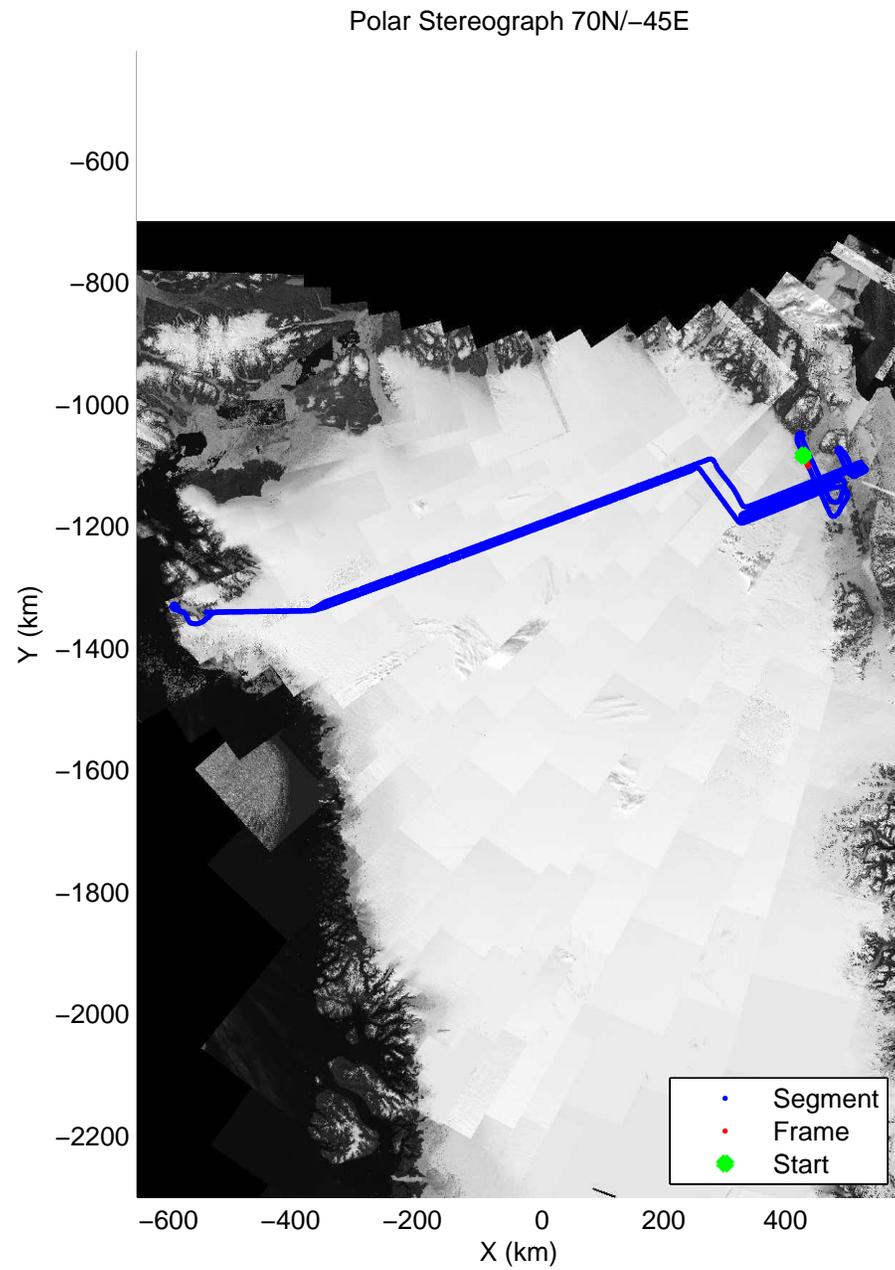


accum 2011_Greenland_P3: "NEIS 04" 20110502_01_104: 15:20:36.6 to 15:23:26.3 GPS






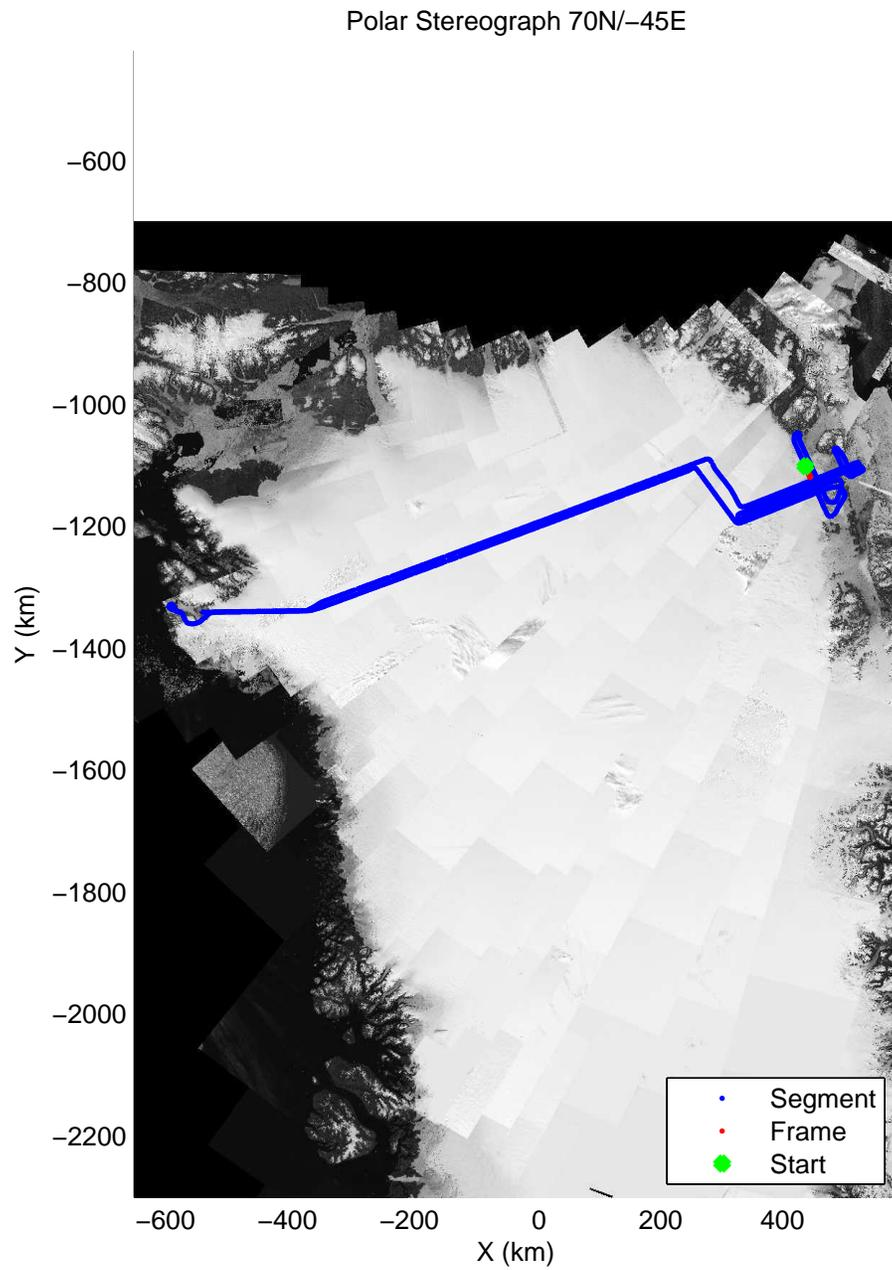


accum 2011_Greenland_P3: "NEIS 04" 20110502_01_105: 15:23:26.5 to 15:25:52.3 GPS






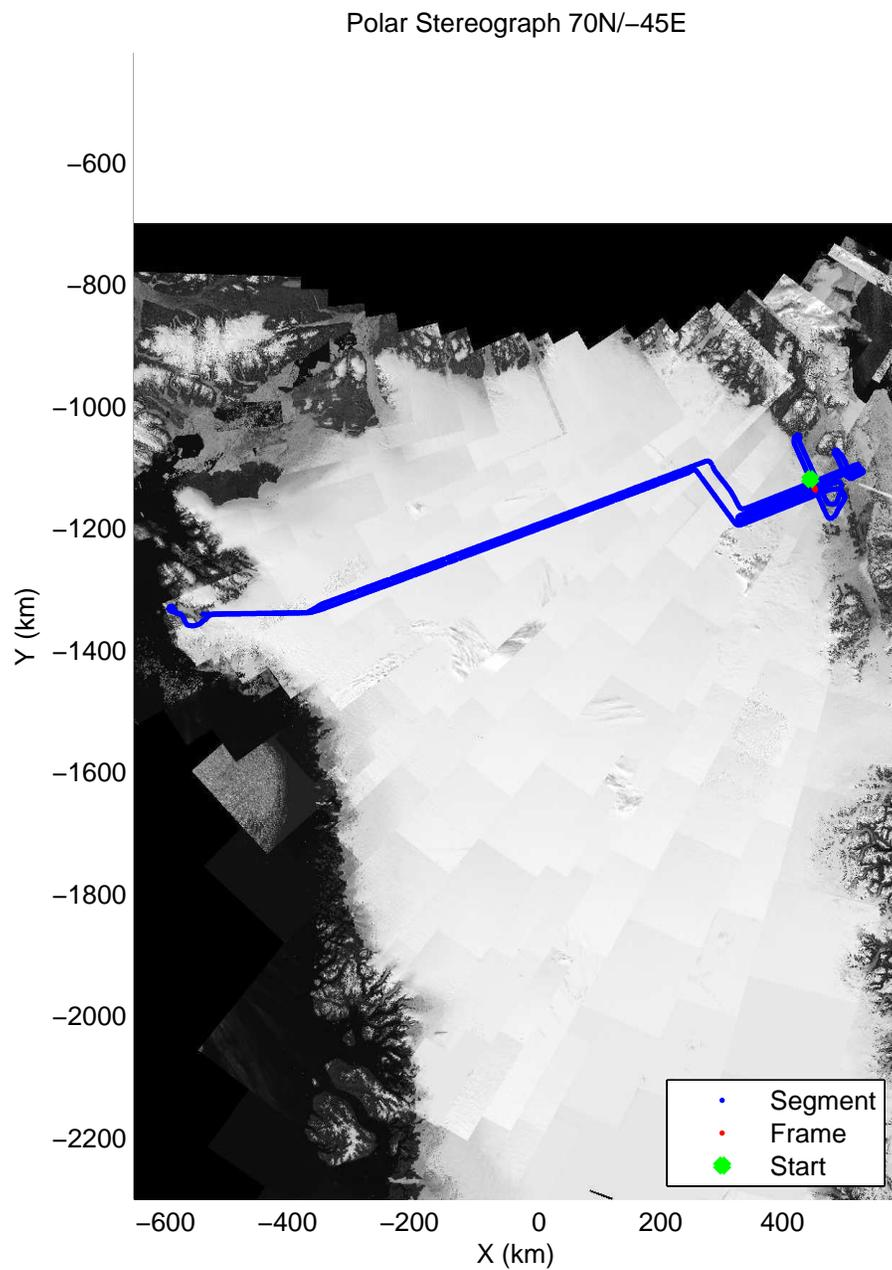
accum 2011_Greenland_P3: "NEIS 04" 20110502_01_106: 15:25:52.4 to 15:28:15.4 GPS






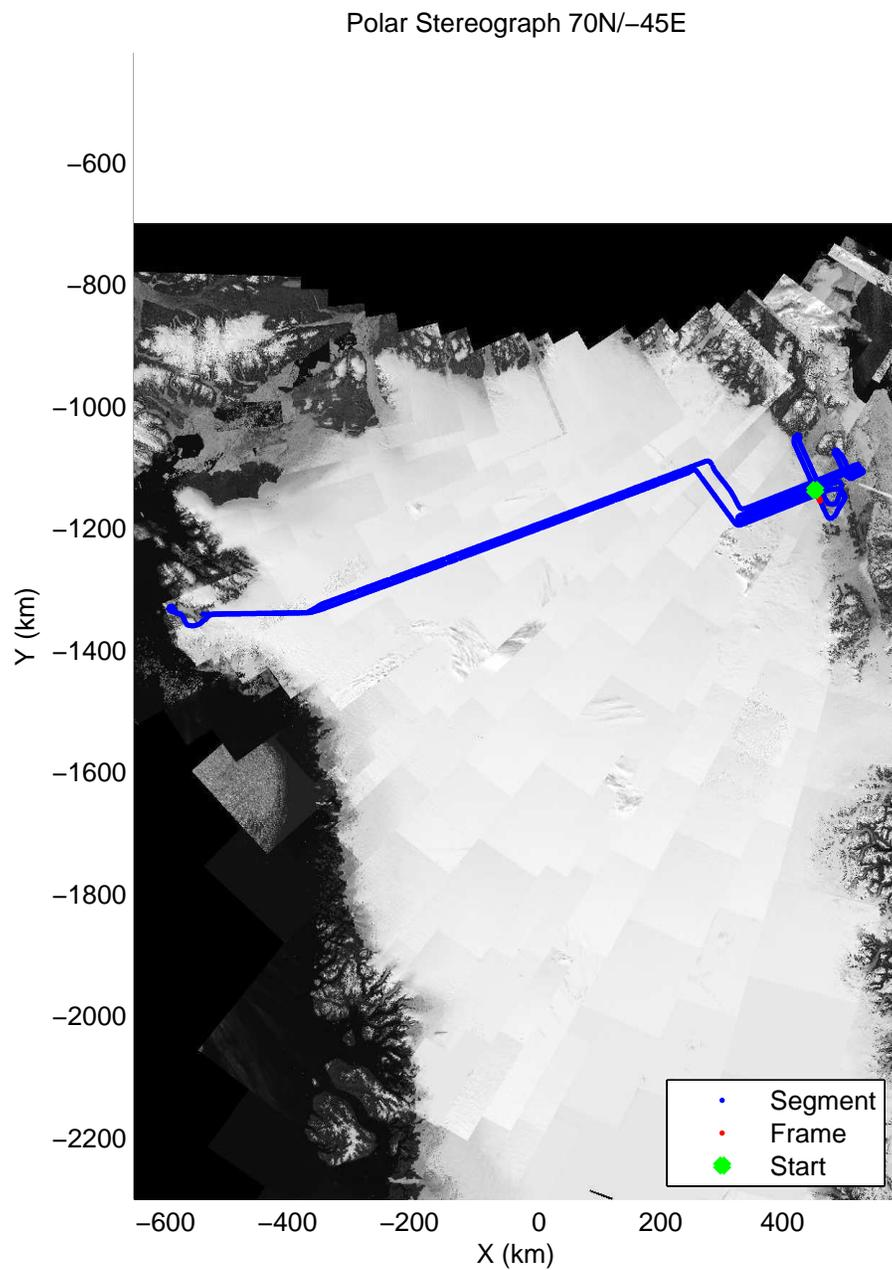

accum 2011_Greenland_P3: "NEIS 04" 20110502_01_107: 15:28:15.6 to 15:30:31.5 GPS






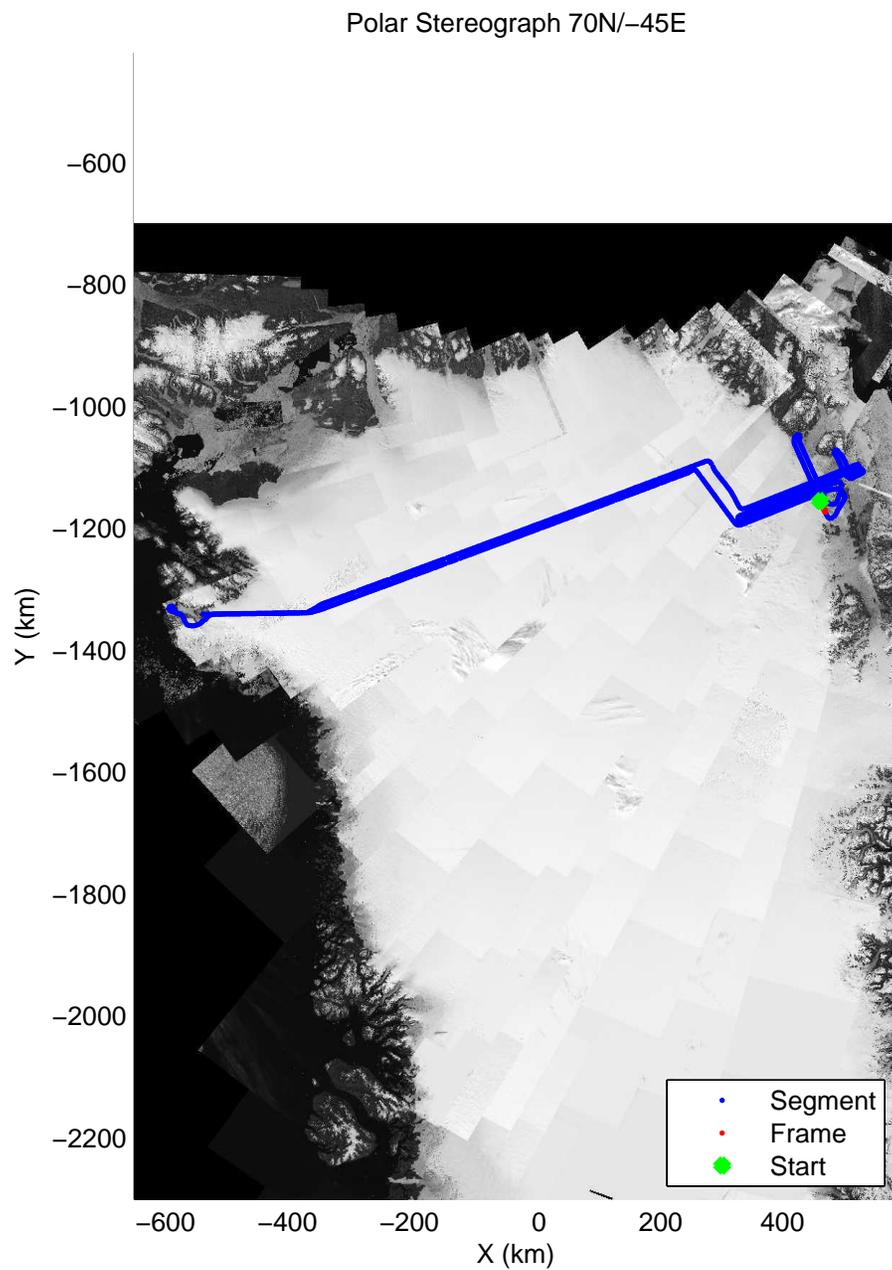

accum 2011_Greenland_P3: "NEIS 04" 20110502_01_108: 15:30:31.6 to 15:32:46.0 GPS






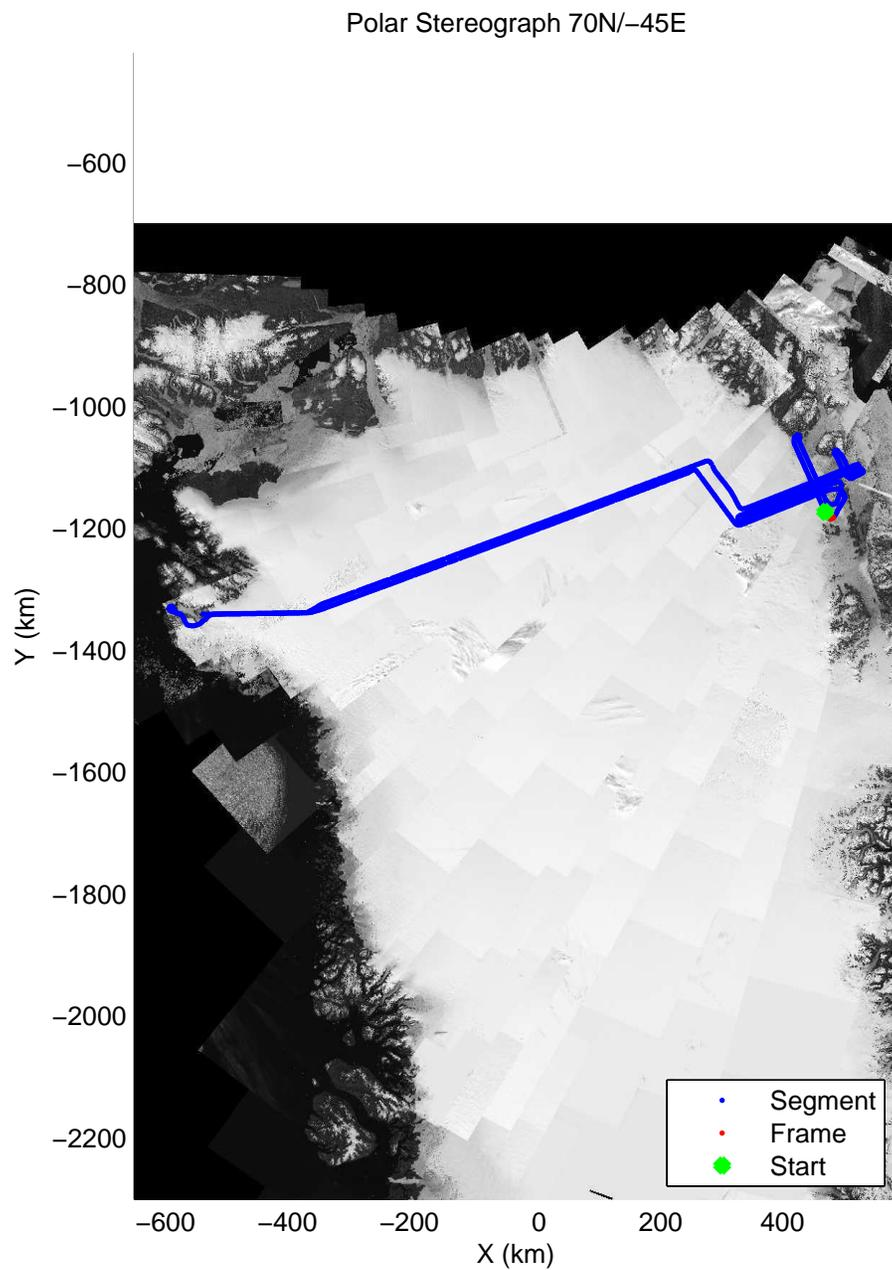
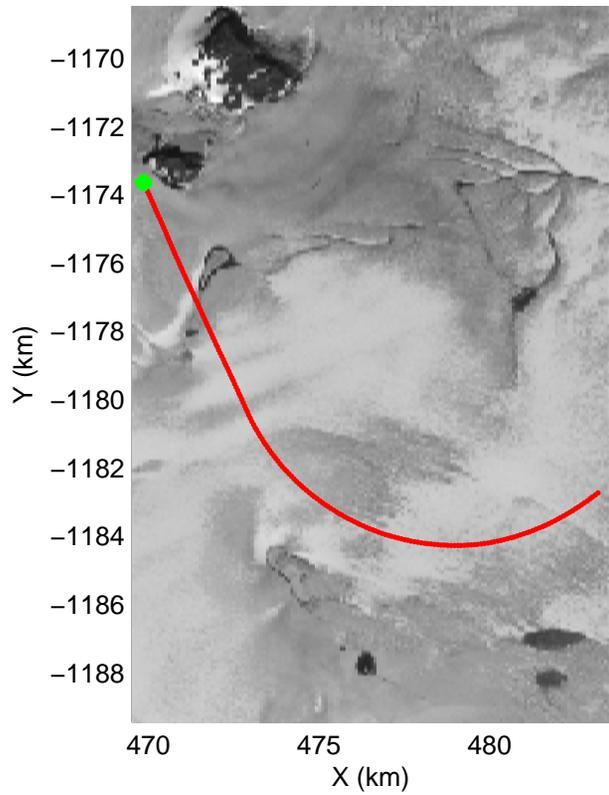
accum 2011_Greenland_P3: "NEIS 04" 20110502_01_109: 15:32:46.3 to 15:35:01.7 GPS






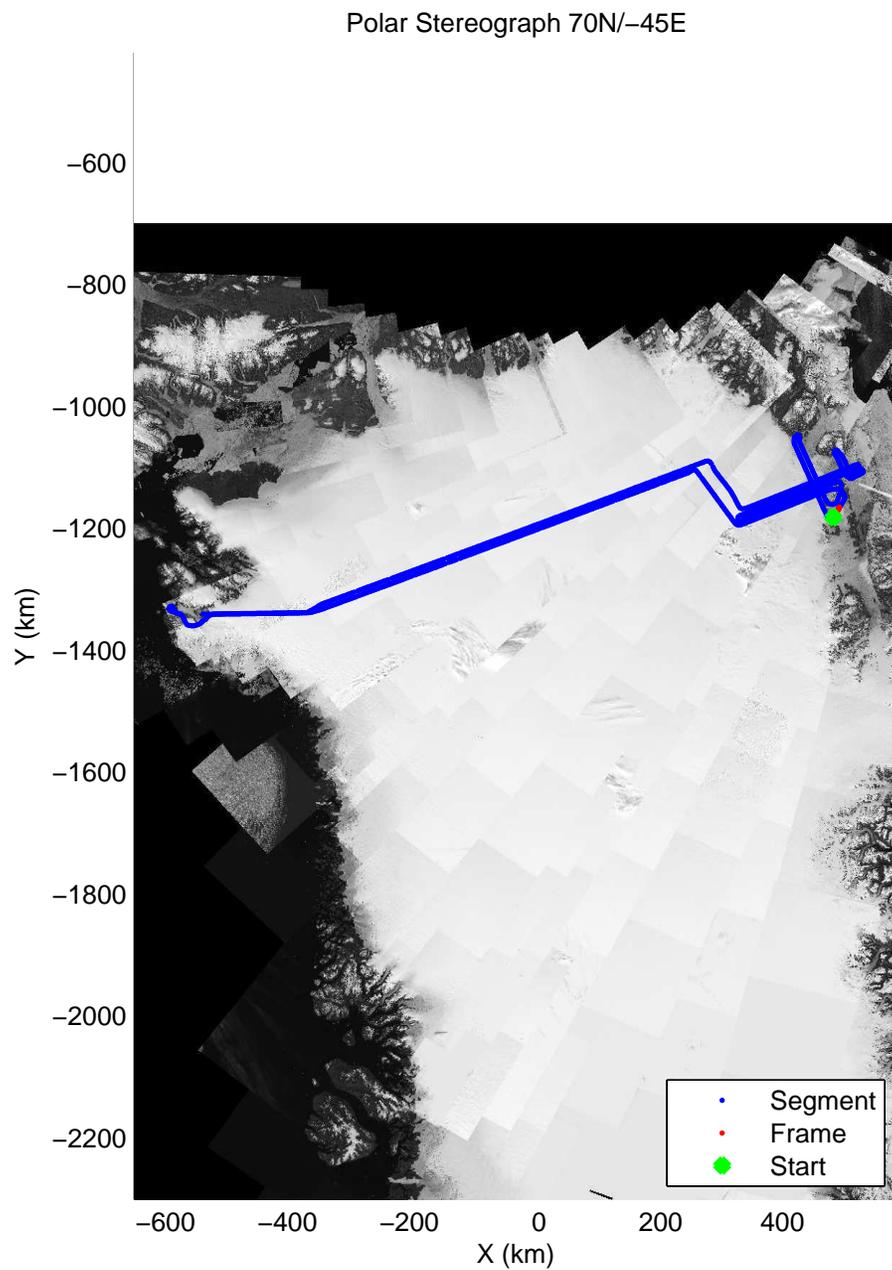

accum 2011_Greenland_P3: "NEIS 04" 20110502_01_110: 15:35:02.0 to 15:37:32.2 GPS






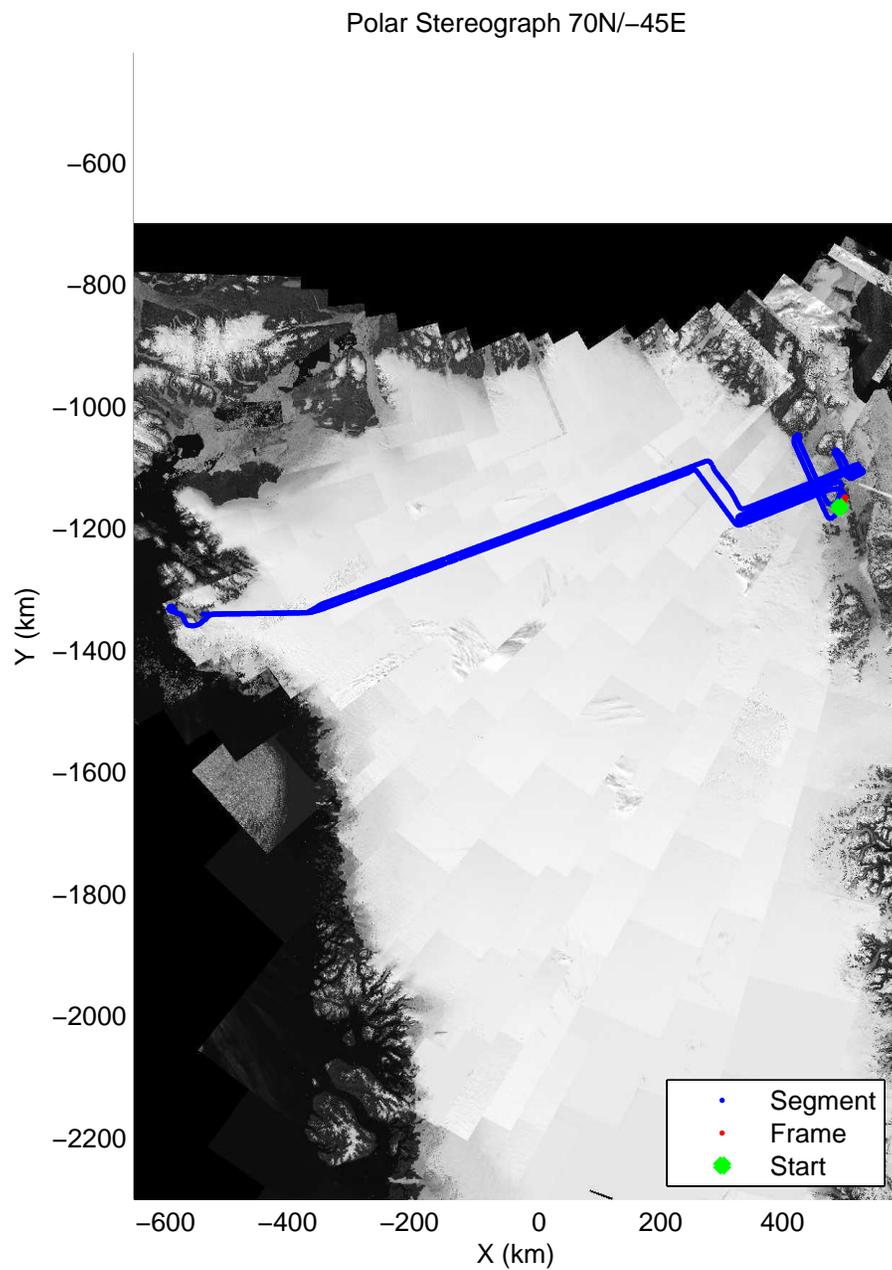

accum 2011_Greenland_P3: "NEIS 04" 20110502_01_111: 15:37:32.4 to 15:40:00.4 GPS






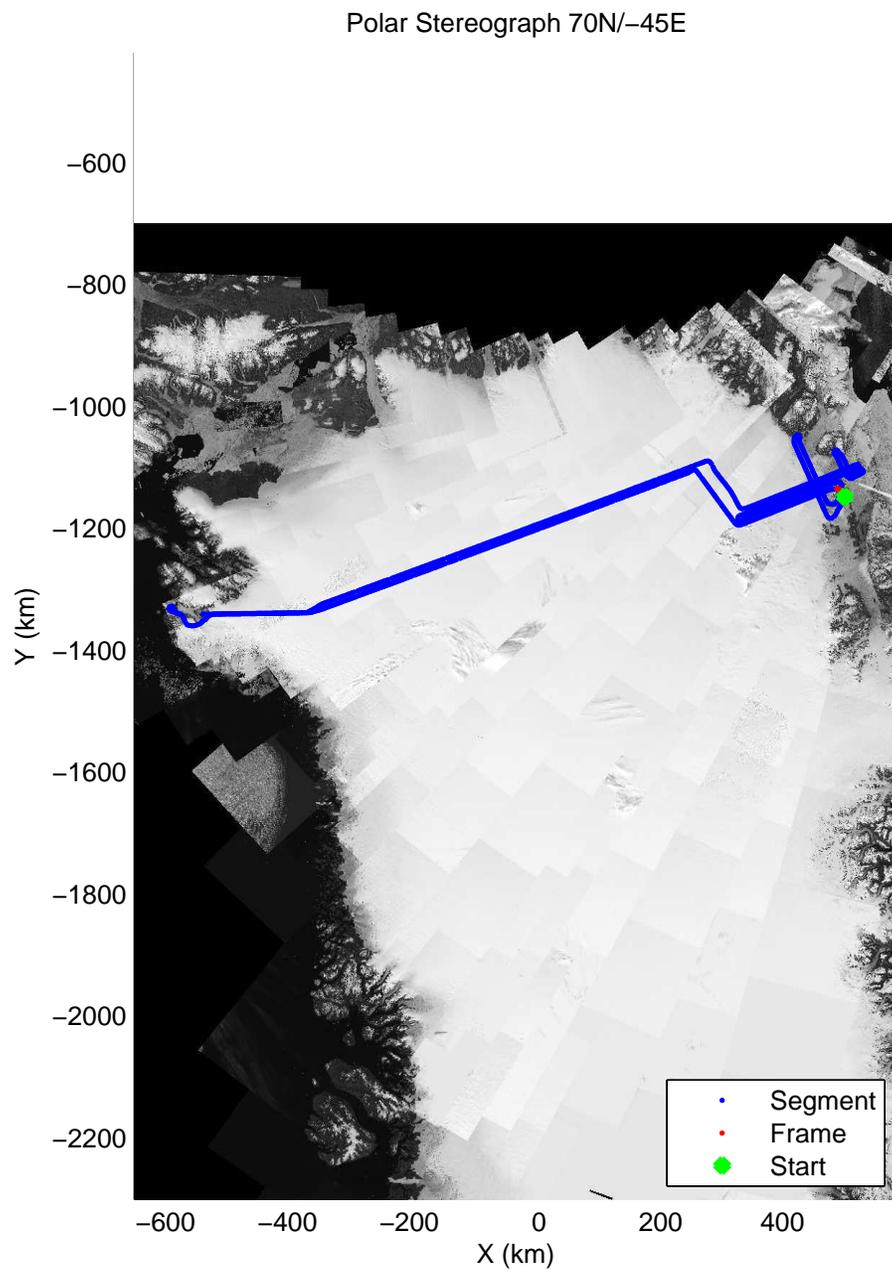
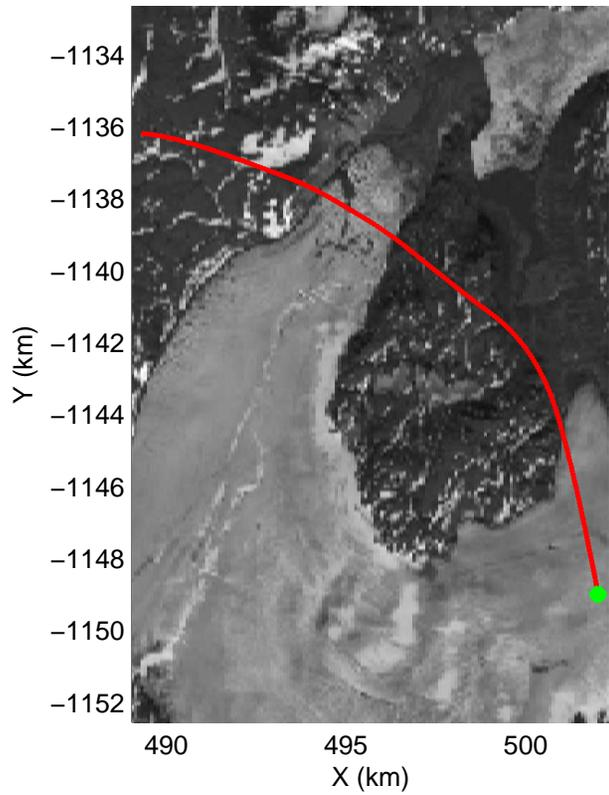

accum 2011_Greenland_P3: "NEIS 04" 20110502_01_112: 15:40:00.6 to 15:42:32.7 GPS






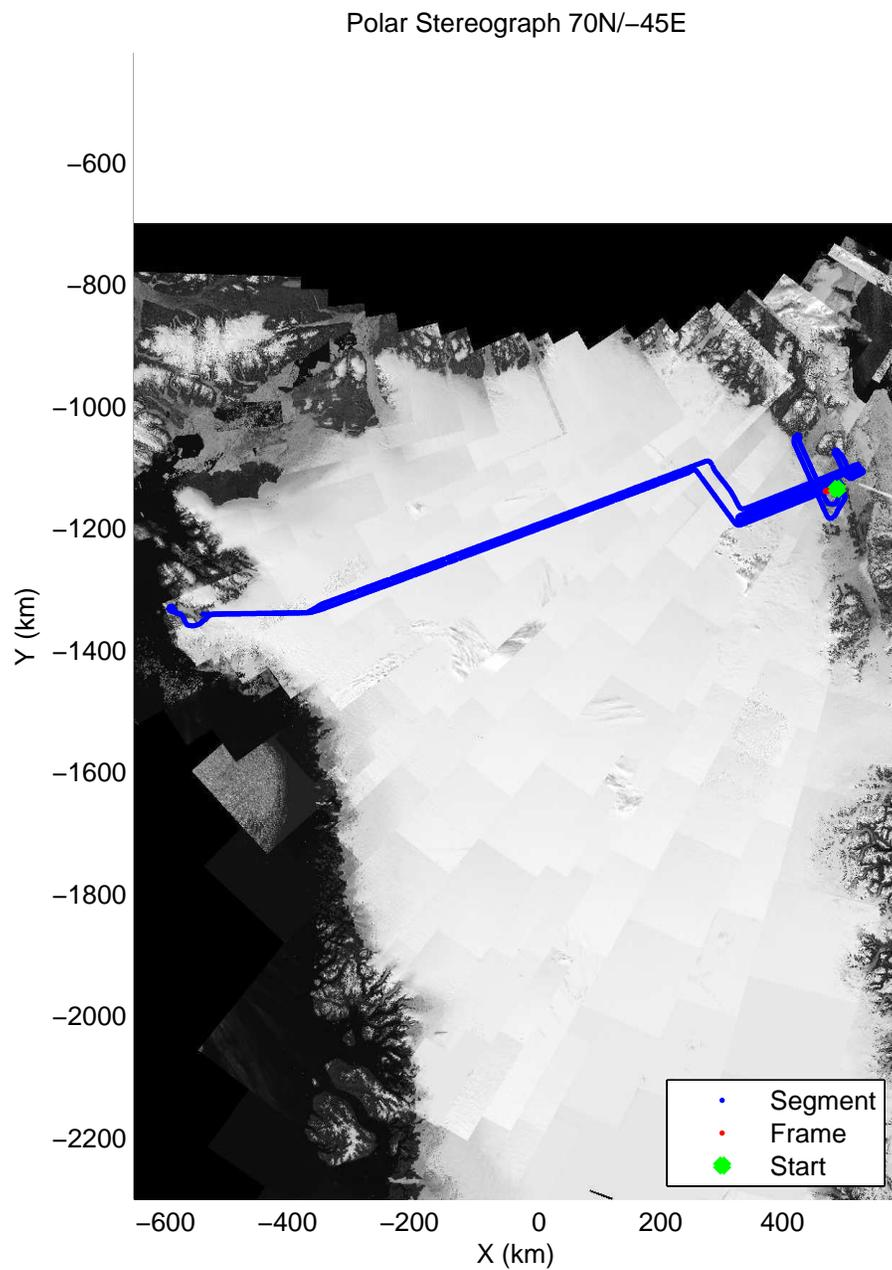
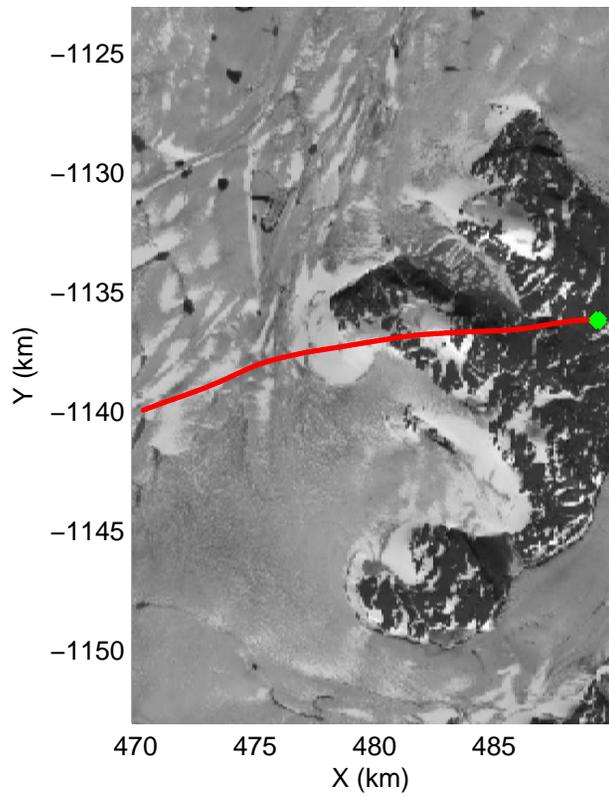
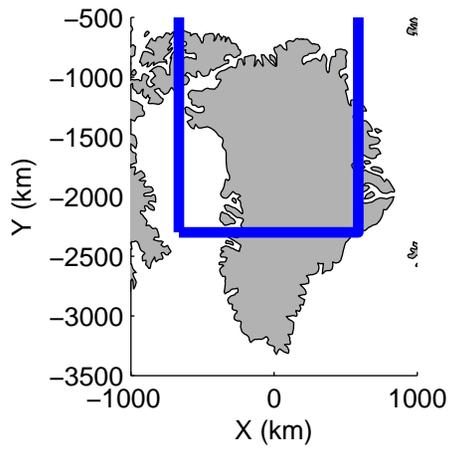
accum 2011_Greenland_P3: "NEIS 04" 20110502_01_113: 15:42:32.9 to 15:45:14.8 GPS






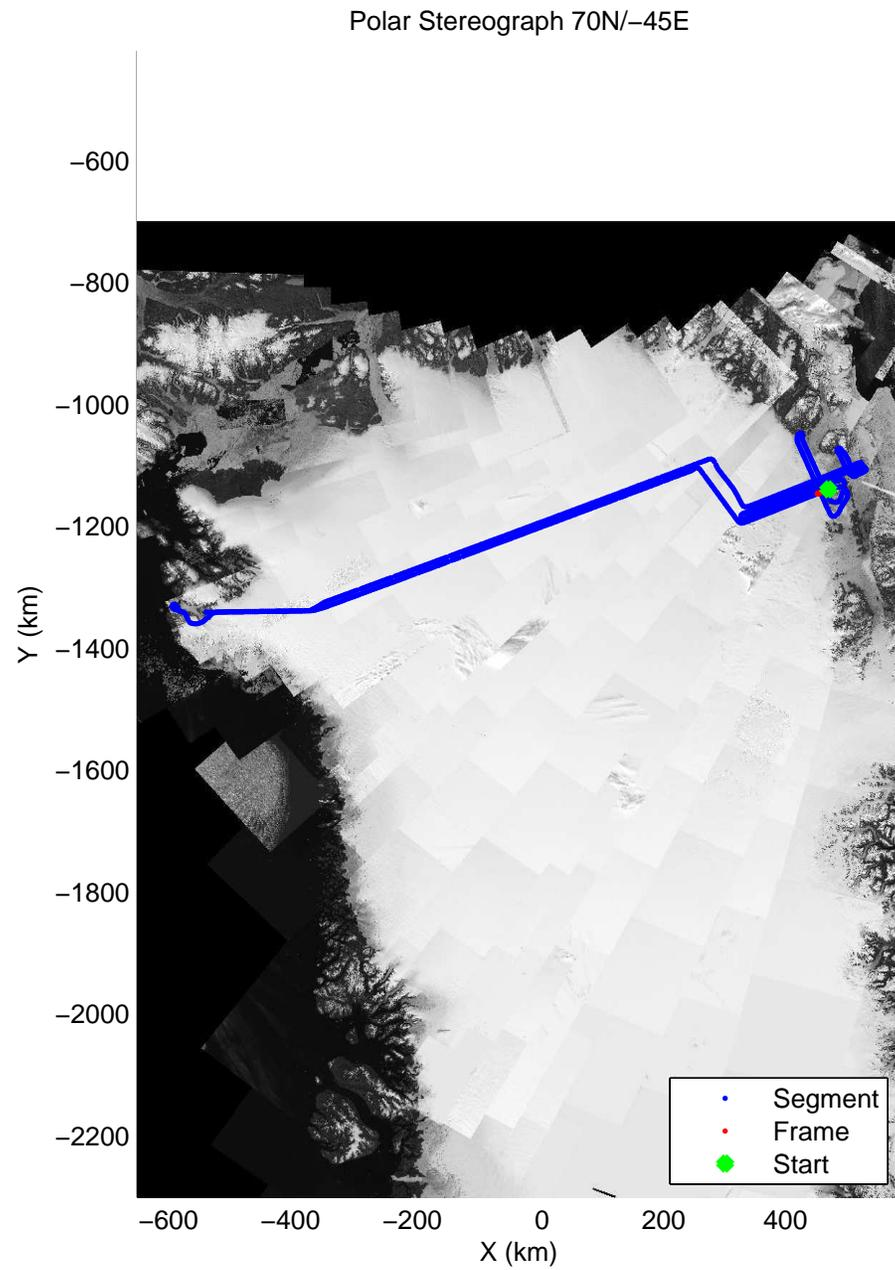

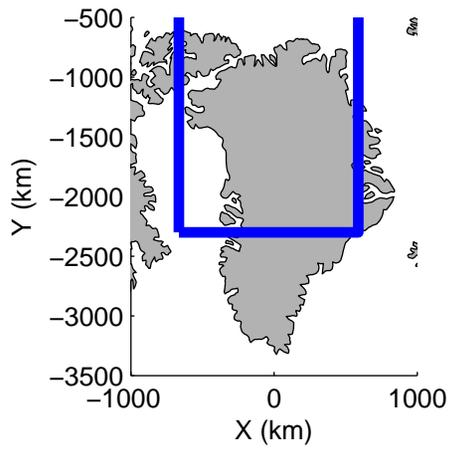
accum 2011_Greenland_P3: "NEIS 04" 20110502_01_114: 15:45:15.0 to 15:48:16.3 GPS






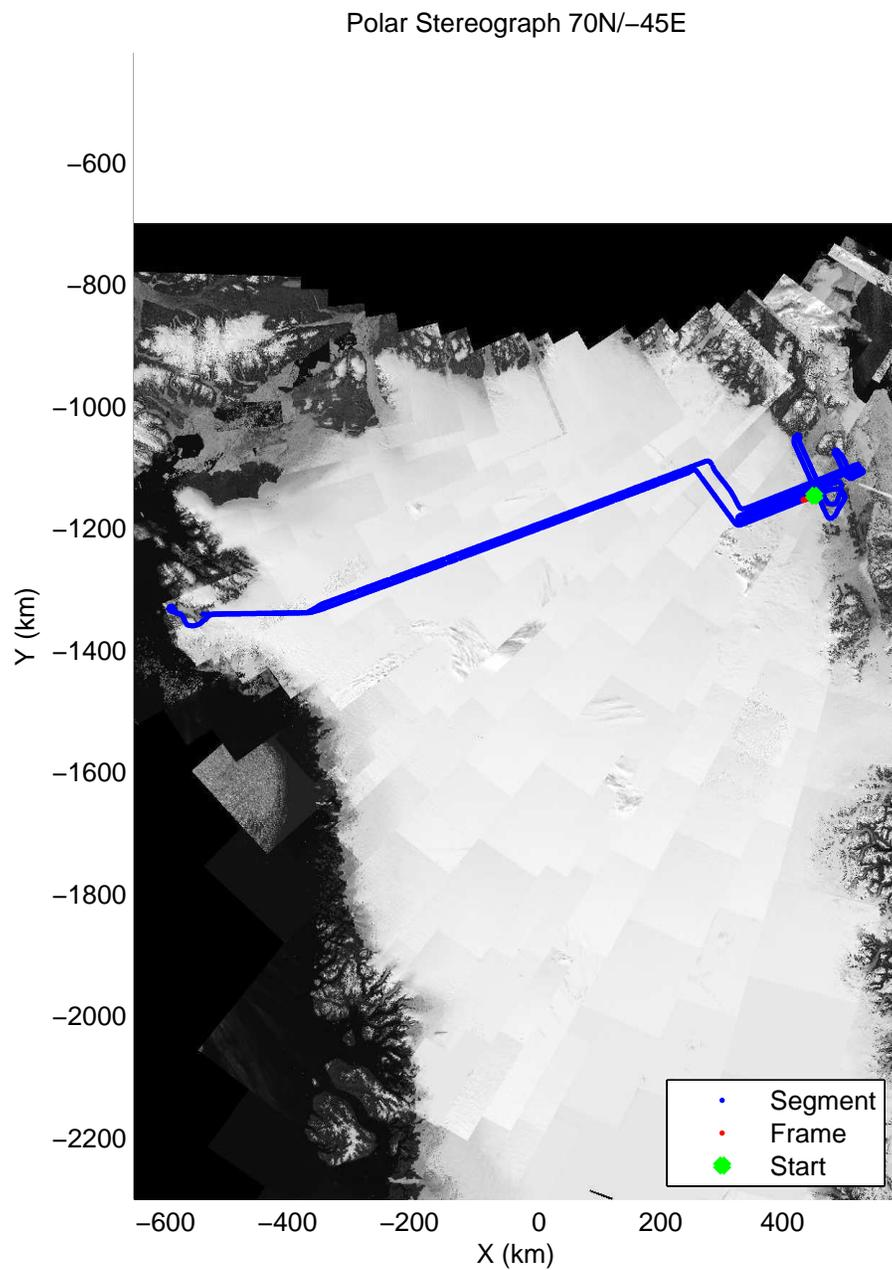
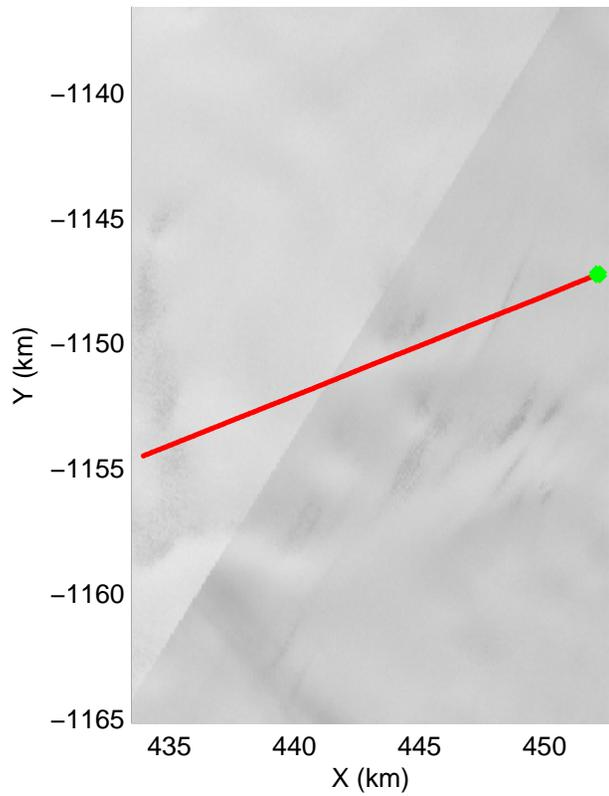
accum 2011_Greenland_P3: "NEIS 04" 20110502_01_115: 15:48:16.4 to 15:51:07.4 GPS






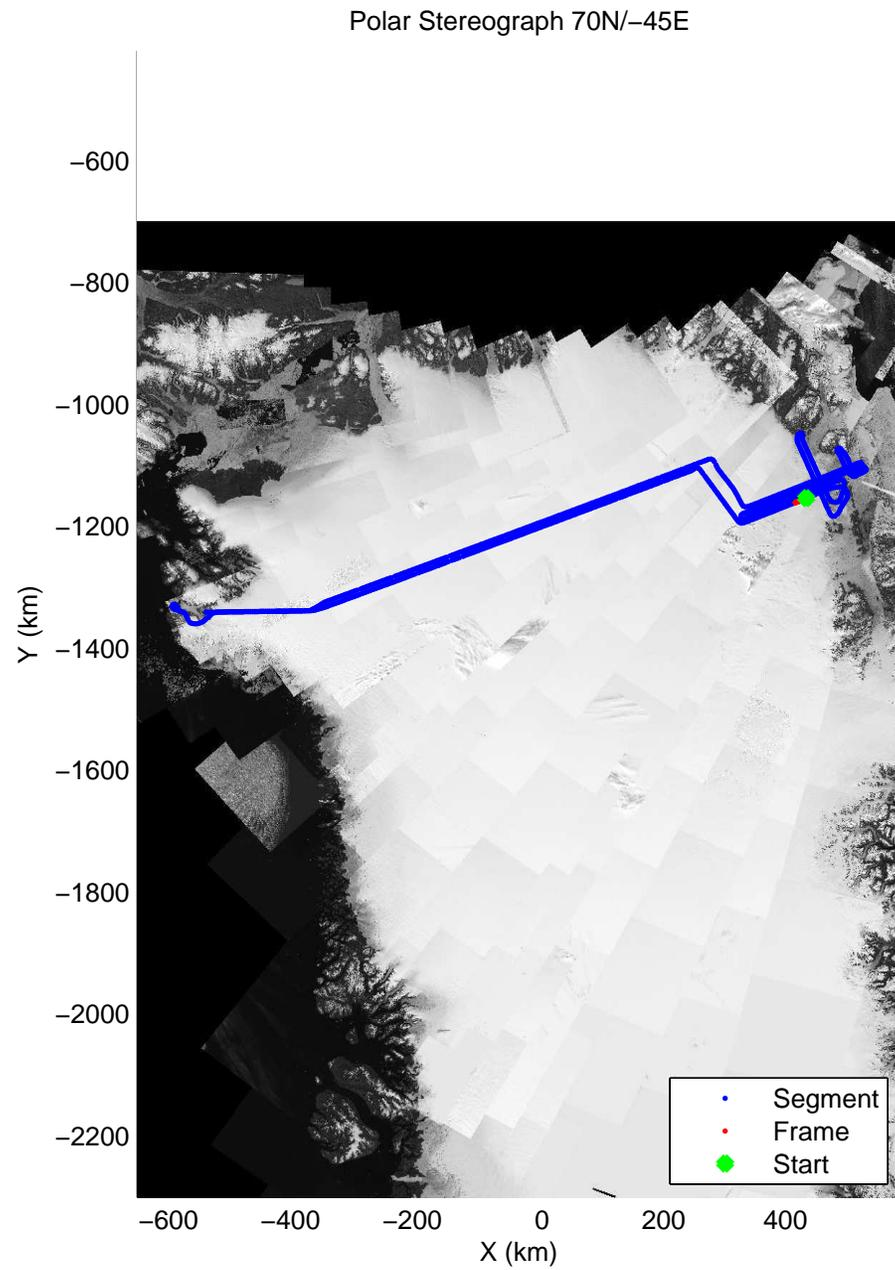
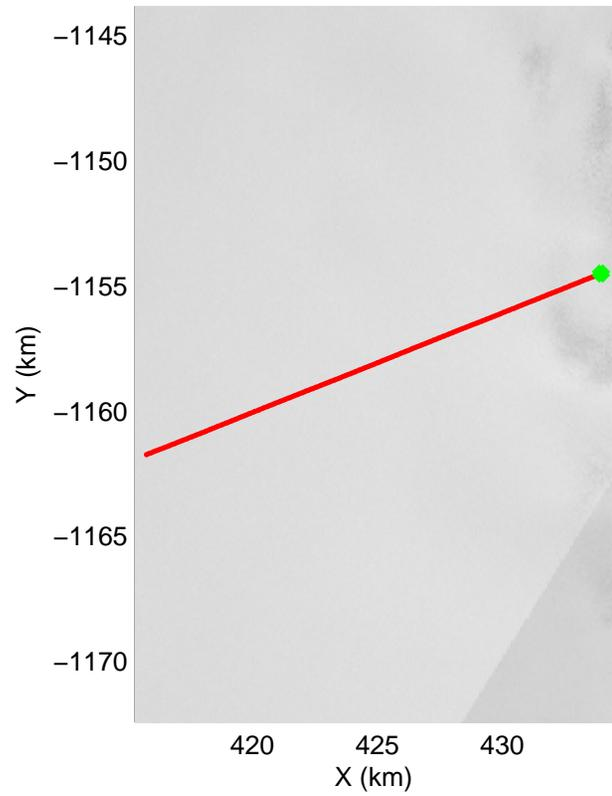

accum 2011_Greenland_P3: "NEIS 04" 20110502_01_116: 15:51:07.6 to 15:53:40.5 GPS






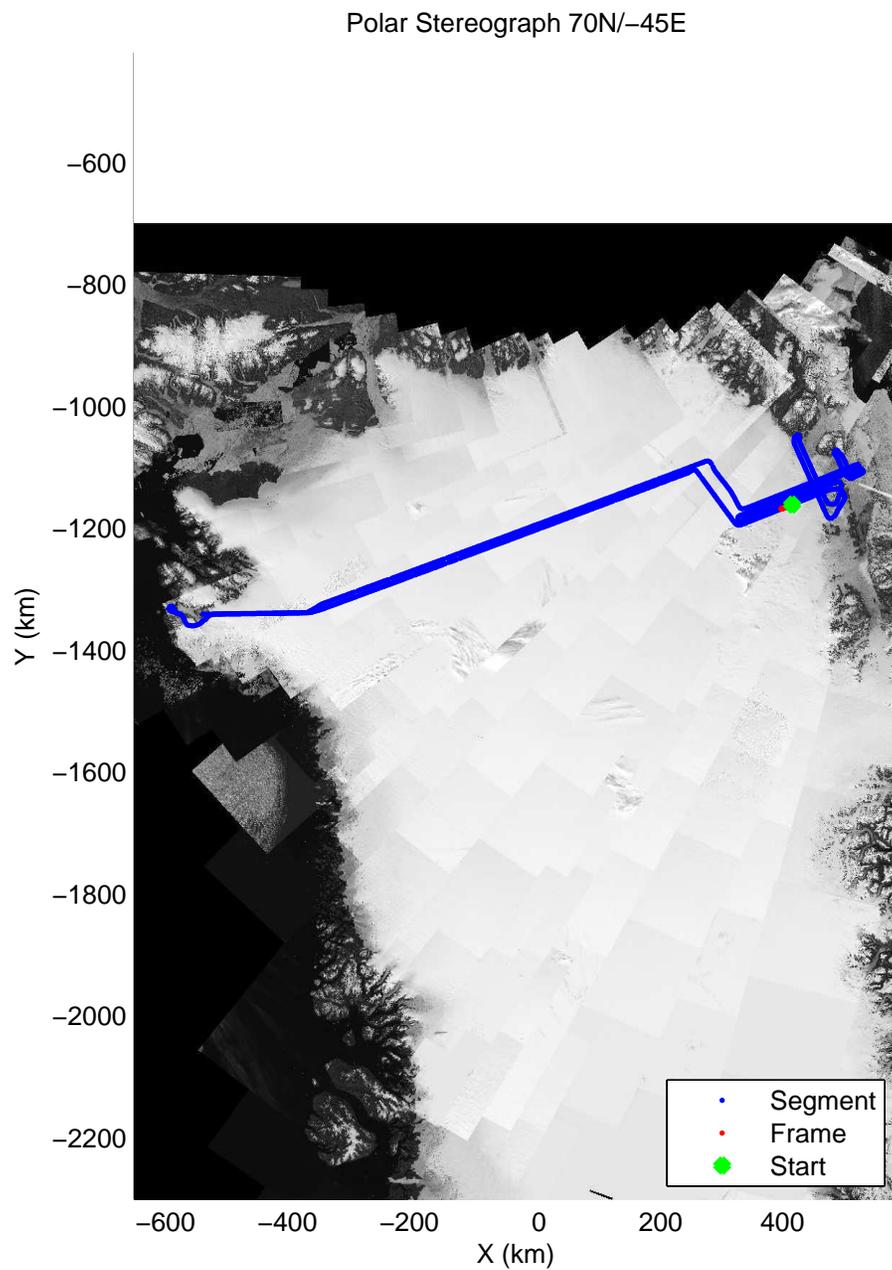
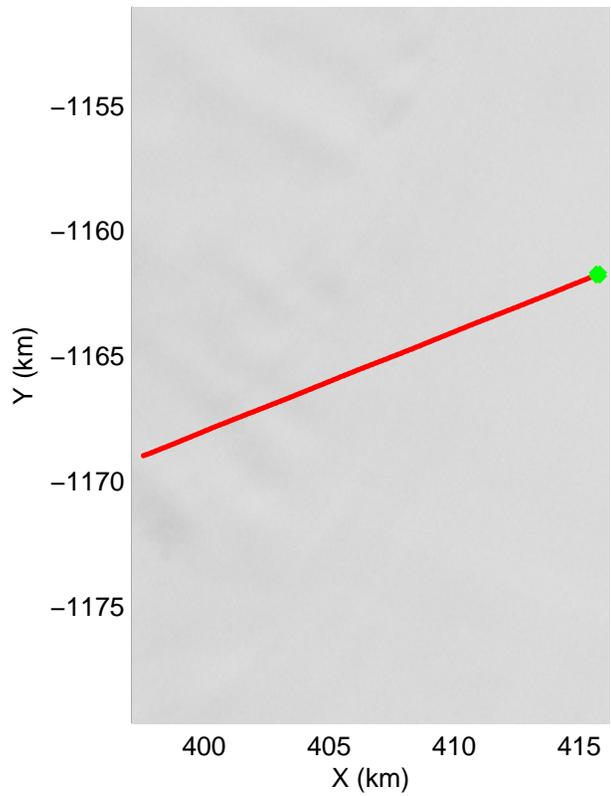
accum 2011_Greenland_P3: "NEIS 04" 20110502_01_117: 15:53:40.7 to 15:56:03.7 GPS







accum 2011_Greenland_P3: "NEIS 04" 20110502_01_118: 15:56:03.8 to 15:58:24.4 GPS



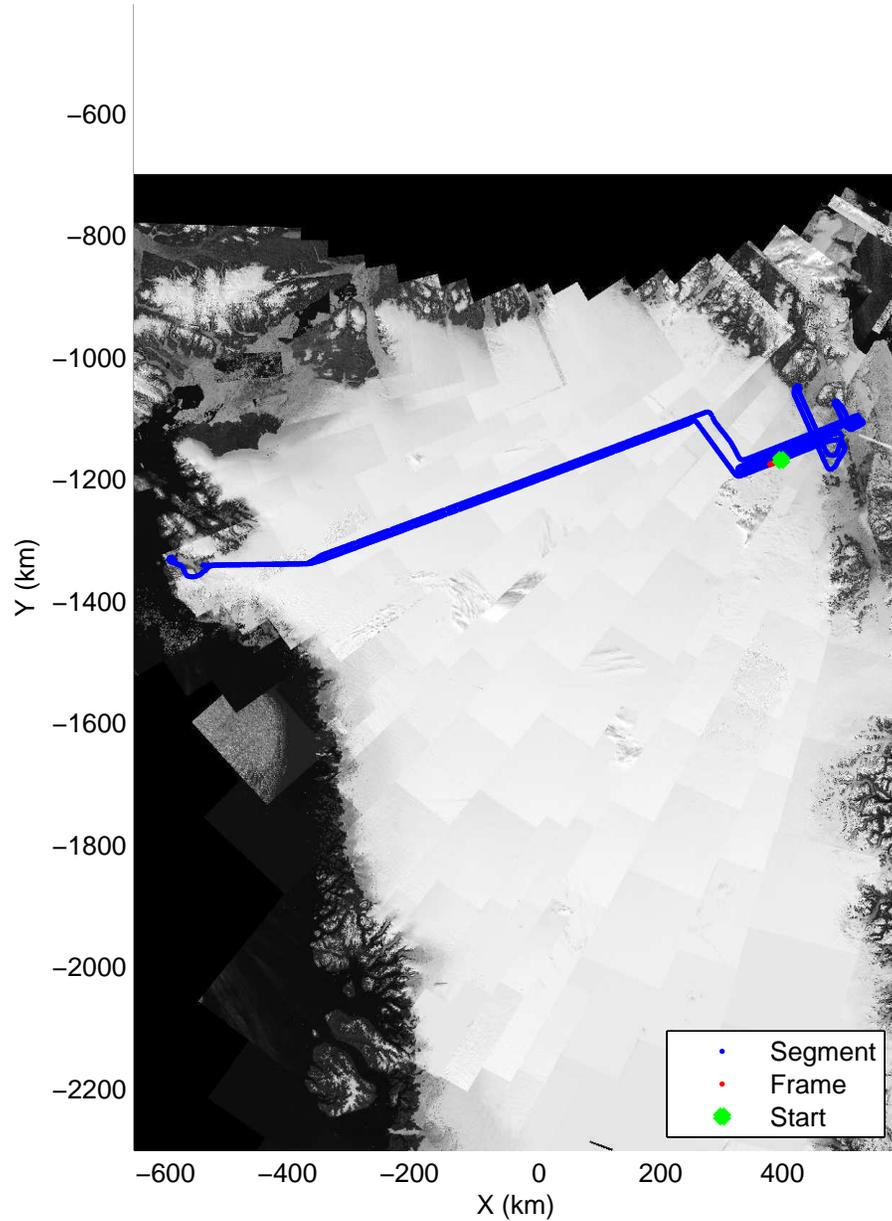


accum 2011_Greenland_P3: "NEIS 04" 20110502_01_119: 15:58:24.5 to 16:00:45.2 GPS




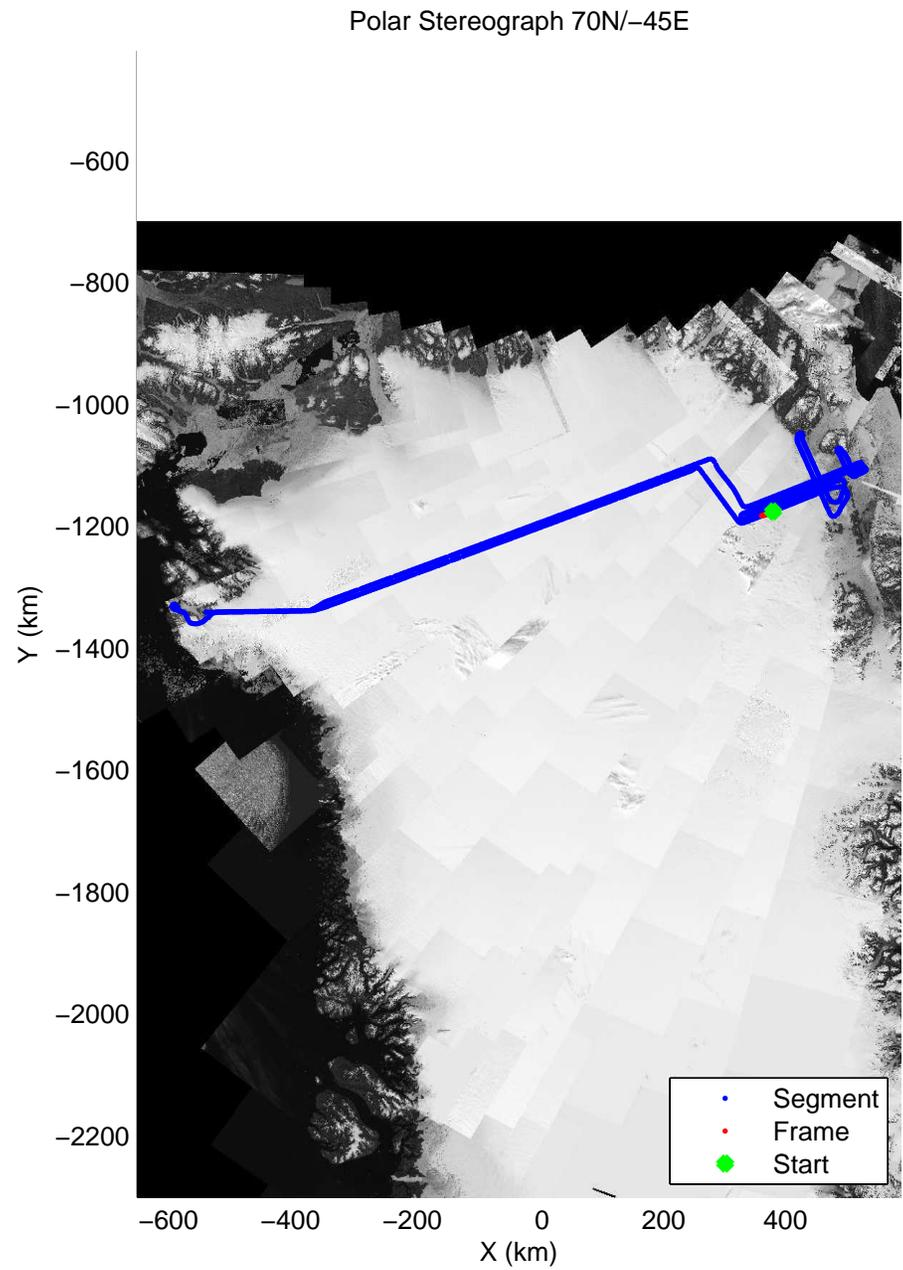




Polar Stereograph 70N/-45E




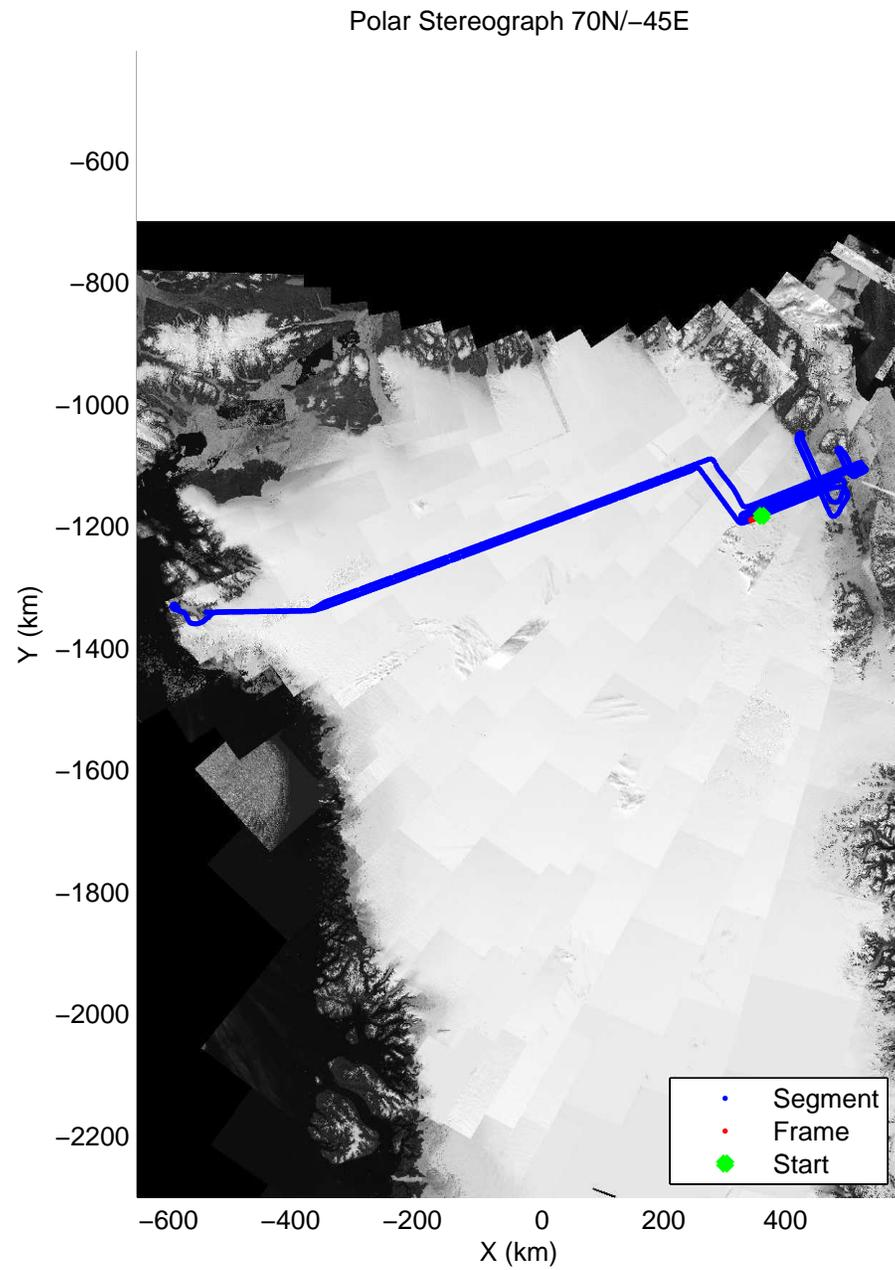


accum 2011_Greenland_P3: "NEIS 04" 20110502_01_120: 16:00:45.3 to 16:03:11.8 GPS





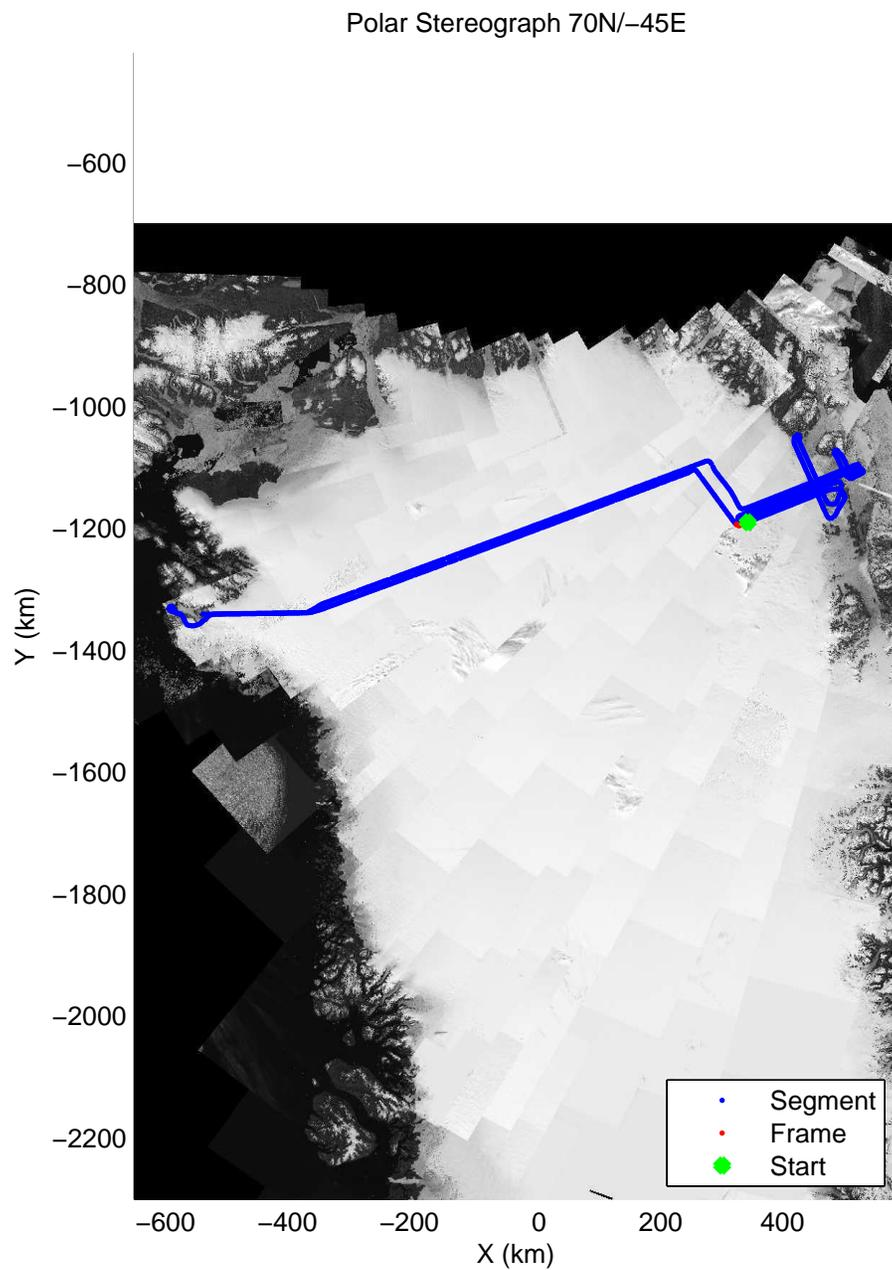
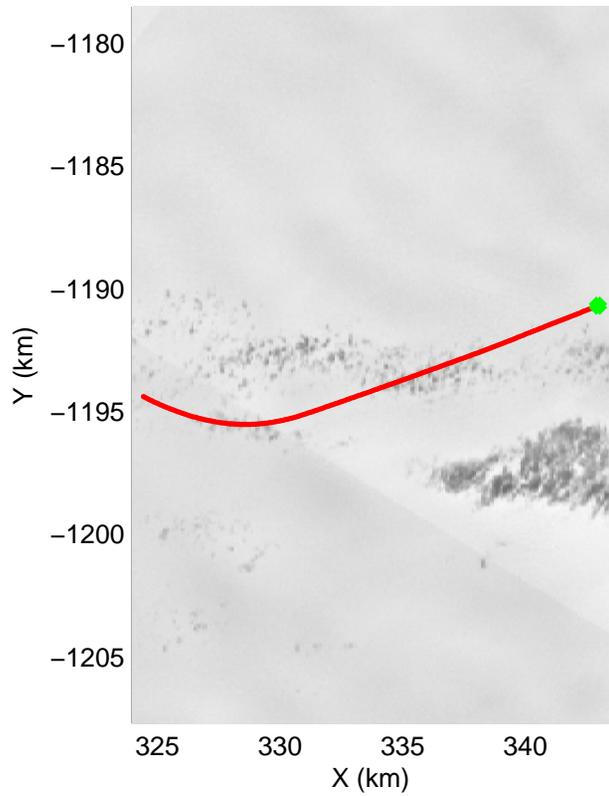
accum 2011_Greenland_P3: "NEIS 04" 20110502_01_121: 16:03:11.9 to 16:05:40.8 GPS






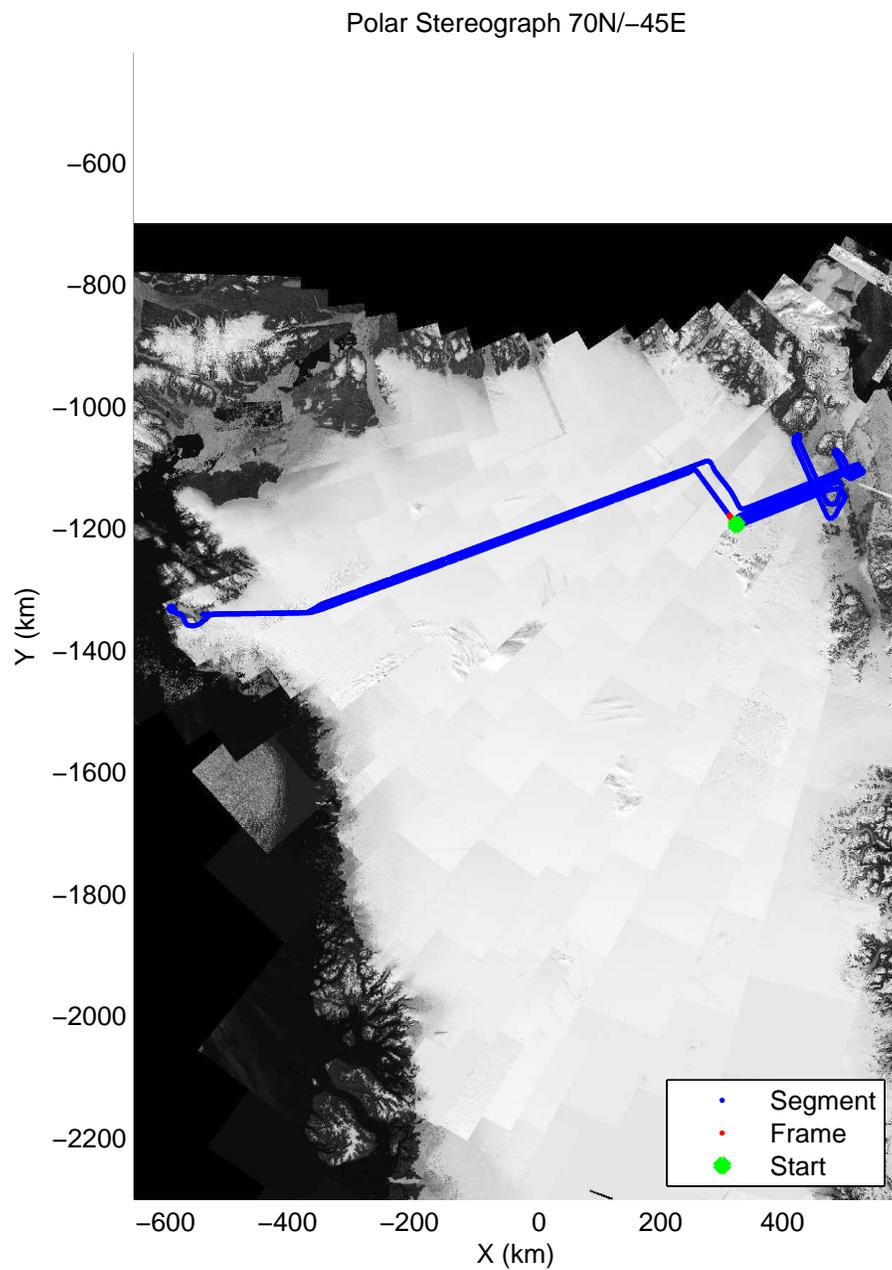
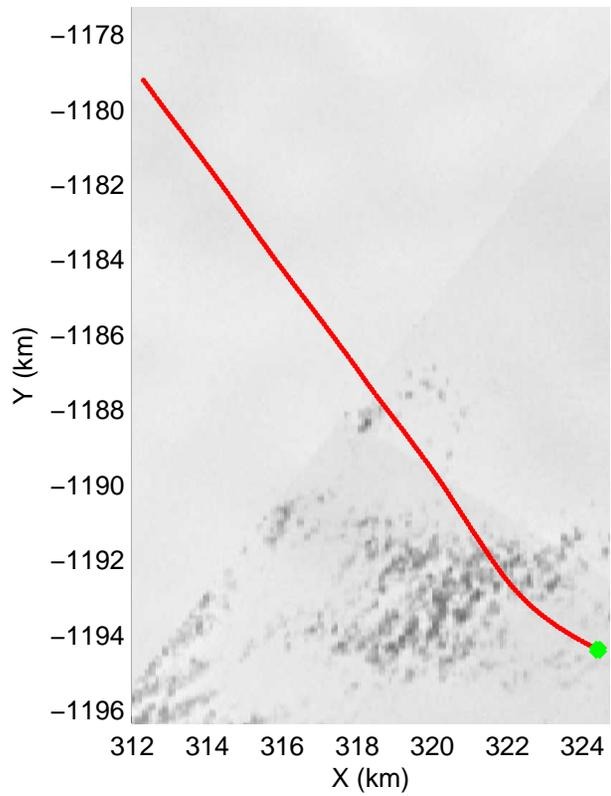
accum 2011_Greenland_P3: "NEIS 04" 20110502_01_122: 16:05:41.0 to 16:08:12.7 GPS






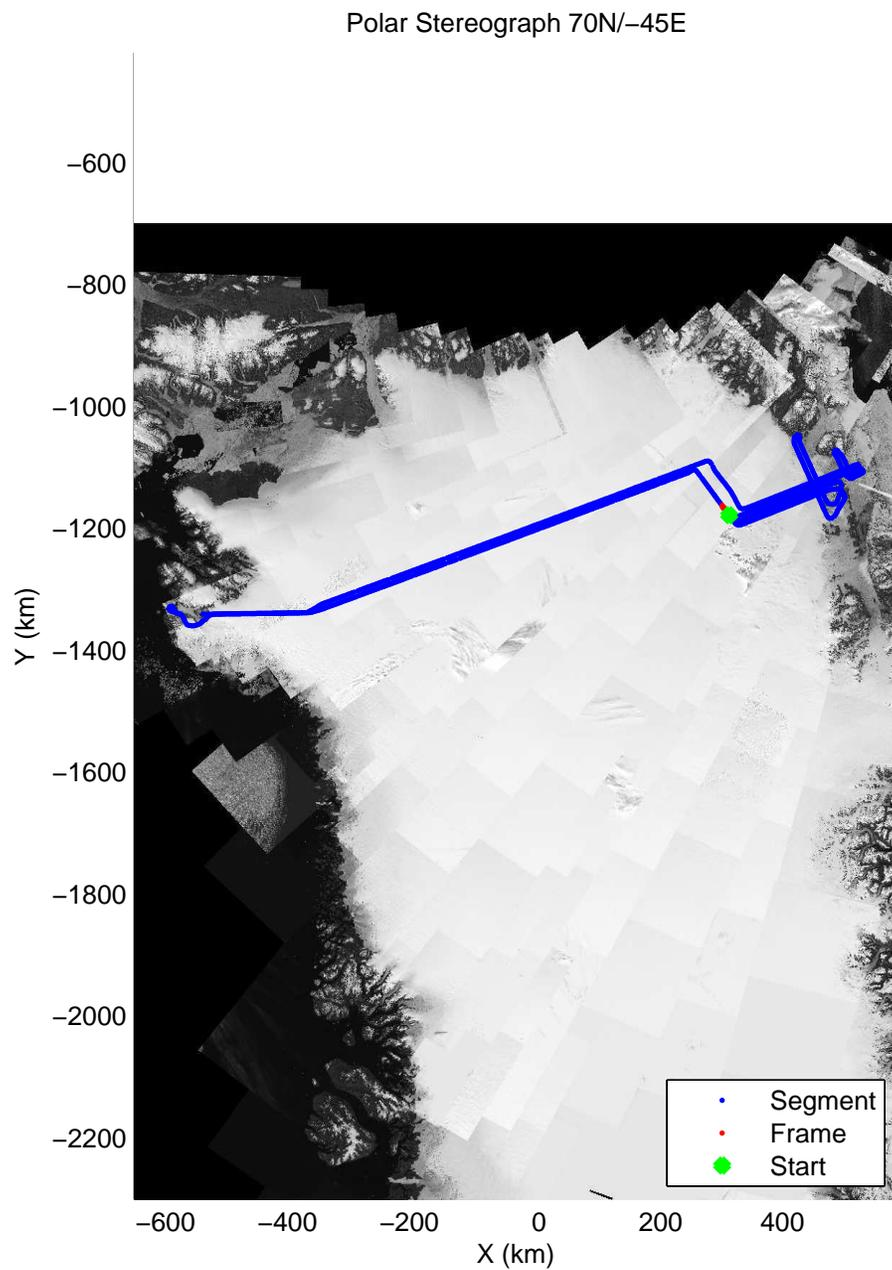
accum 2011_Greenland_P3: "NEIS 04" 20110502_01_123: 16:08:12.9 to 16:10:46.1 GPS






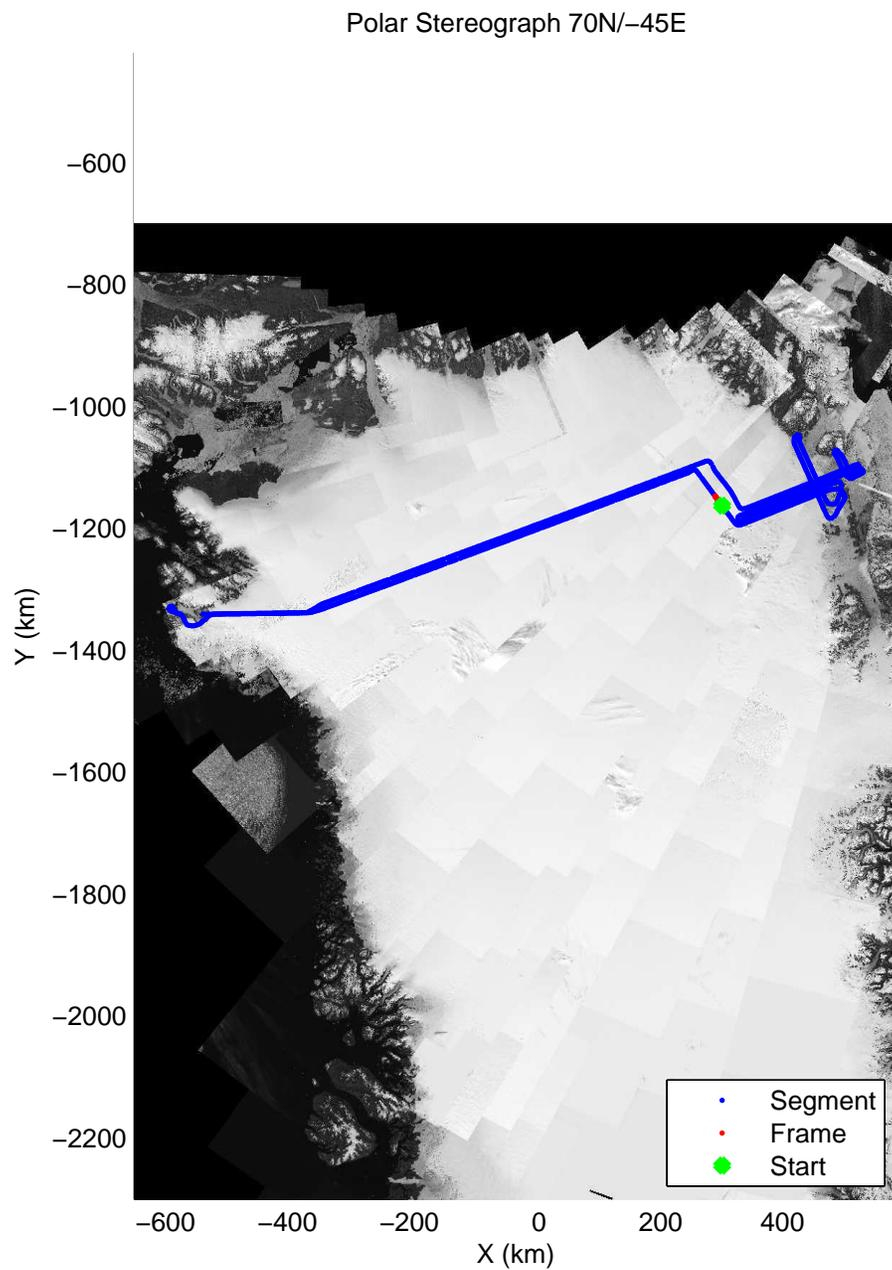
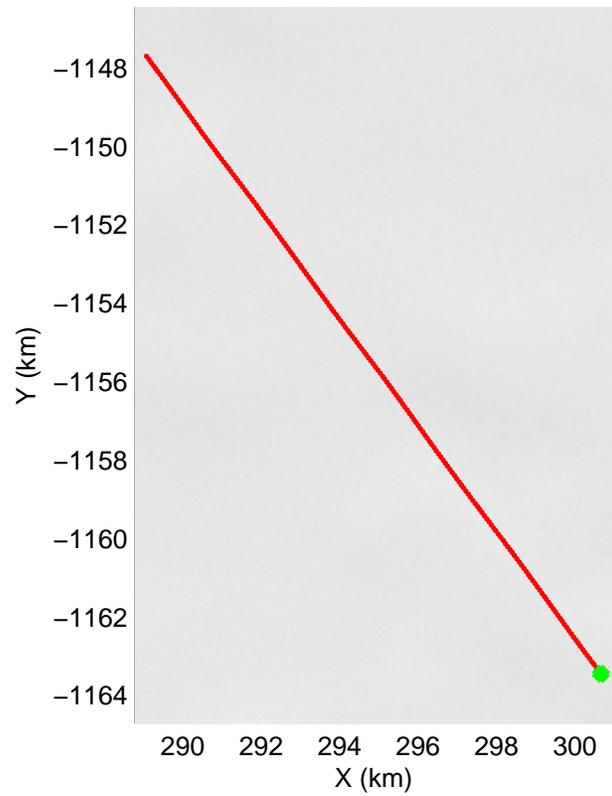
accum 2011_Greenland_P3: "NEIS 04" 20110502_01_124: 16:10:46.3 to 16:13:21.4 GPS






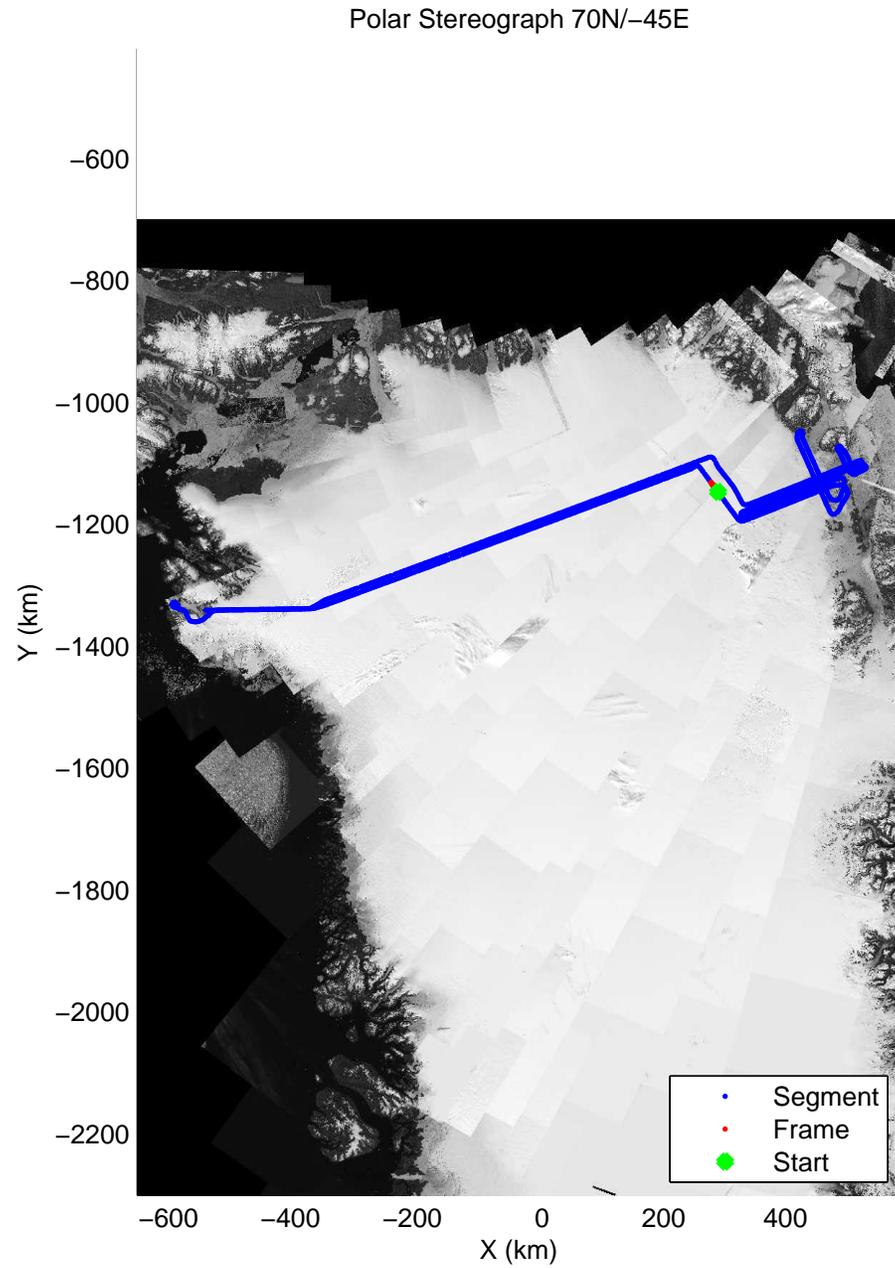

accum 2011_Greenland_P3: "NEIS 04" 20110502_01_125: 16:13:21.7 to 16:15:53.5 GPS






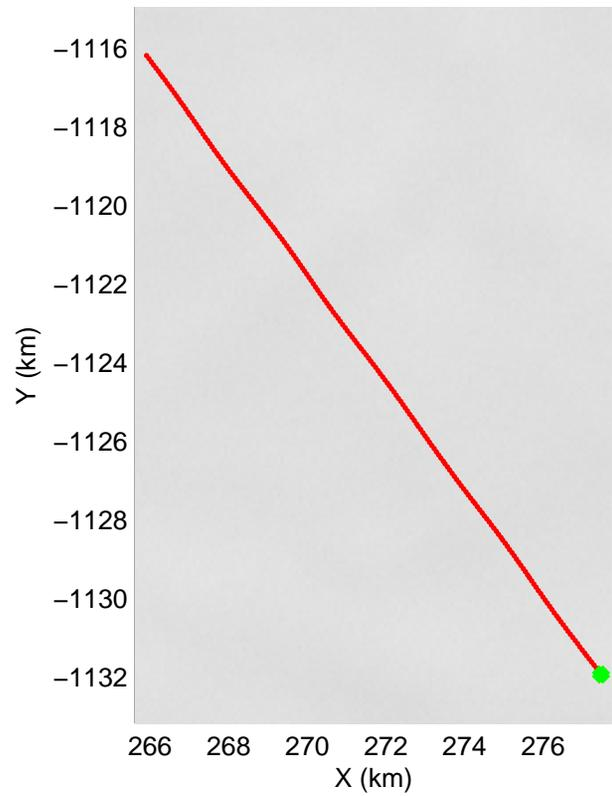
accum 2011_Greenland_P3: "NEIS 04" 20110502_01_126: 16:15:53.6 to 16:18:22.9 GPS



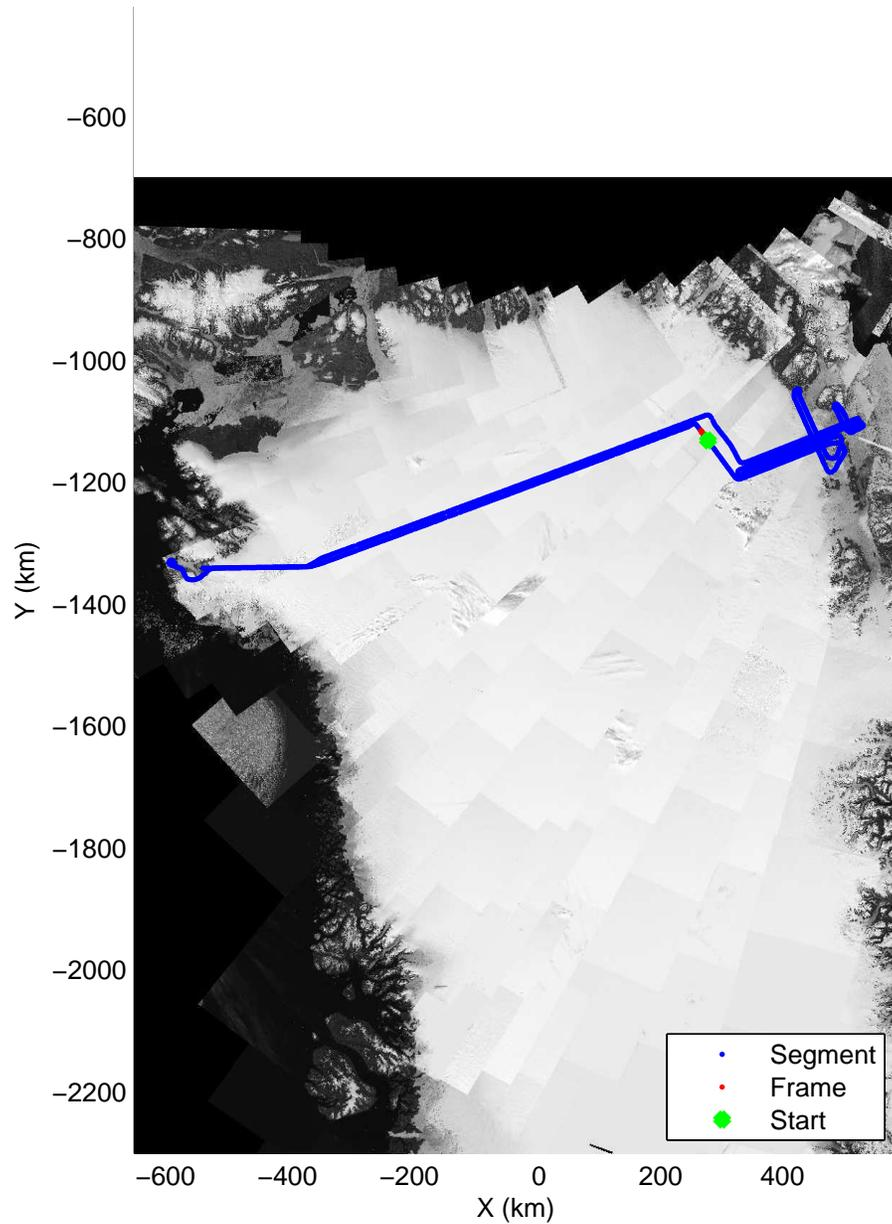


accum 2011_Greenland_P3: "NEIS 04" 20110502_01_127: 16:18:23.0 to 16:20:53.5 GPS




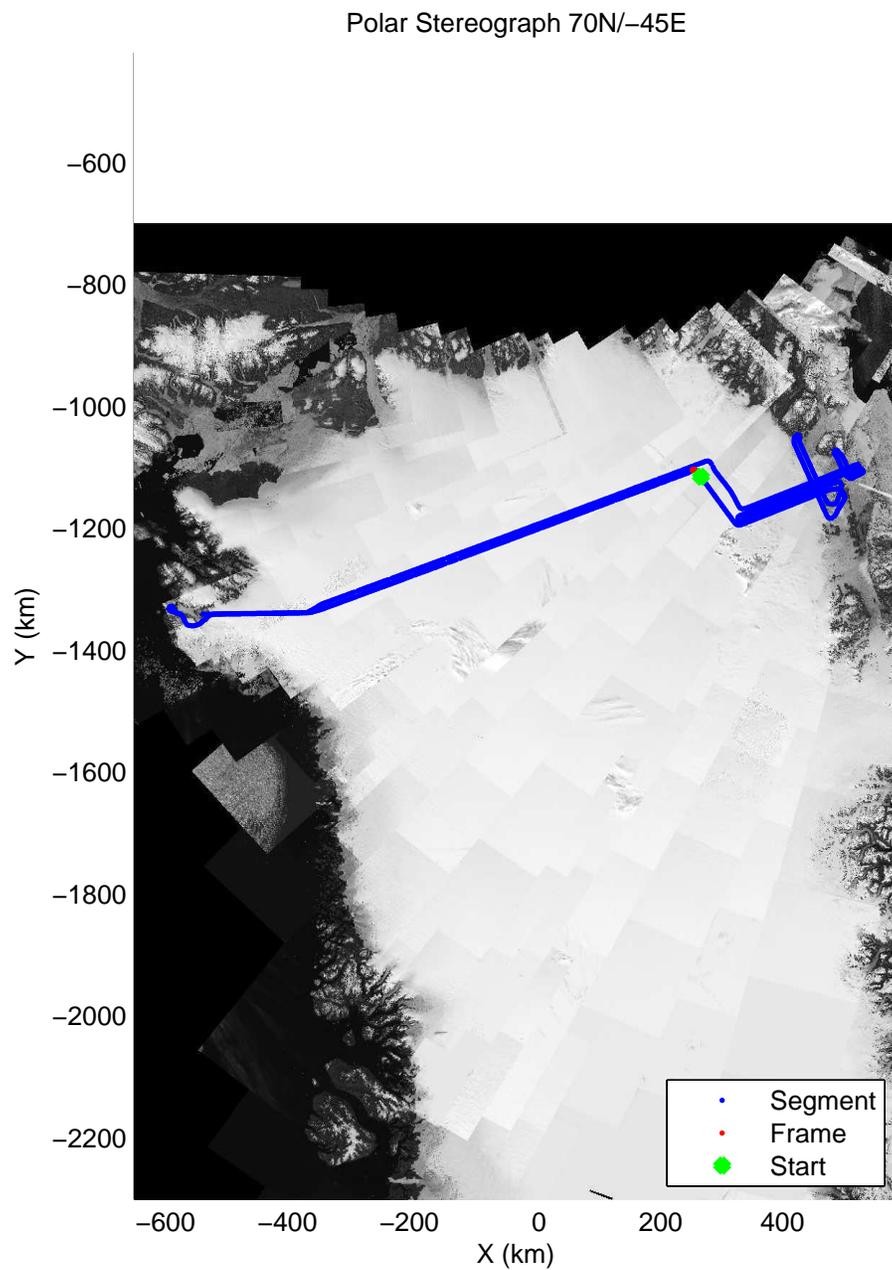
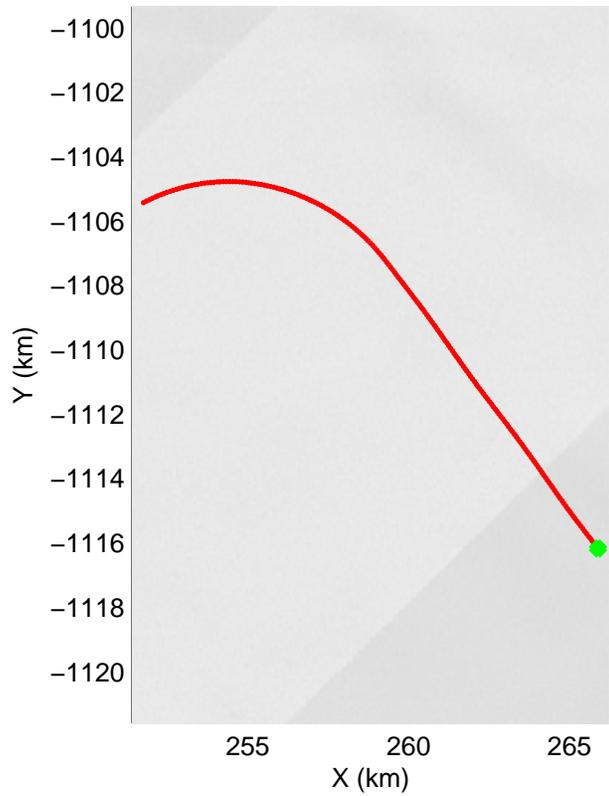


Polar Stereograph 70N/-45E




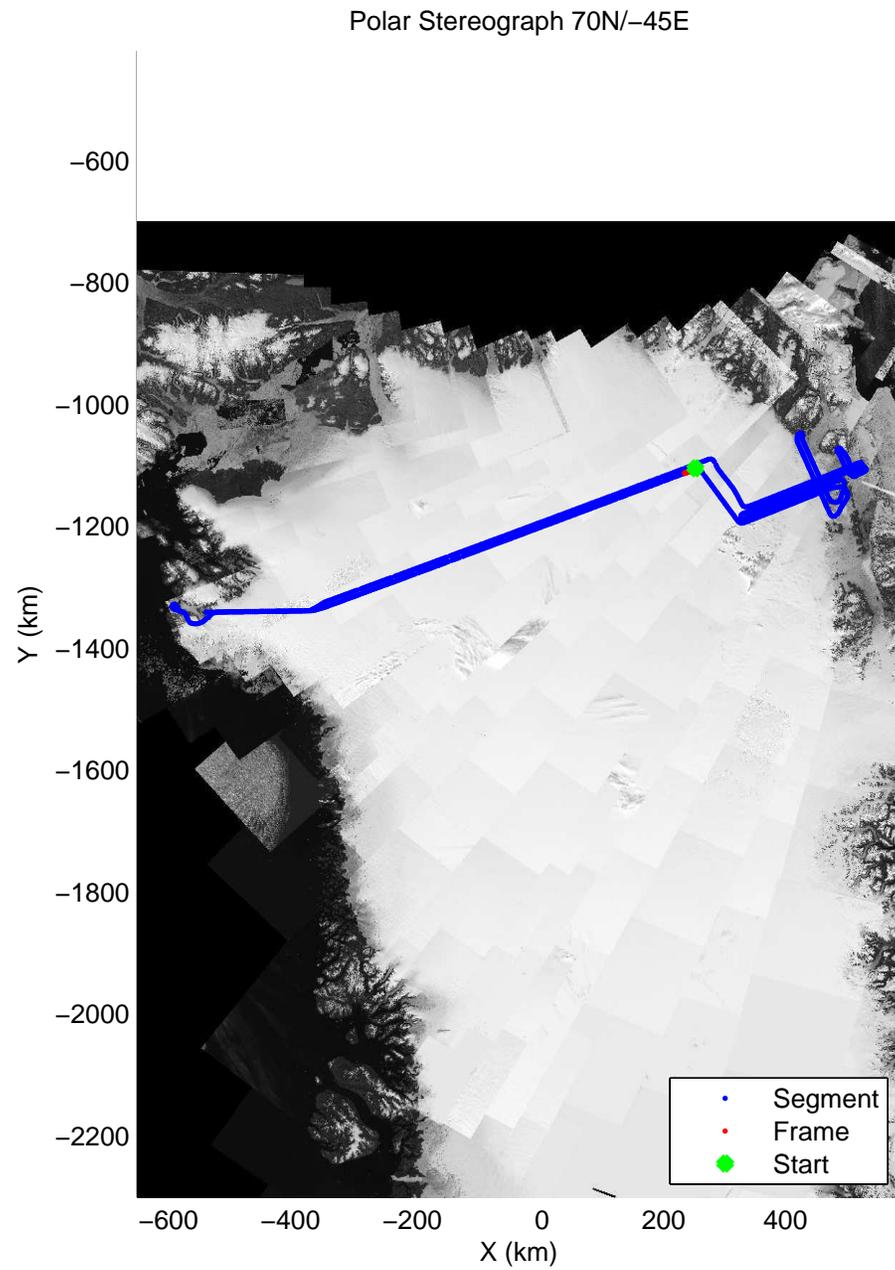
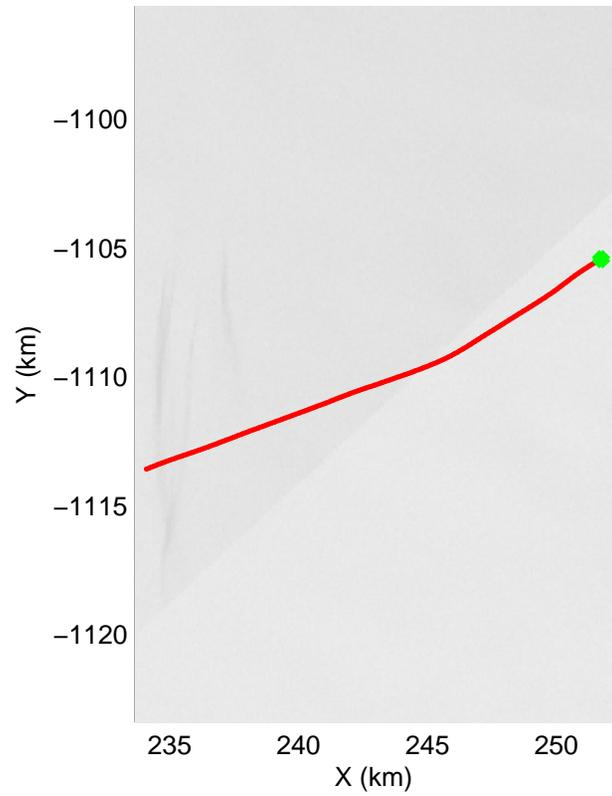

accum 2011_Greenland_P3: "NEIS 04" 20110502_01_128: 16:20:53.6 to 16:23:24.4 GPS






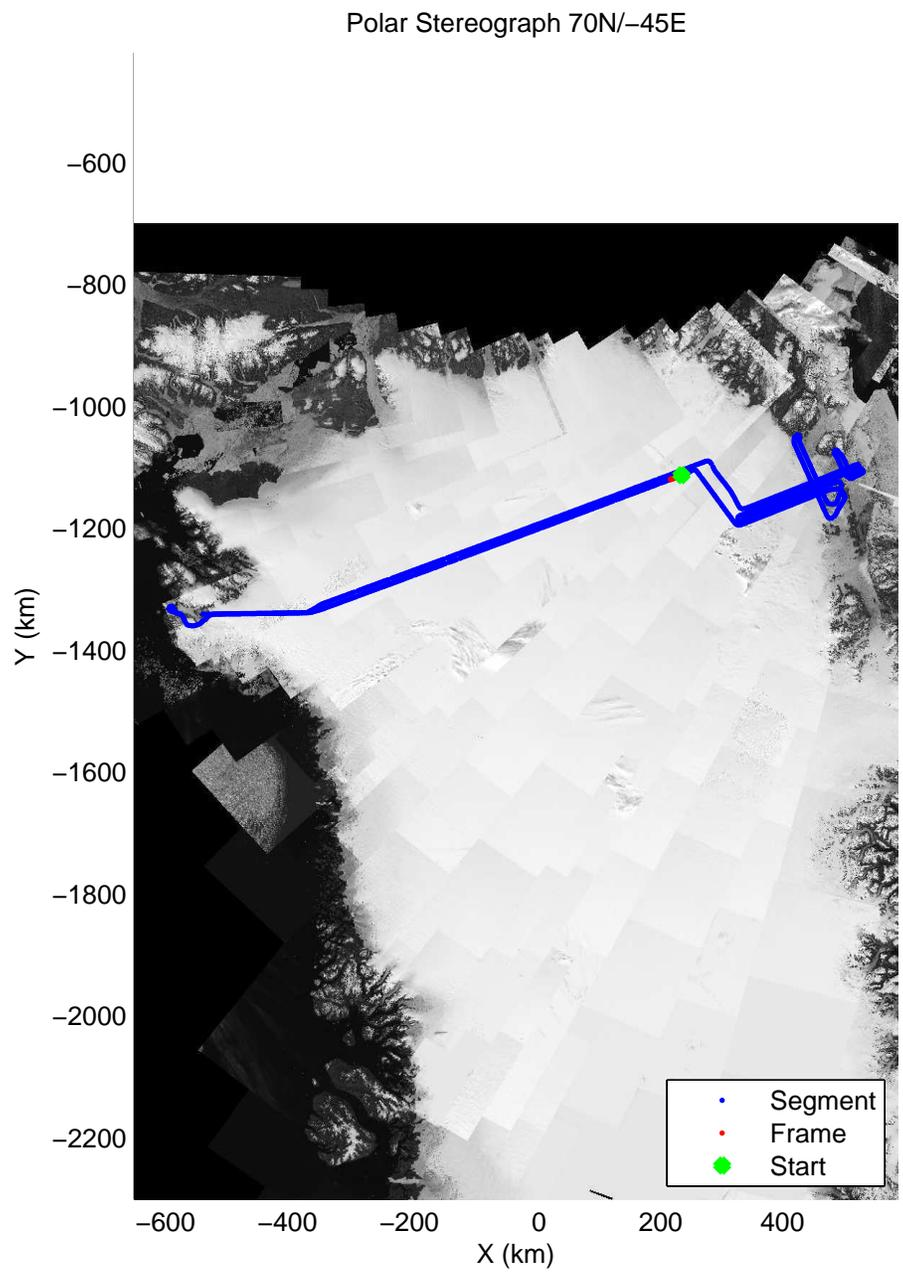
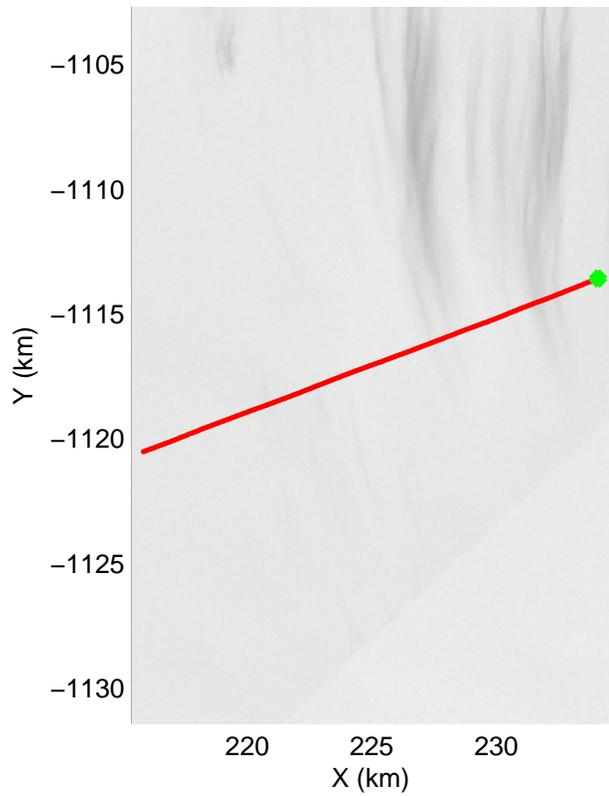

accum 2011_Greenland_P3: "NEIS 04" 20110502_01_129: 16:23:24.7 to 16:25:55.0 GPS






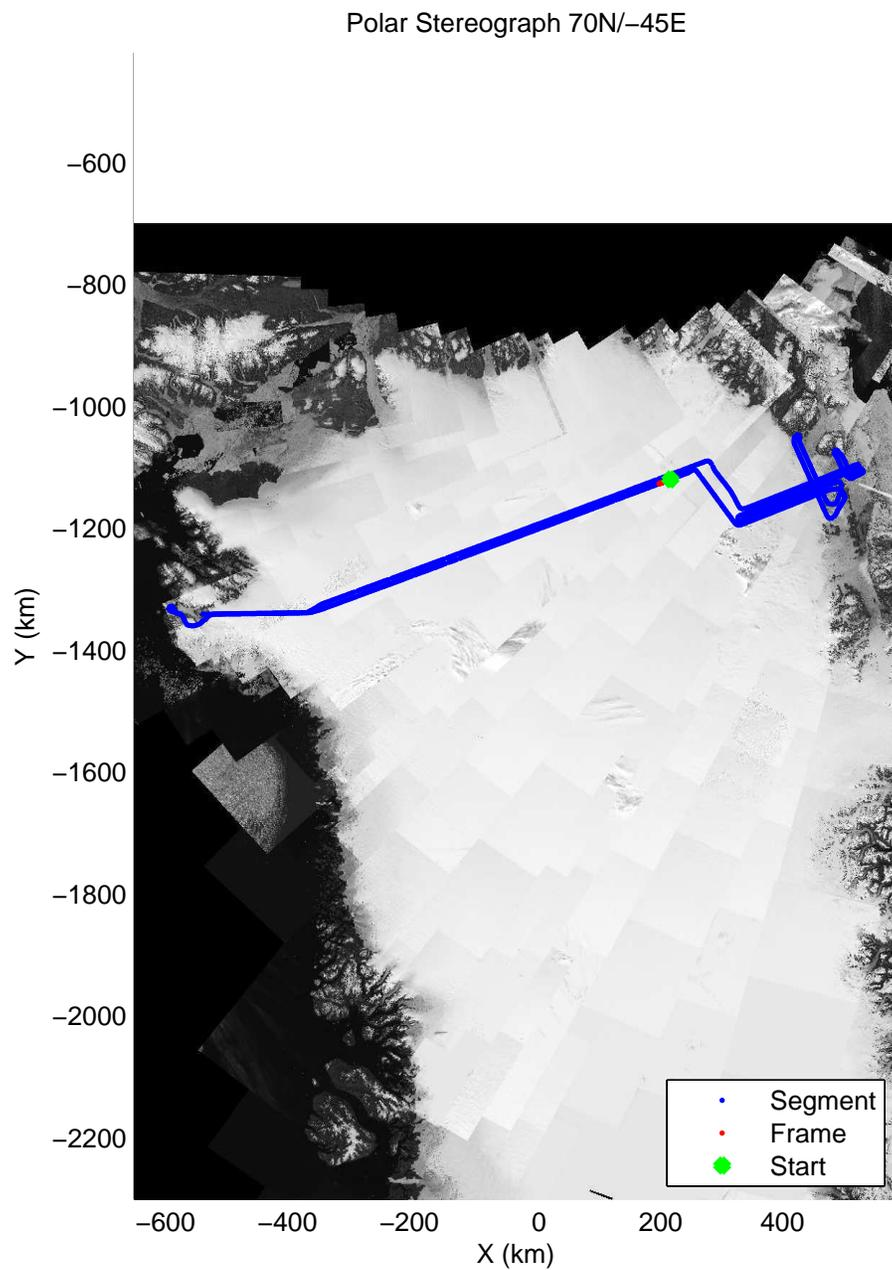
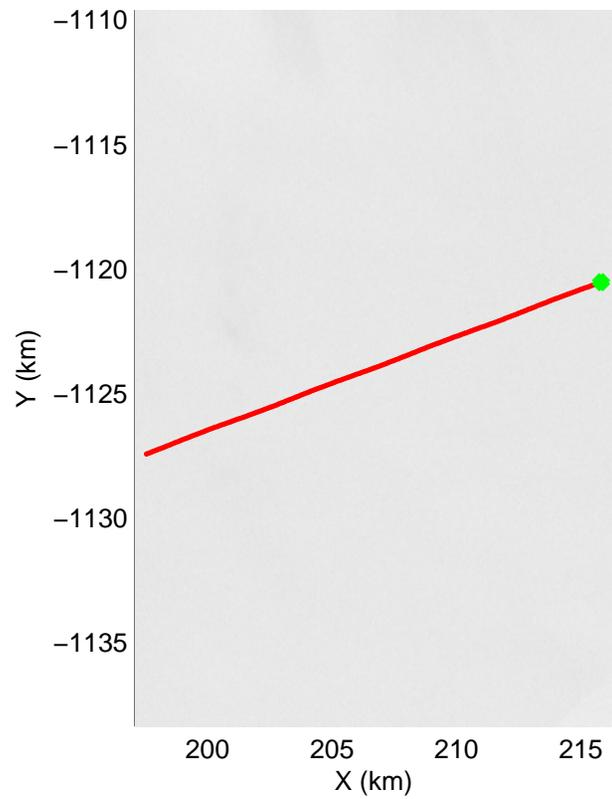
accum 2011_Greenland_P3: "NEIS 04" 20110502_01_130: 16:25:55.2 to 16:28:20.7 GPS






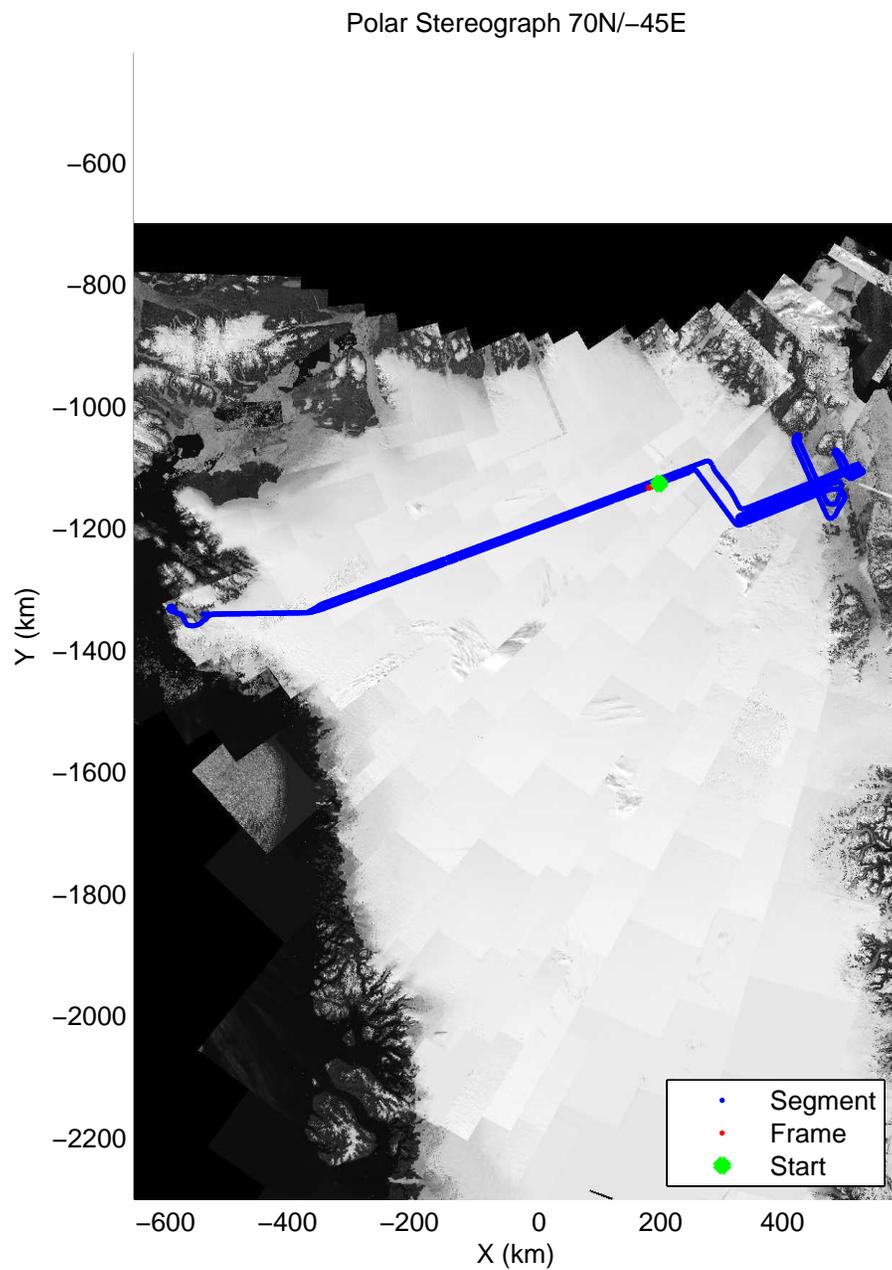
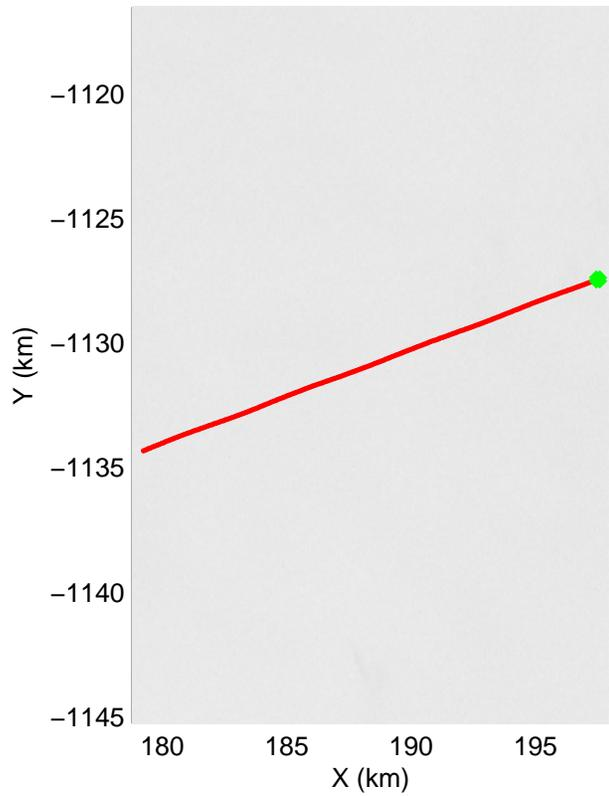
accum 2011_Greenland_P3: "NEIS 04" 20110502_01_131: 16:28:20.9 to 16:30:49.8 GPS






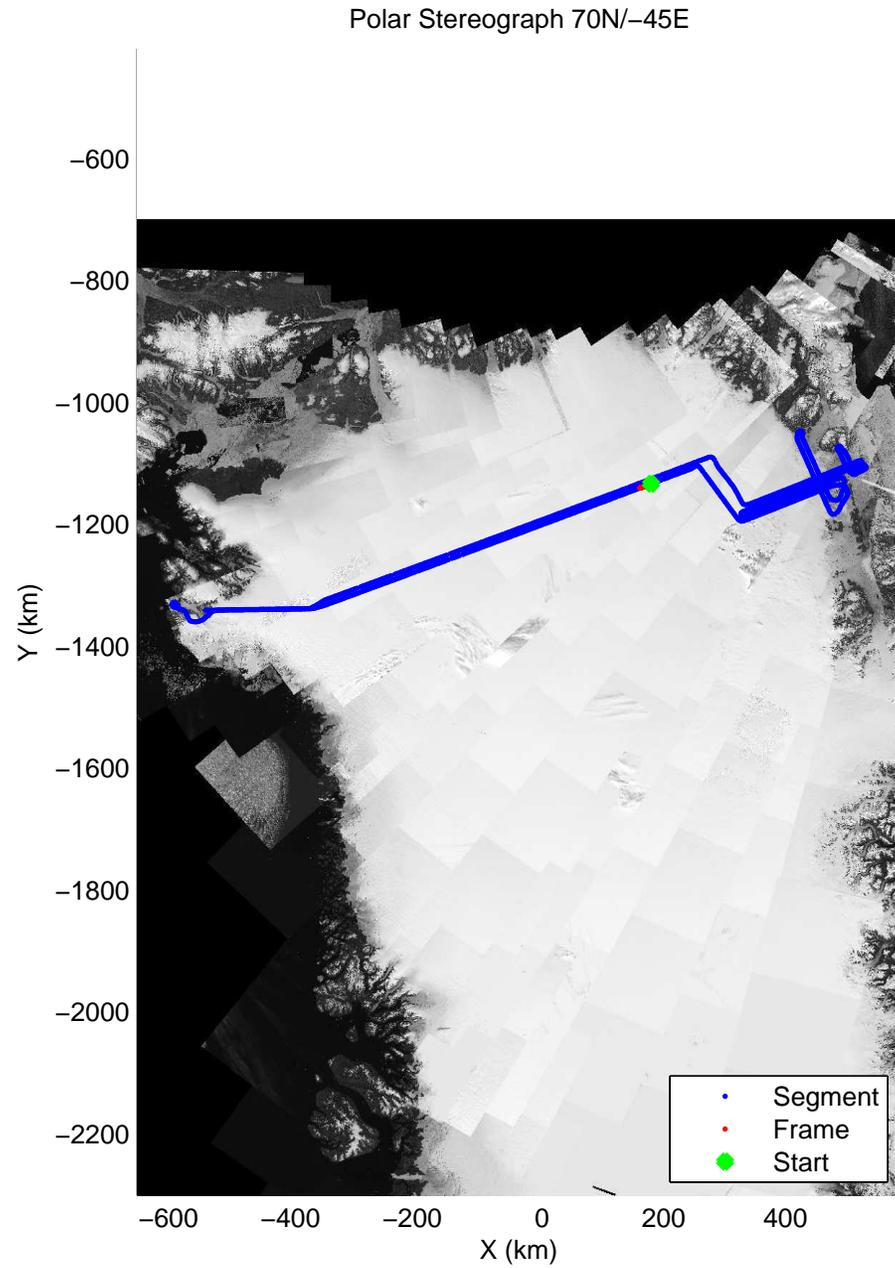
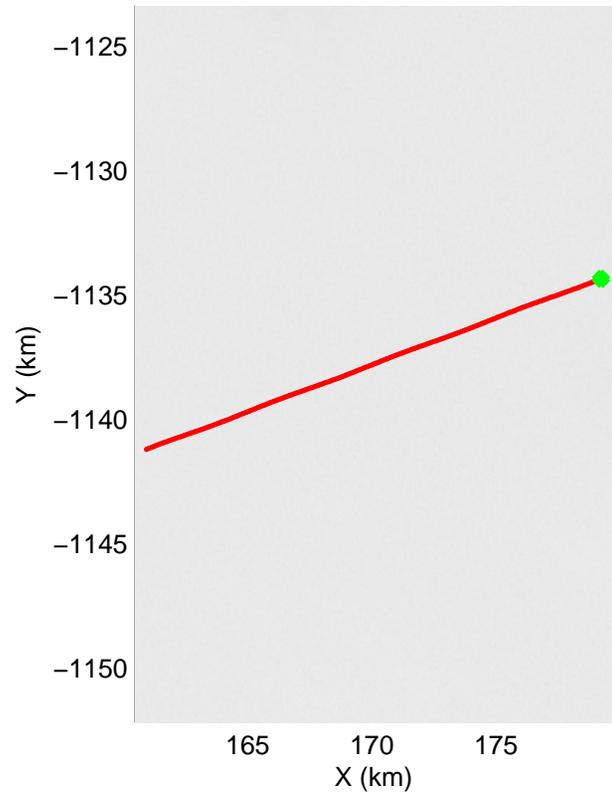
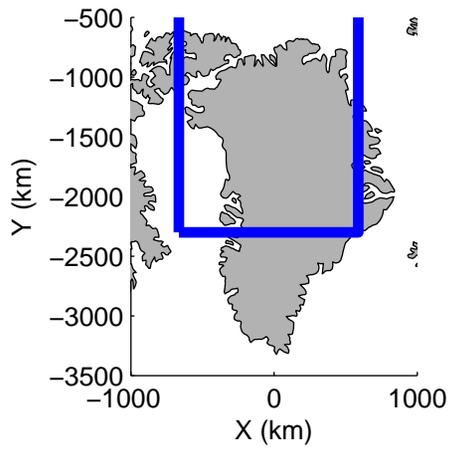
accum 2011_Greenland_P3: "NEIS 04" 20110502_01_132: 16:30:50.0 to 16:33:18.3 GPS






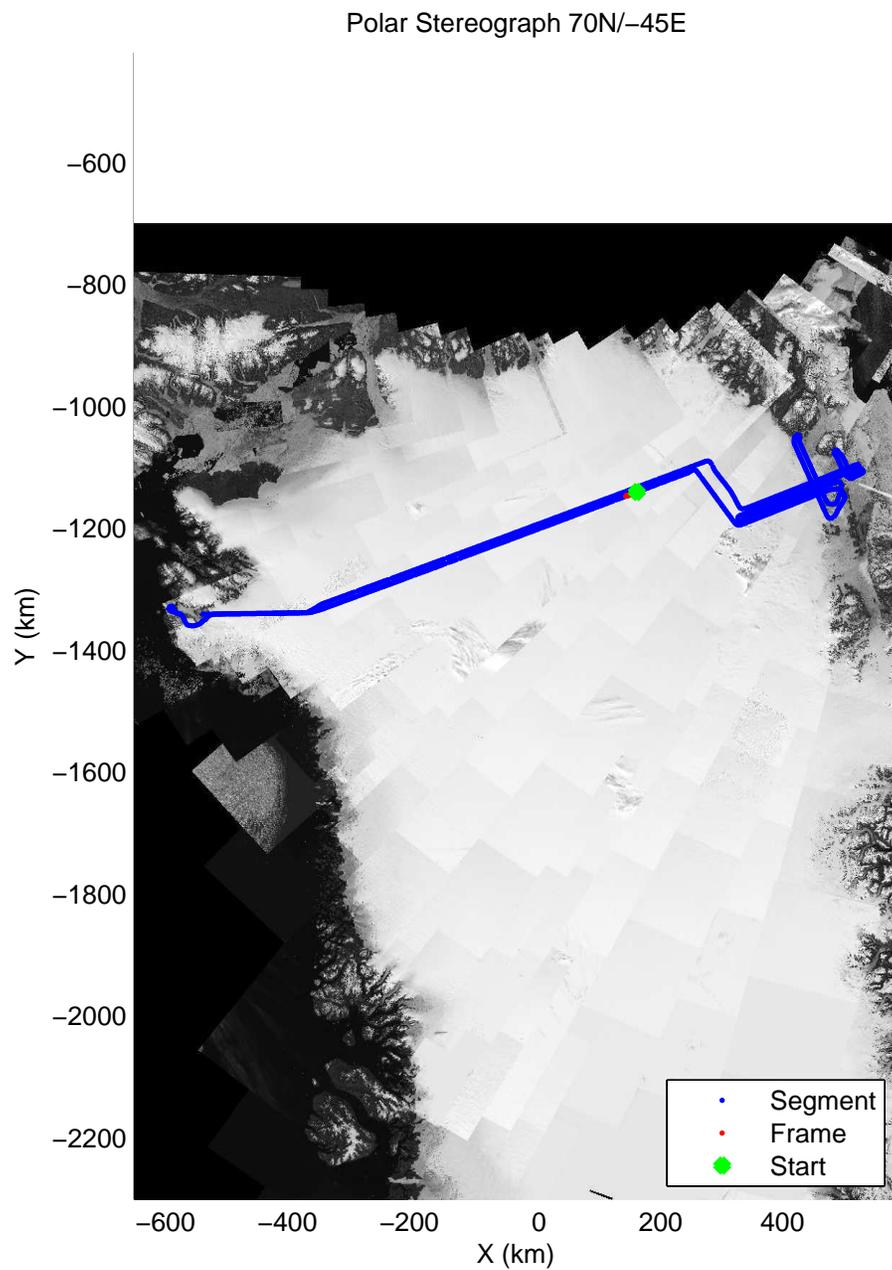
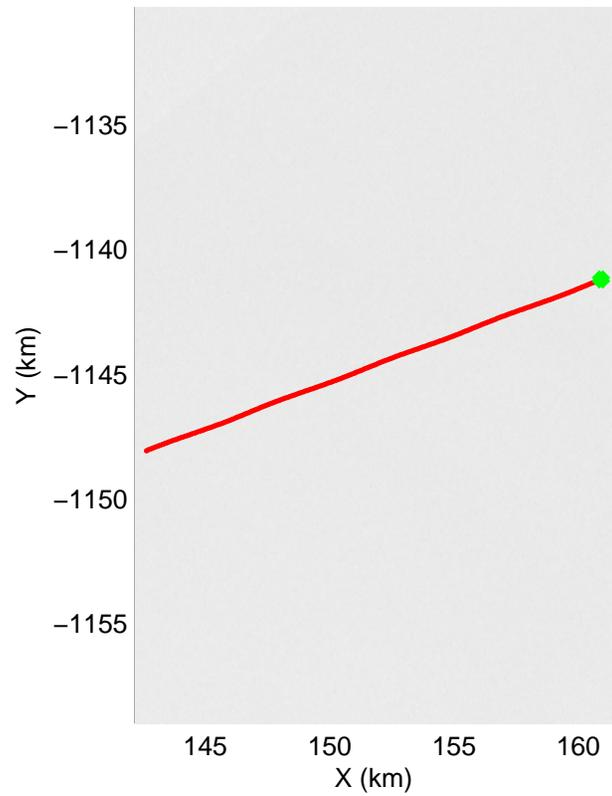
accum 2011_Greenland_P3: "NEIS 04" 20110502_01_133: 16:33:18.6 to 16:35:46.8 GPS






accum 2011_Greenland_P3: "NEIS 04" 20110502_01_134: 16:35:47.0 to 16:38:15.7 GPS



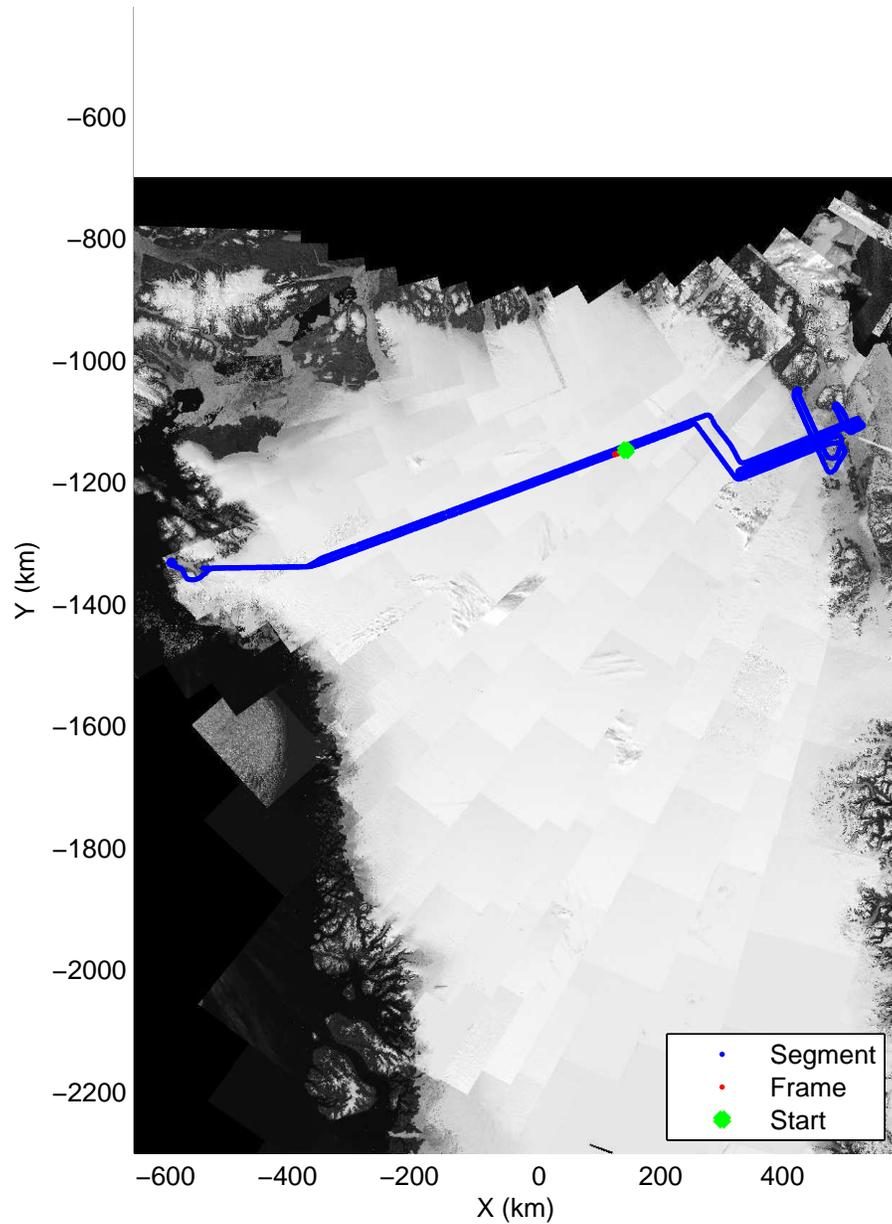


accum 2011_Greenland_P3: "NEIS 04" 20110502_01_135: 16:38:15.8 to 16:40:47.1 GPS




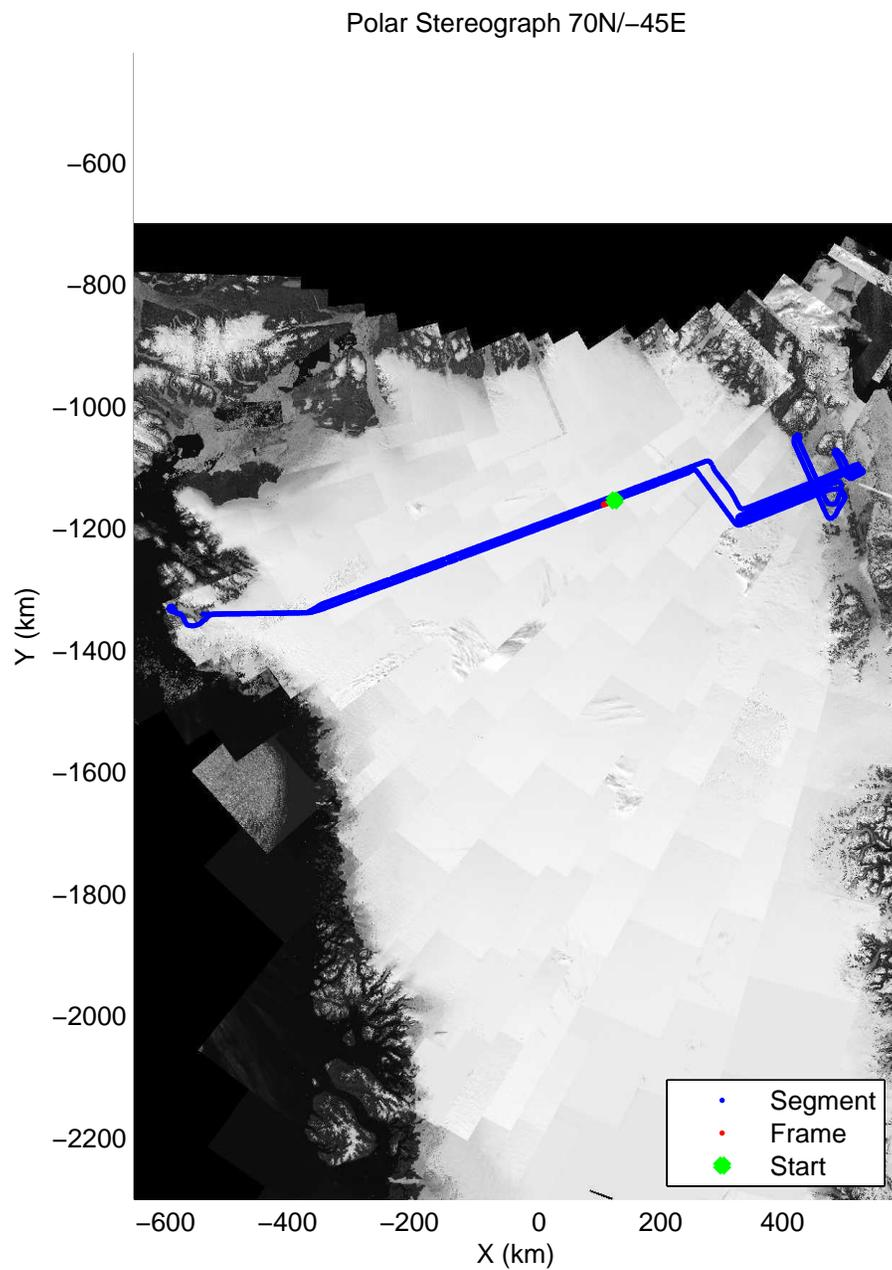
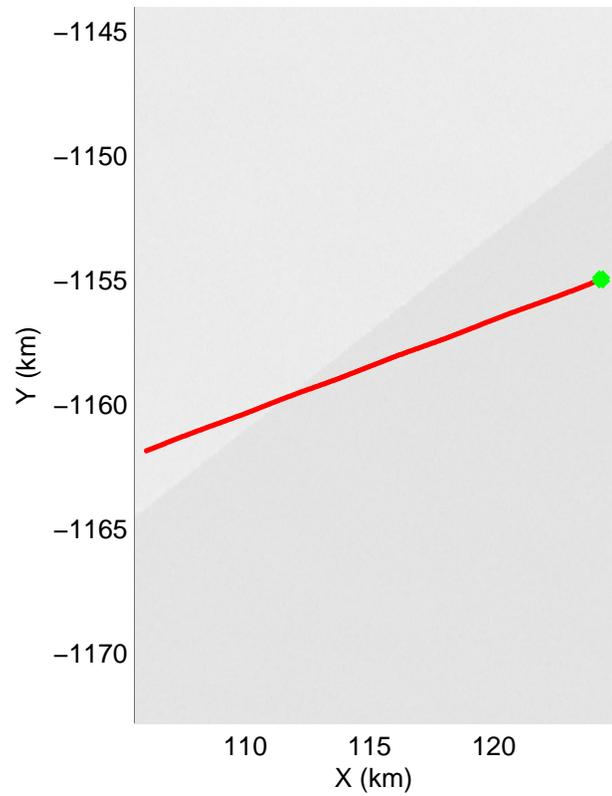


Polar Stereograph 70N/-45E




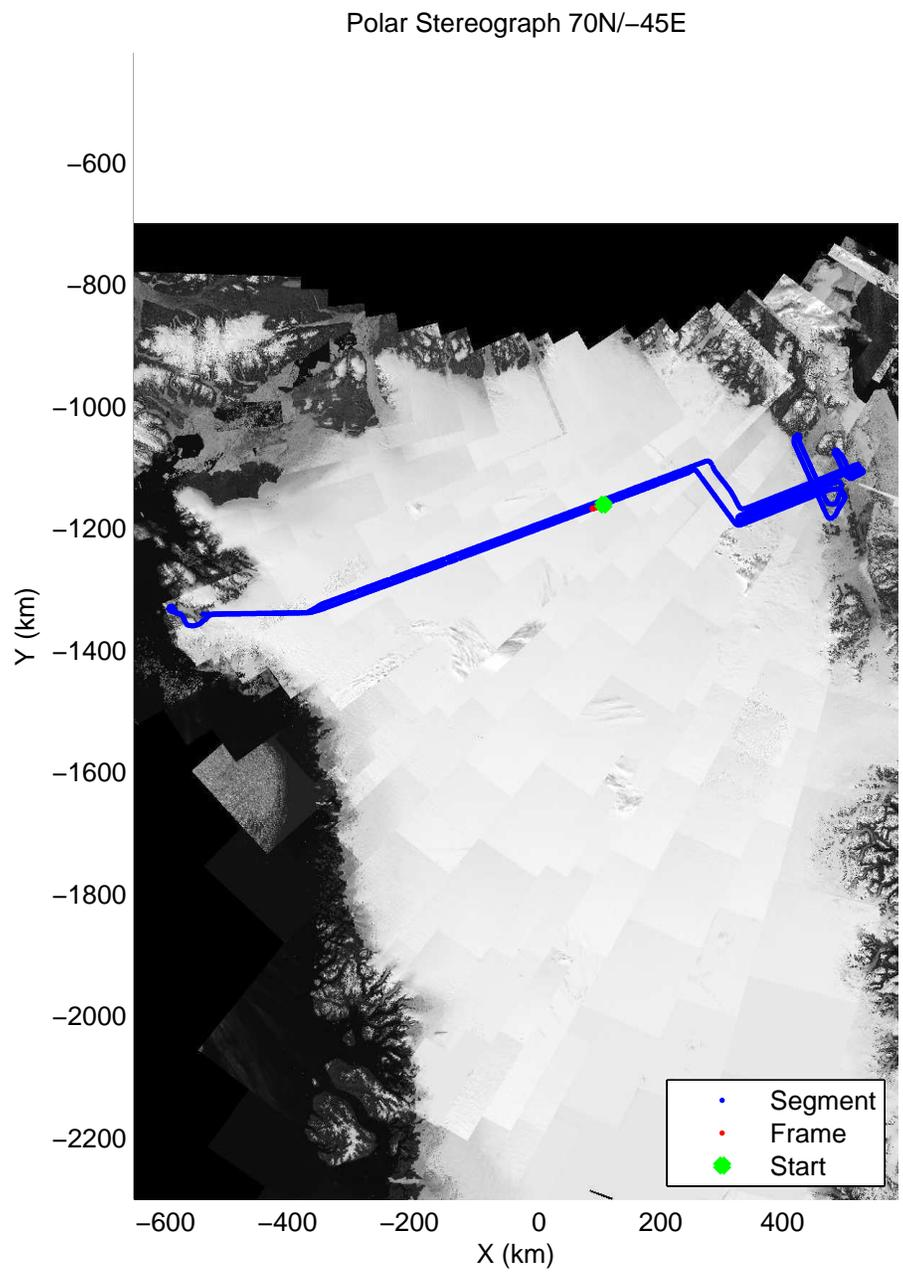
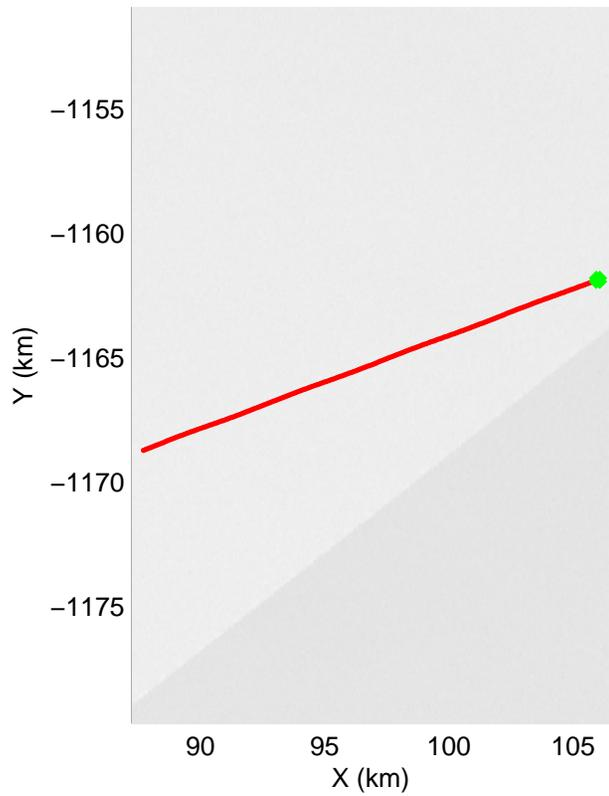
accum 2011_Greenland_P3: "NEIS 04" 20110502_01_136: 16:40:47.4 to 16:43:19.9 GPS






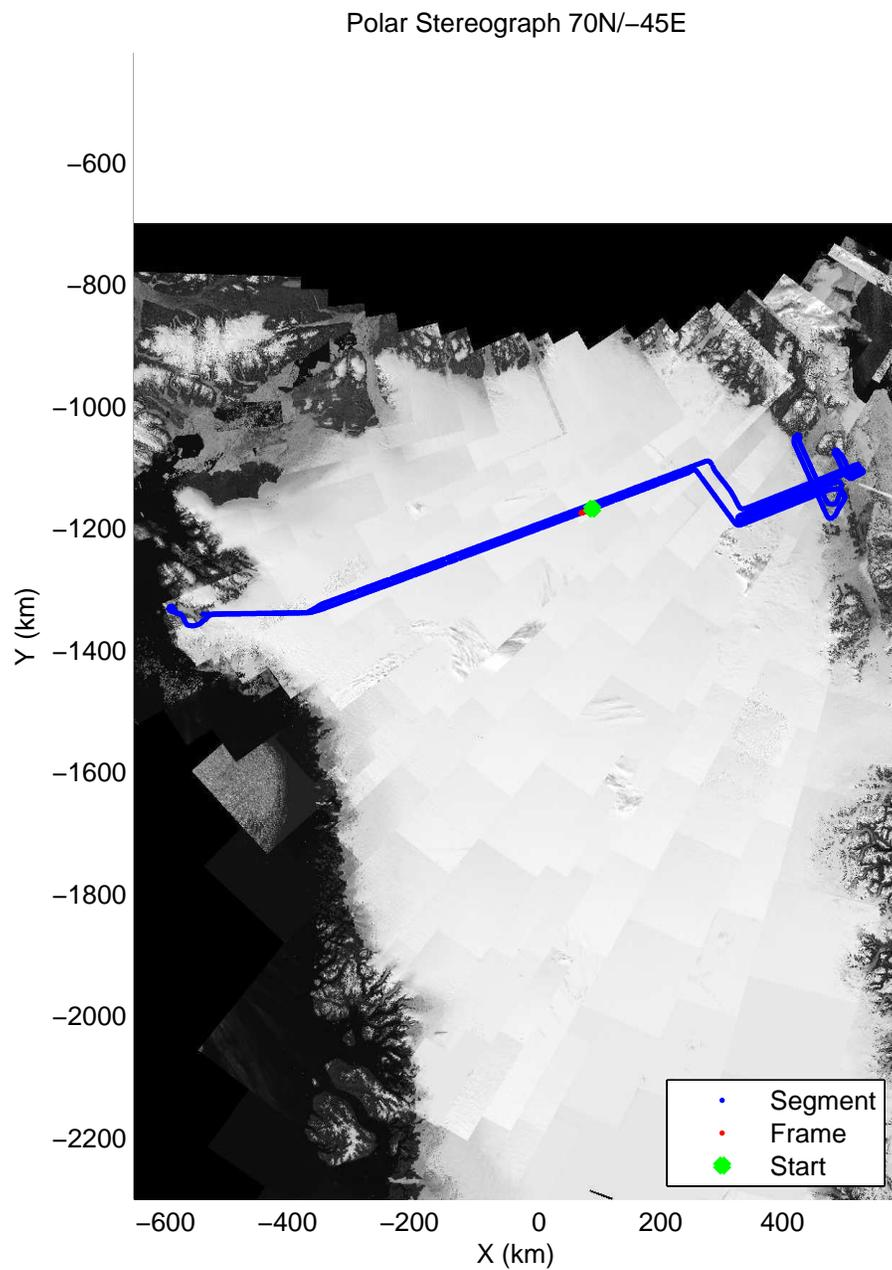
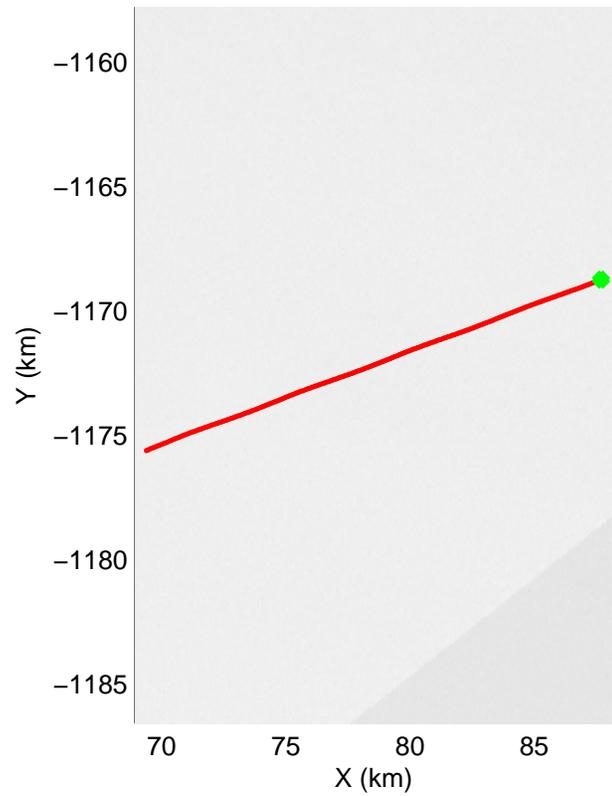
accum 2011_Greenland_P3: "NEIS 04" 20110502_01_137: 16:43:20.1 to 16:45:53.2 GPS






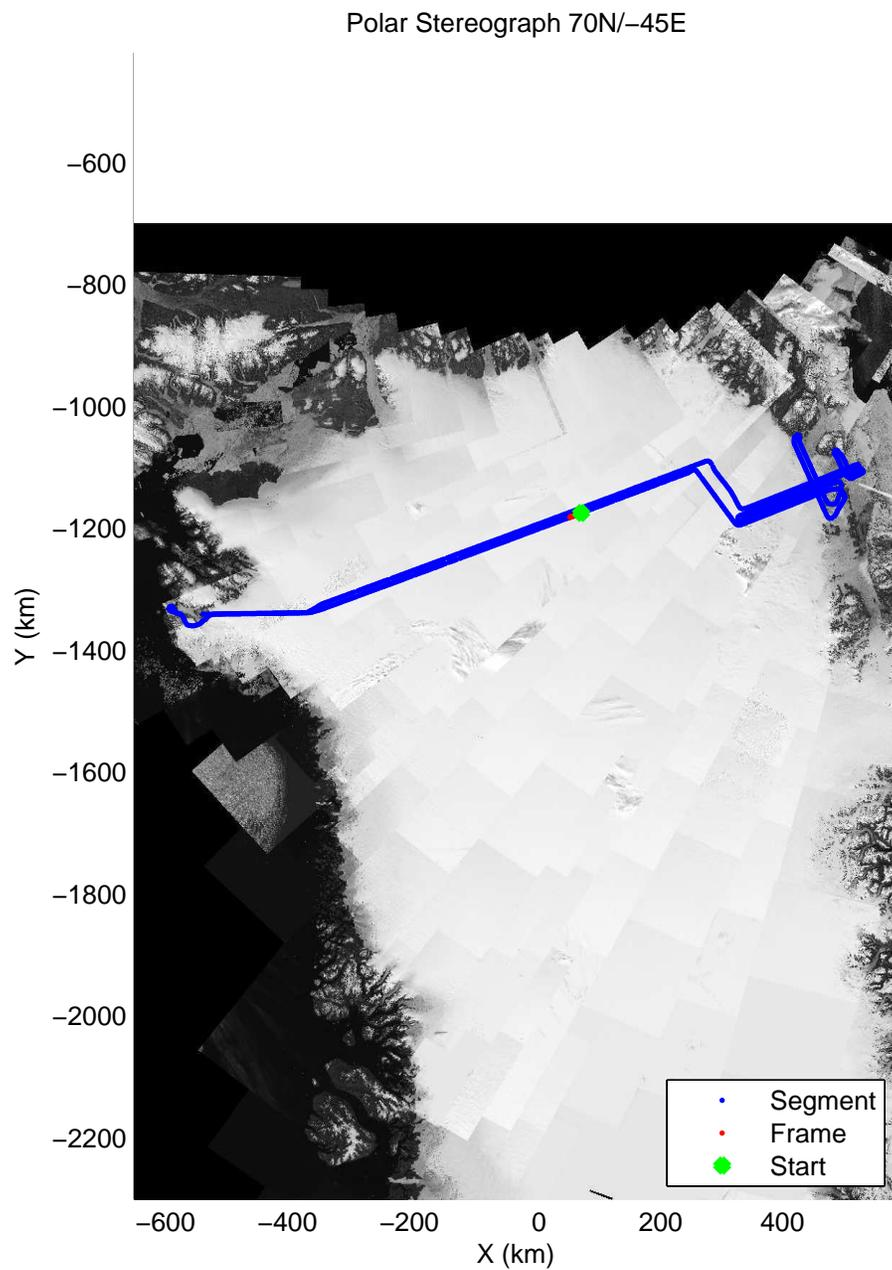
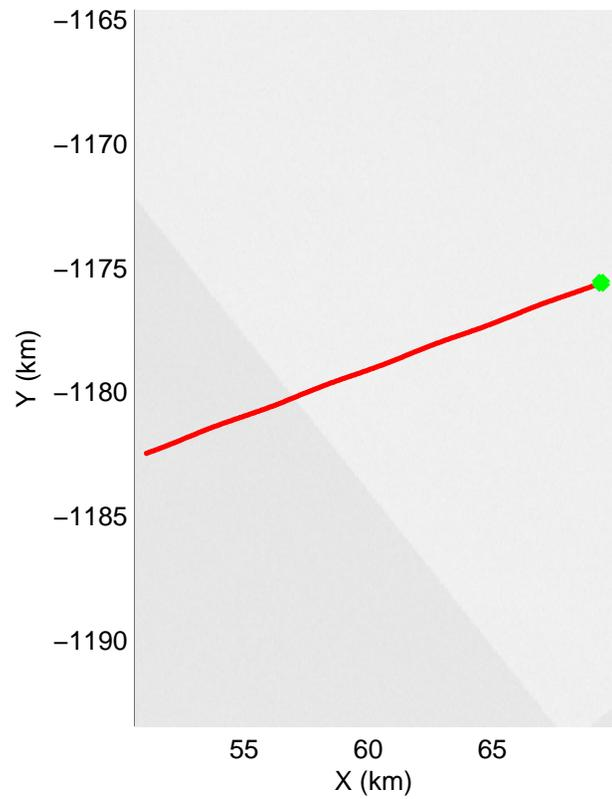
accum 2011_Greenland_P3: "NEIS 04" 20110502_01_138: 16:45:53.4 to 16:48:26.8 GPS






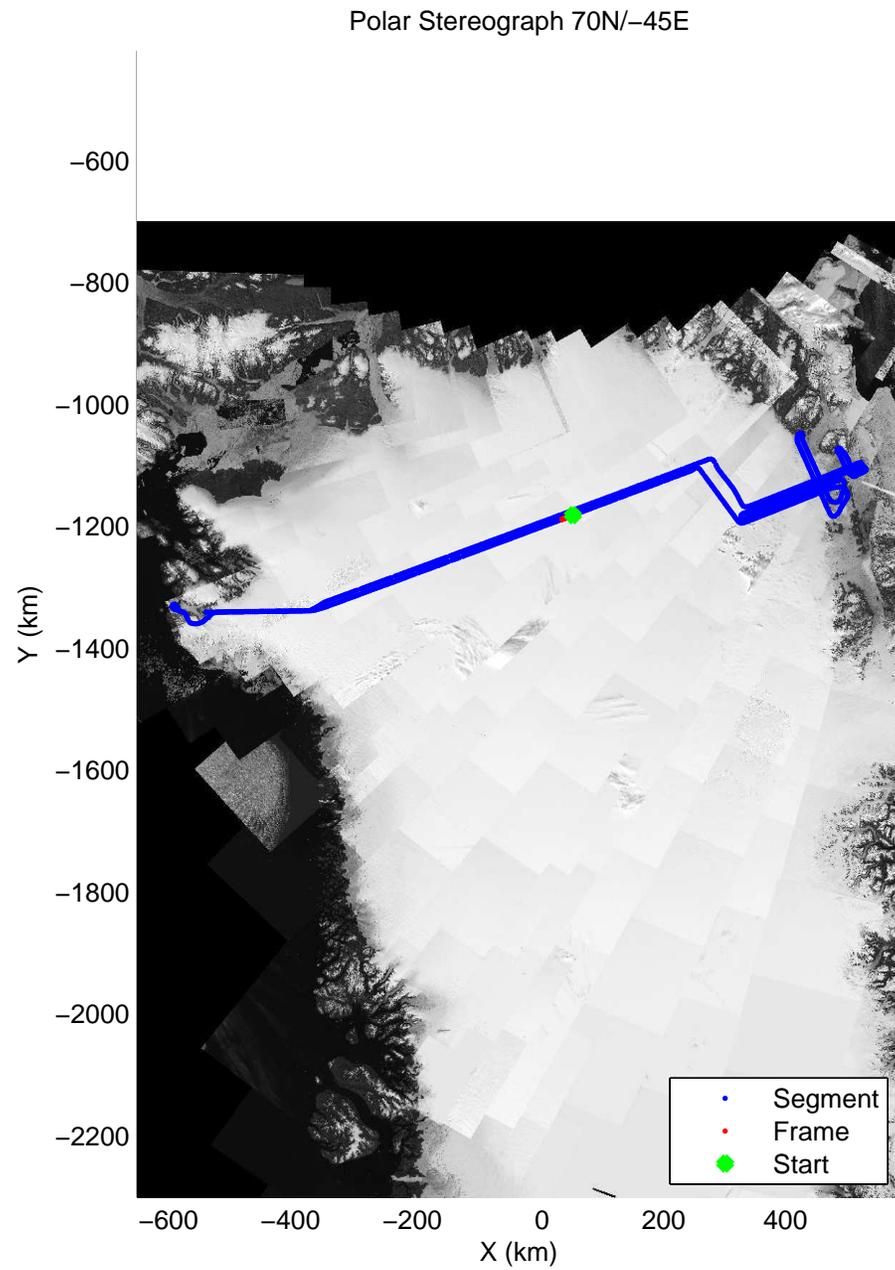
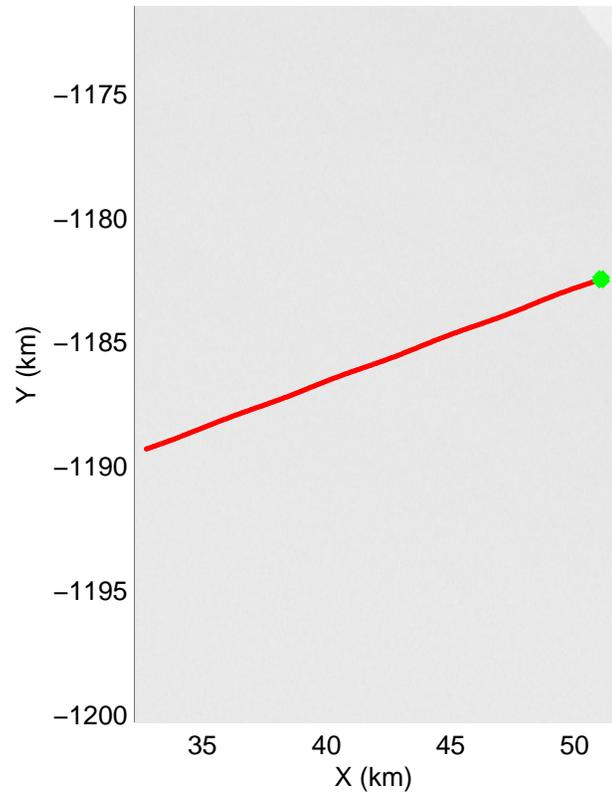

accum 2011_Greenland_P3: "NEIS 04" 20110502_01_139: 16:48:27.0 to 16:51:01.1 GPS






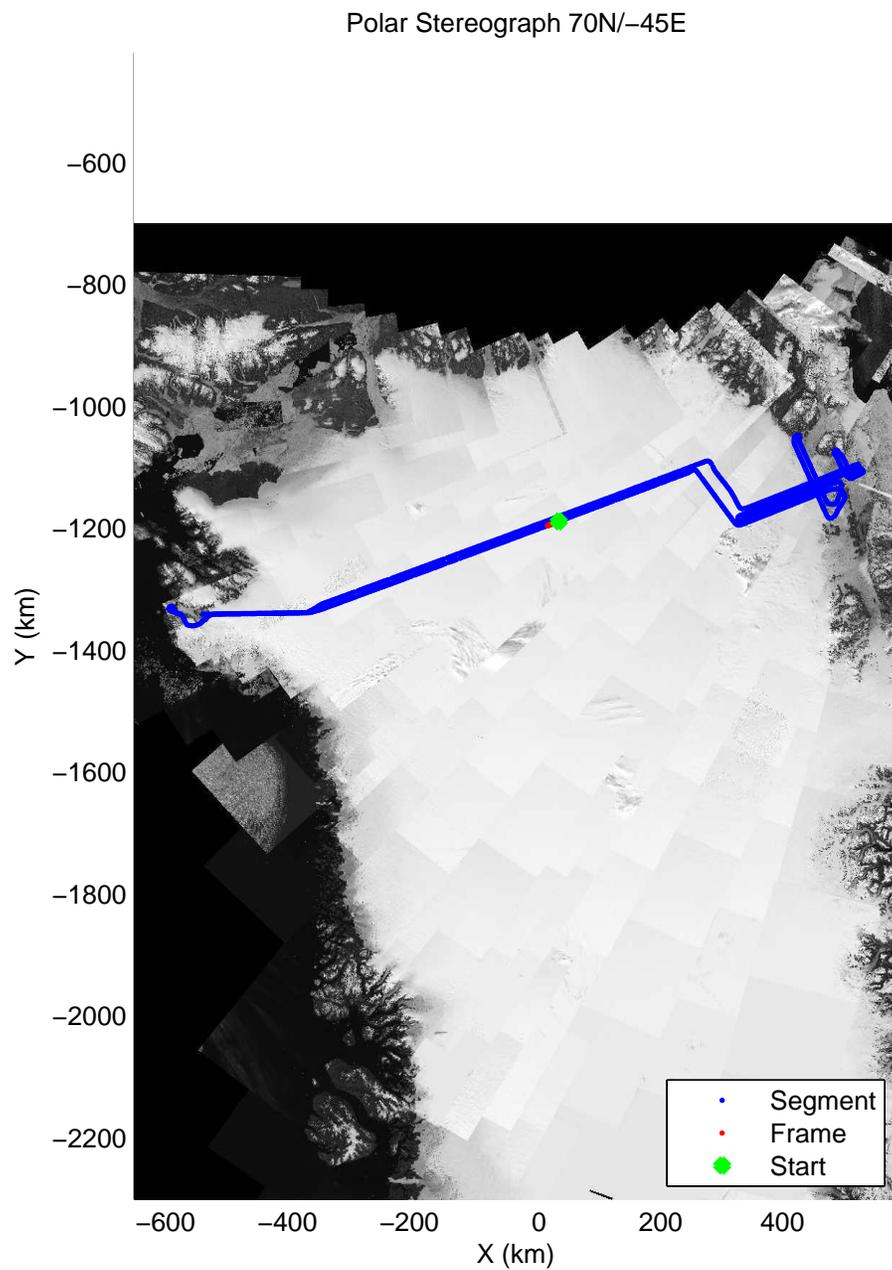
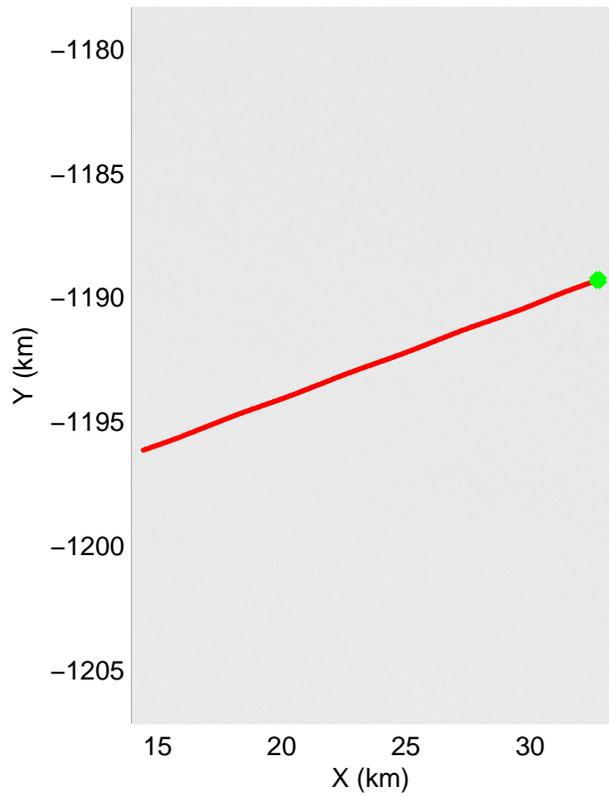

accum 2011_Greenland_P3: "NEIS 04" 20110502_01_140: 16:51:01.2 to 16:53:34.8 GPS






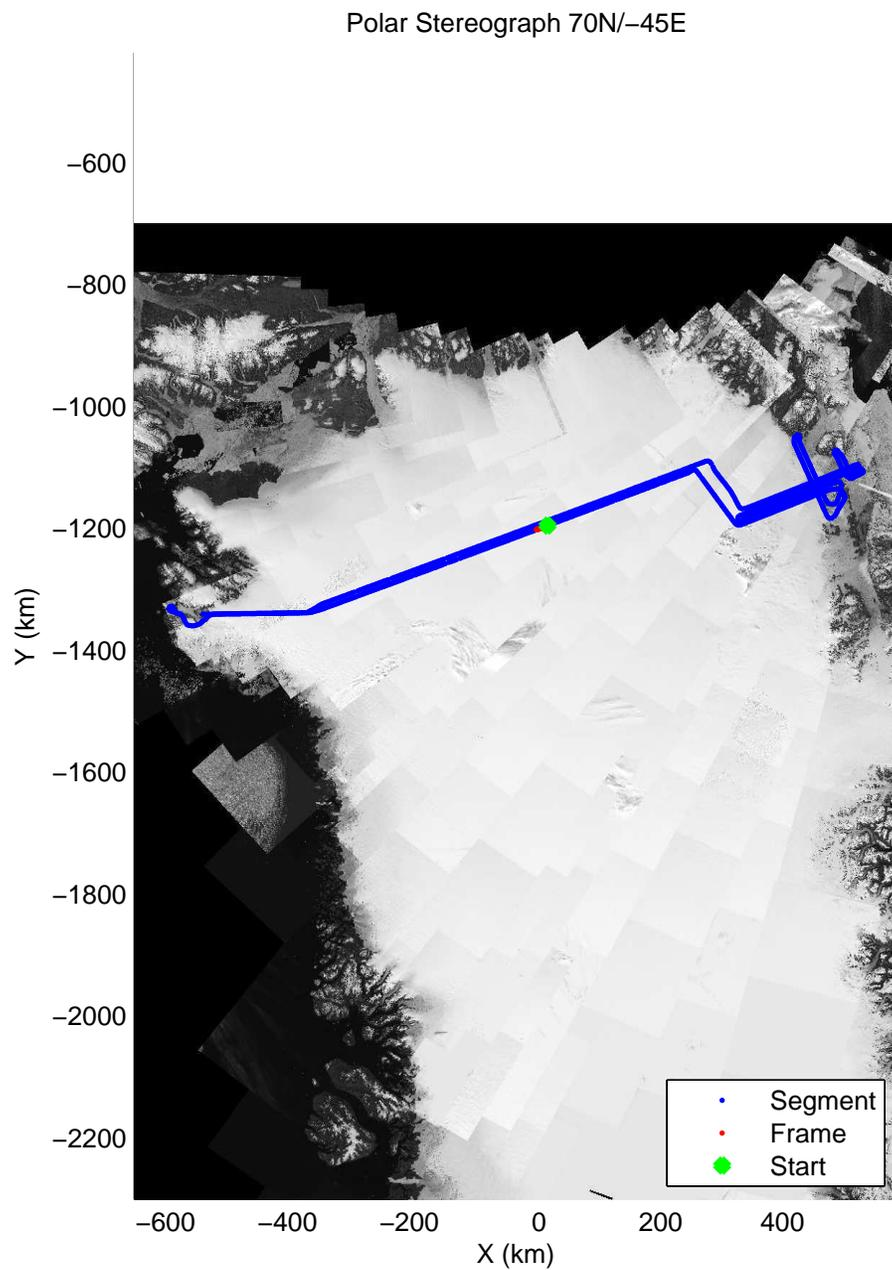
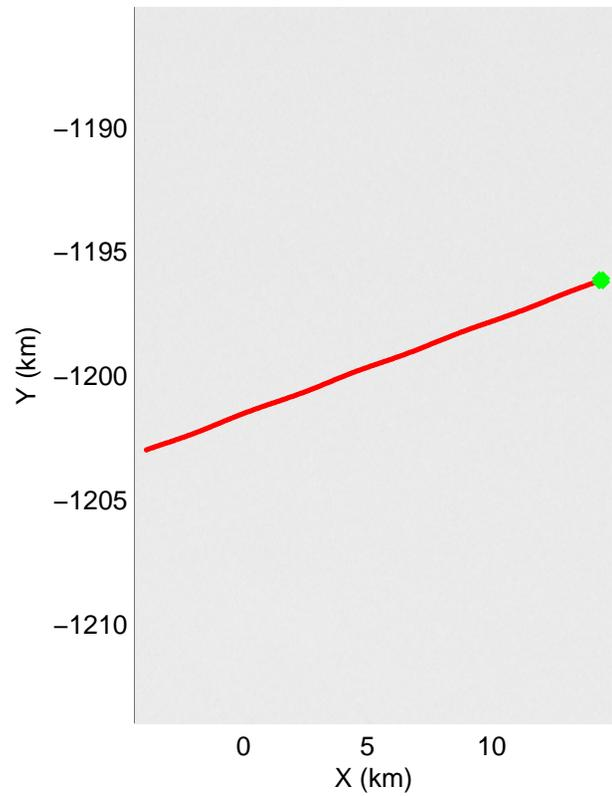
accum 2011_Greenland_P3: "NEIS 04" 20110502_01_141: 16:53:35.0 to 16:56:08.7 GPS






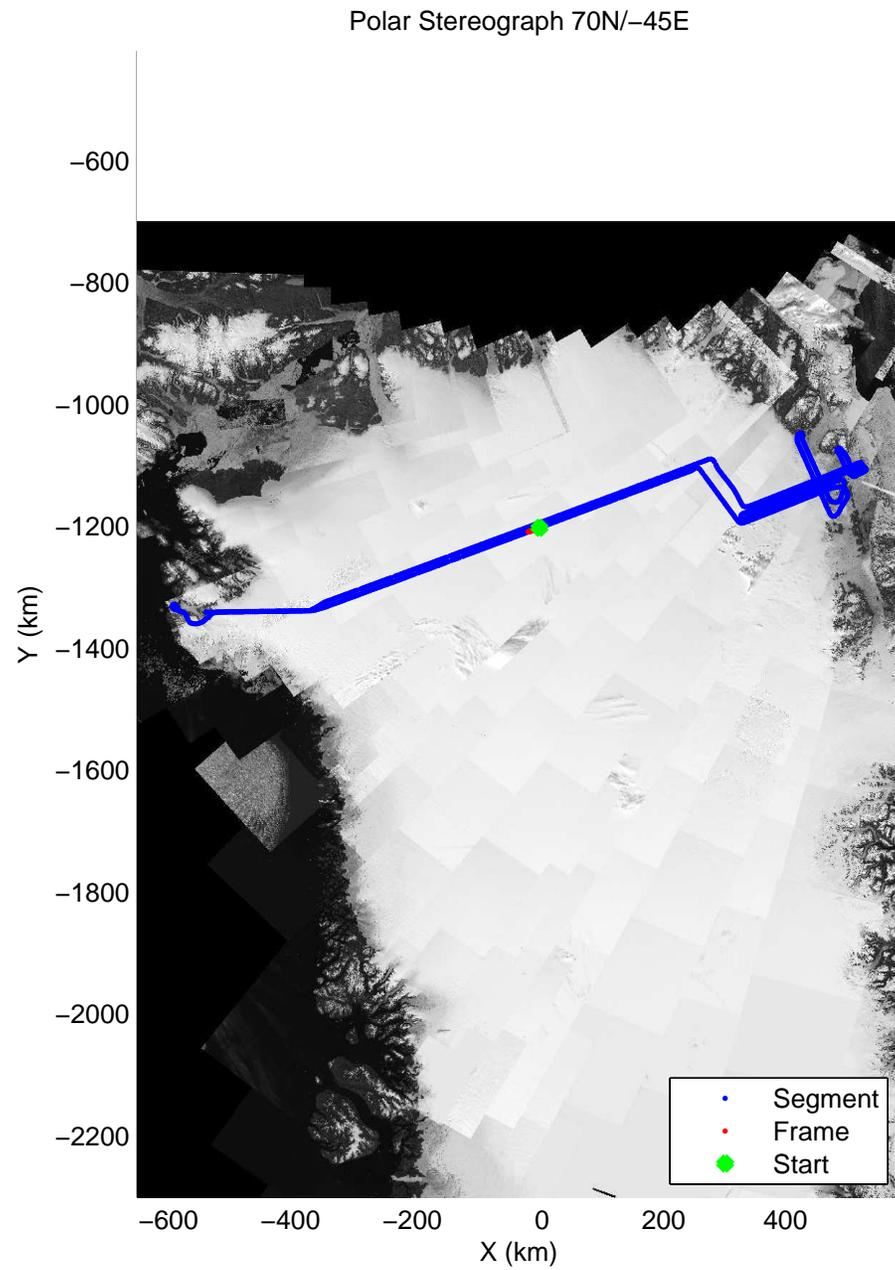
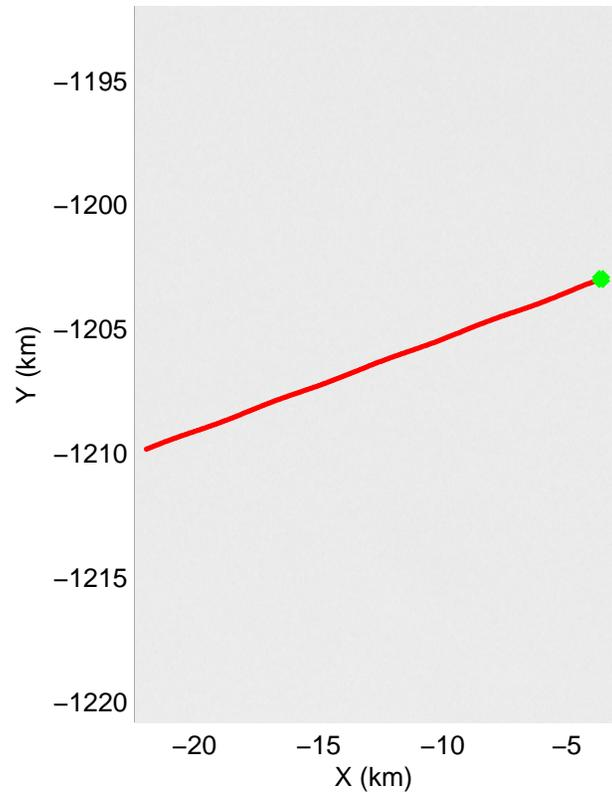

accum 2011_Greenland_P3: "NEIS 04" 20110502_01_142: 16:56:08.9 to 16:58:42.5 GPS



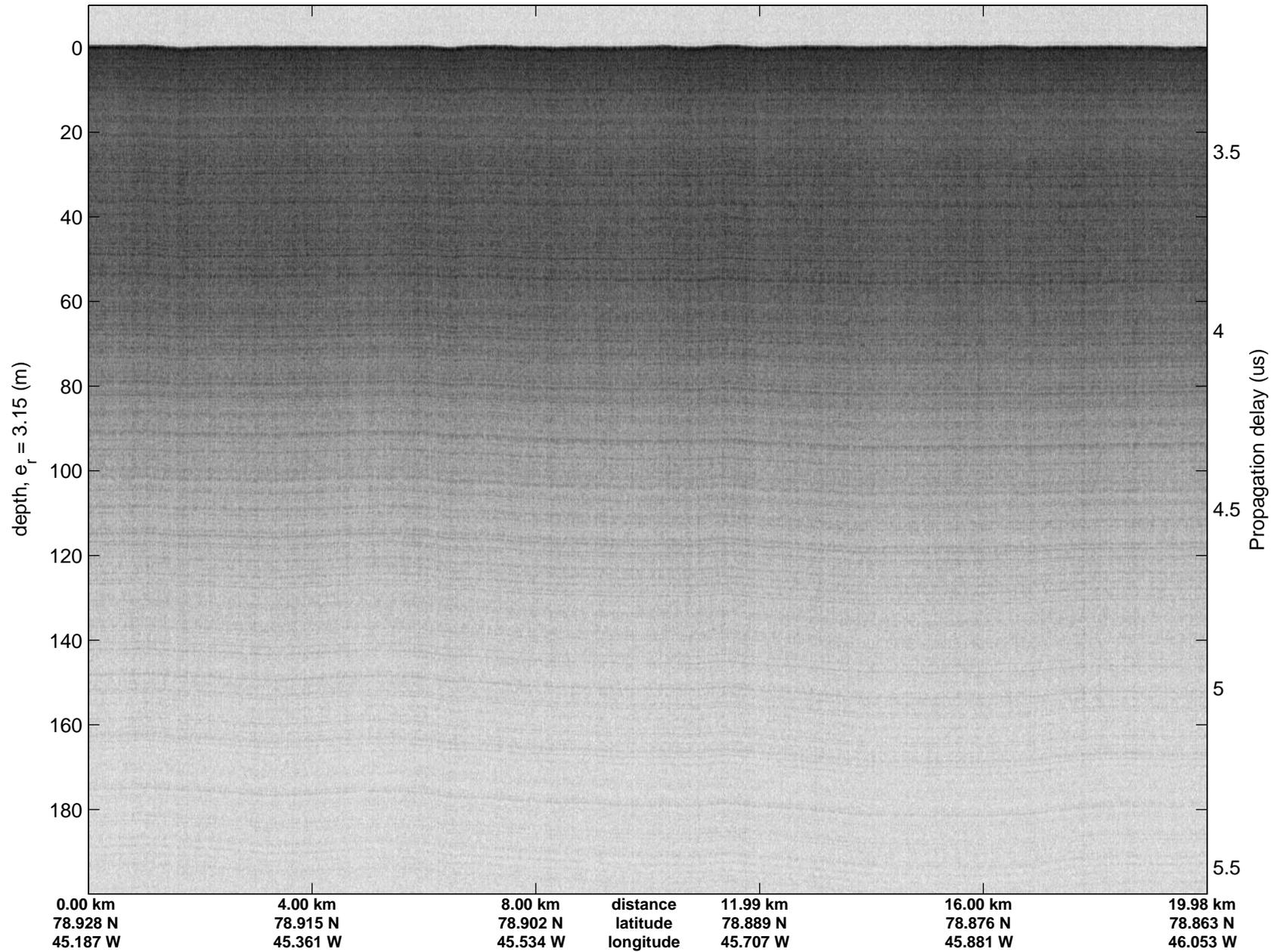


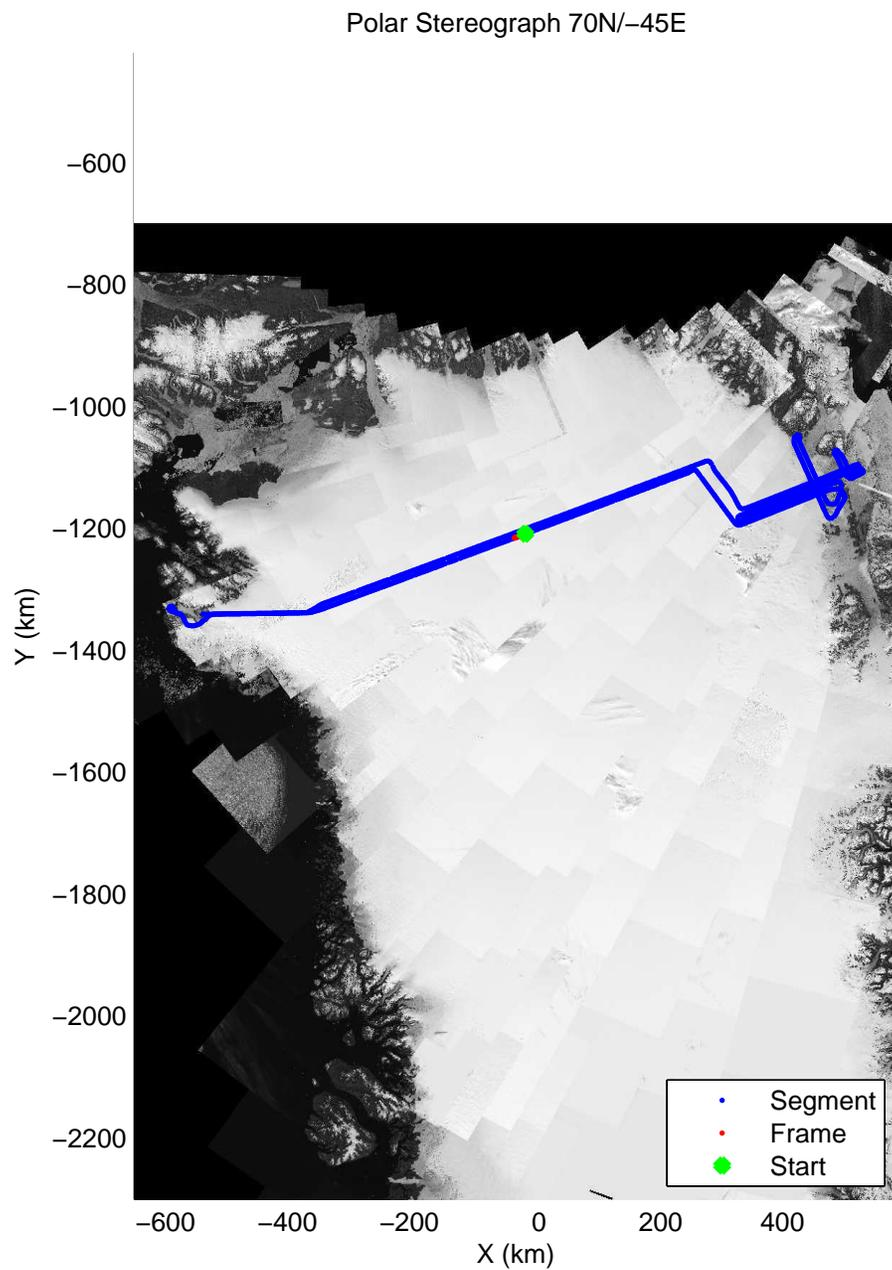
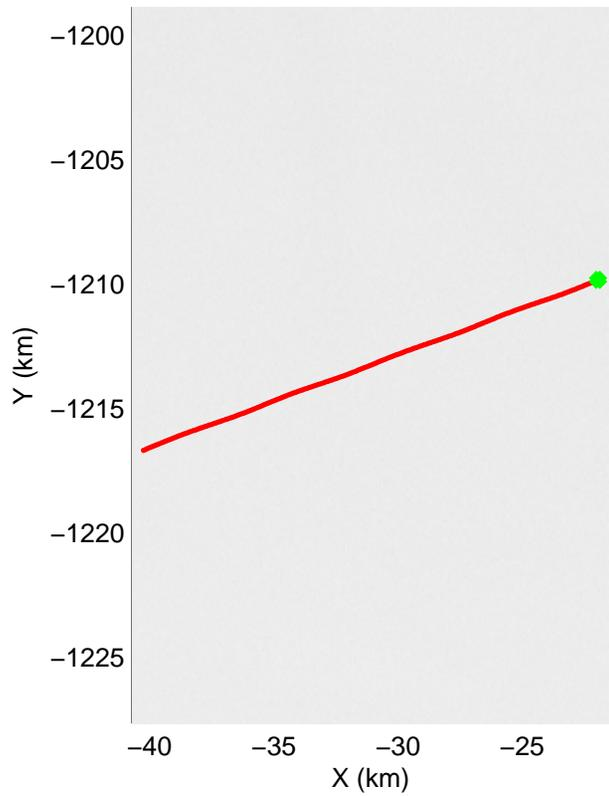
accum 2011_Greenland_P3: "NEIS 04" 20110502_01_143: 16:58:42.7 to 17:01:16.5 GPS






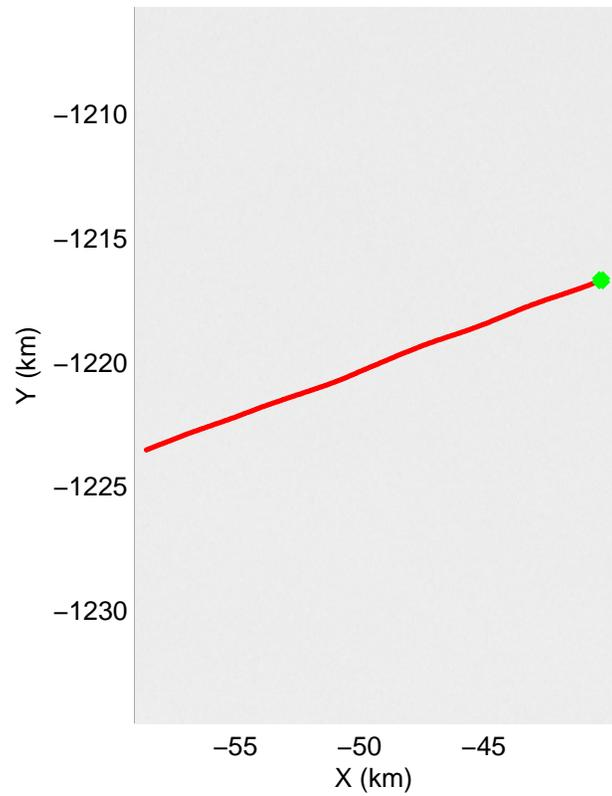
accum 2011_Greenland_P3: "NEIS 04" 20110502_01_144: 17:01:16.7 to 17:03:51.3 GPS



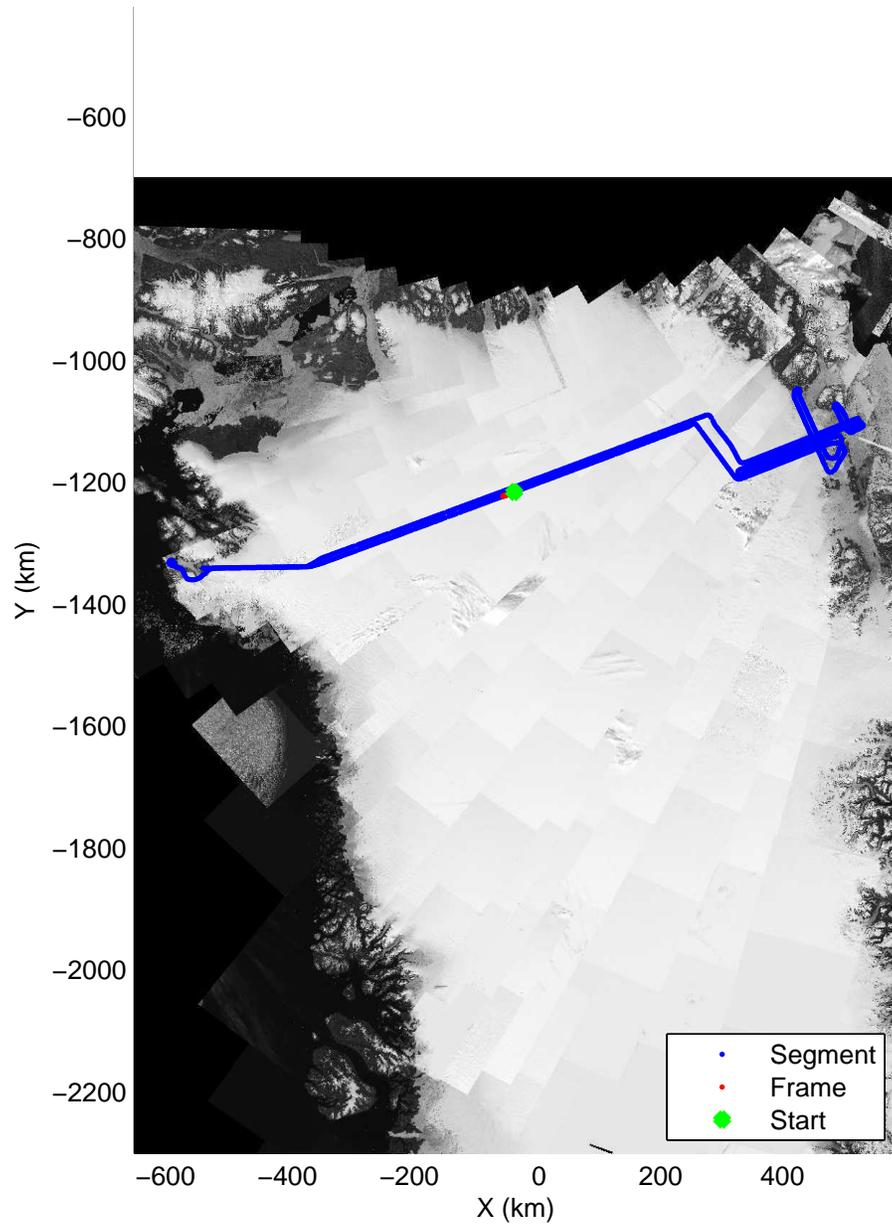


accum 2011_Greenland_P3: "NEIS 04" 20110502_01_145: 17:03:51.4 to 17:06:26.1 GPS




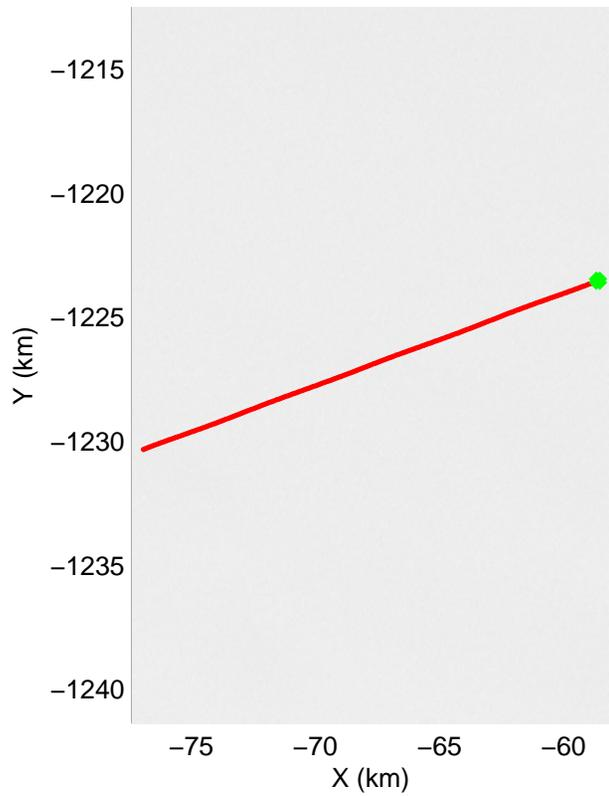


Polar Stereograph 70N/-45E

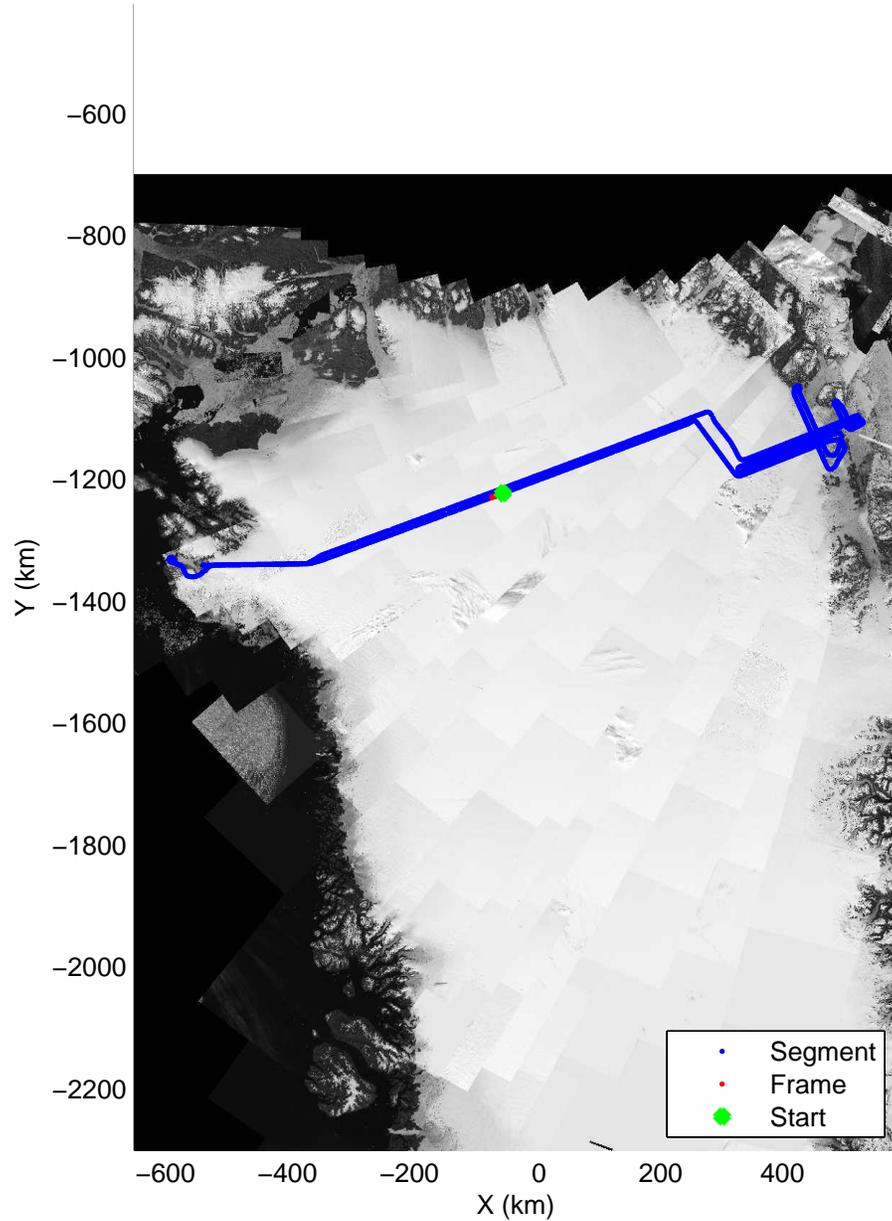


accum 2011_Greenland_P3: "NEIS 04" 20110502_01_146: 17:06:26.3 to 17:09:01.2 GPS




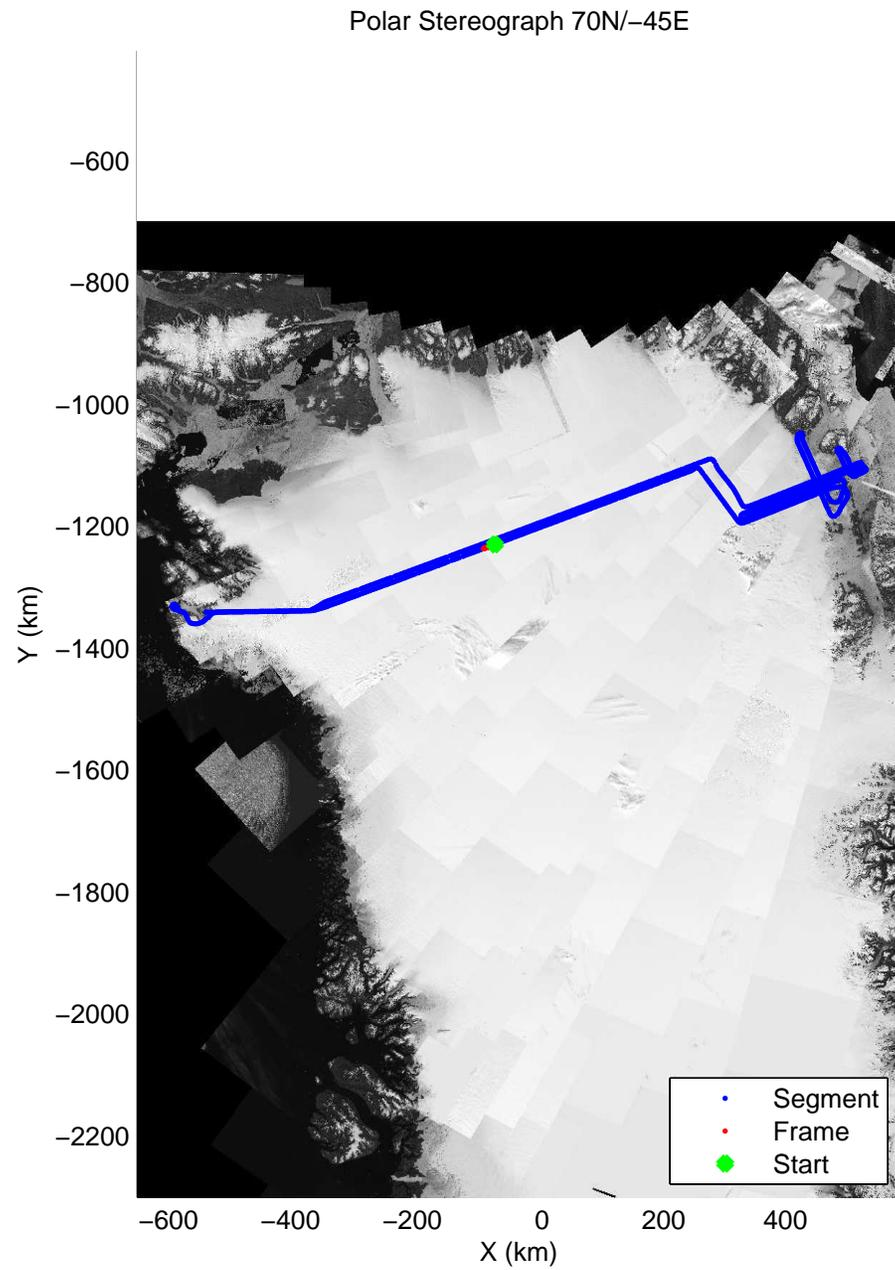
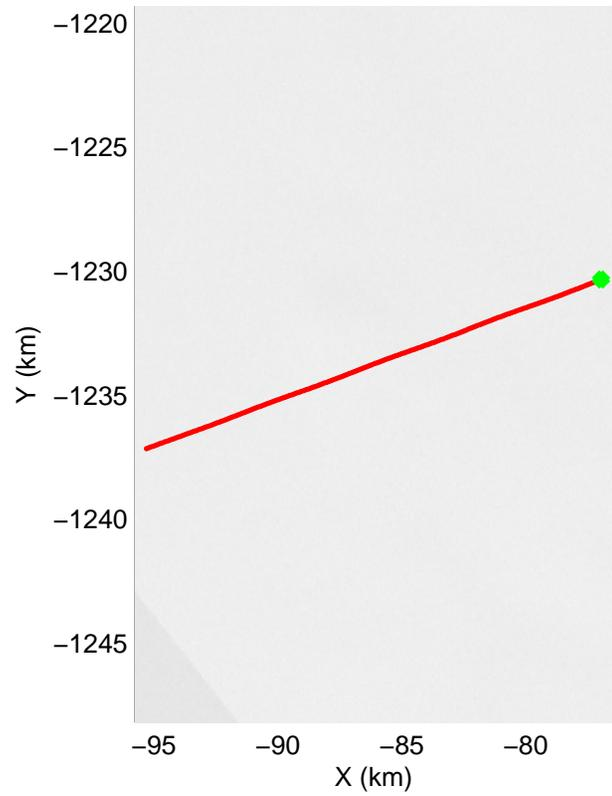



Polar Stereograph 70N/-45E




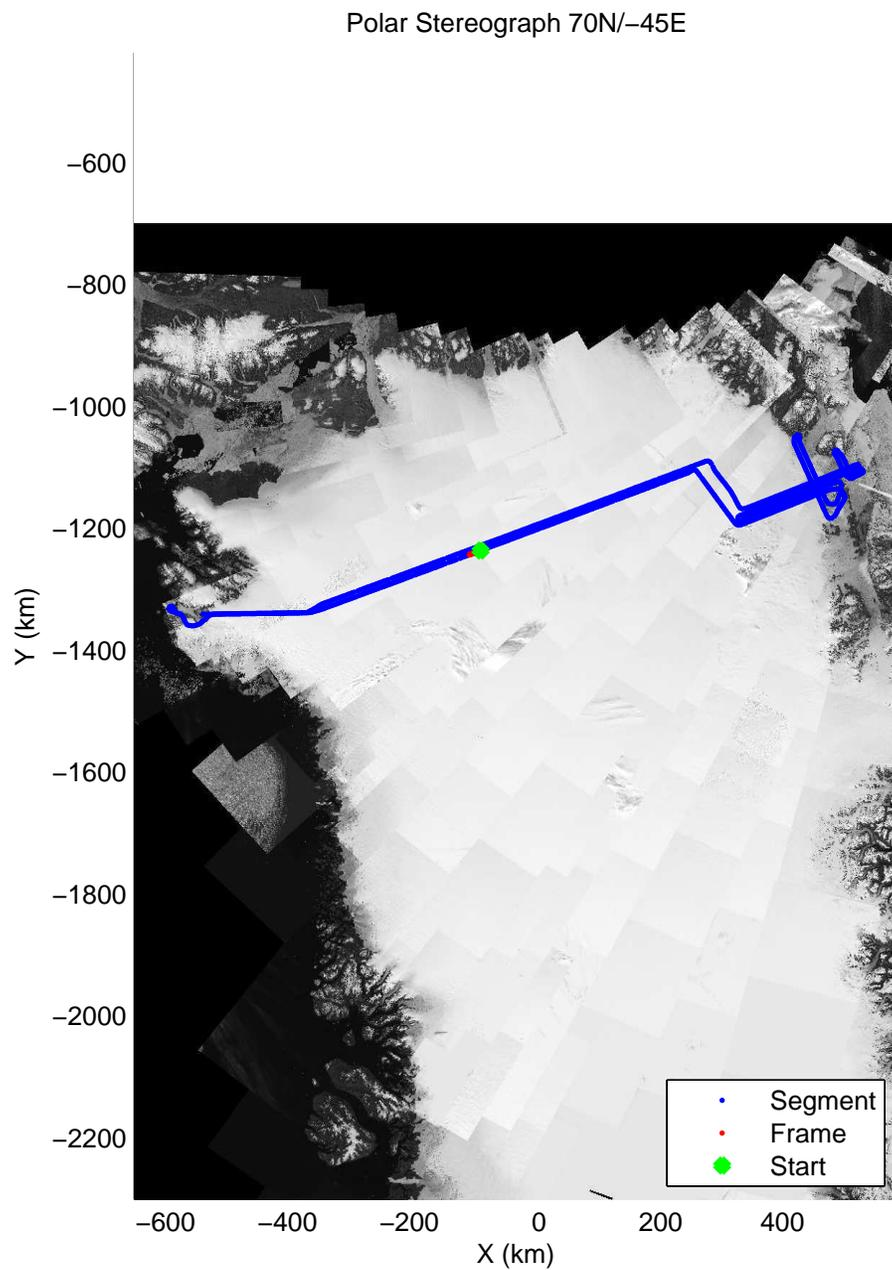
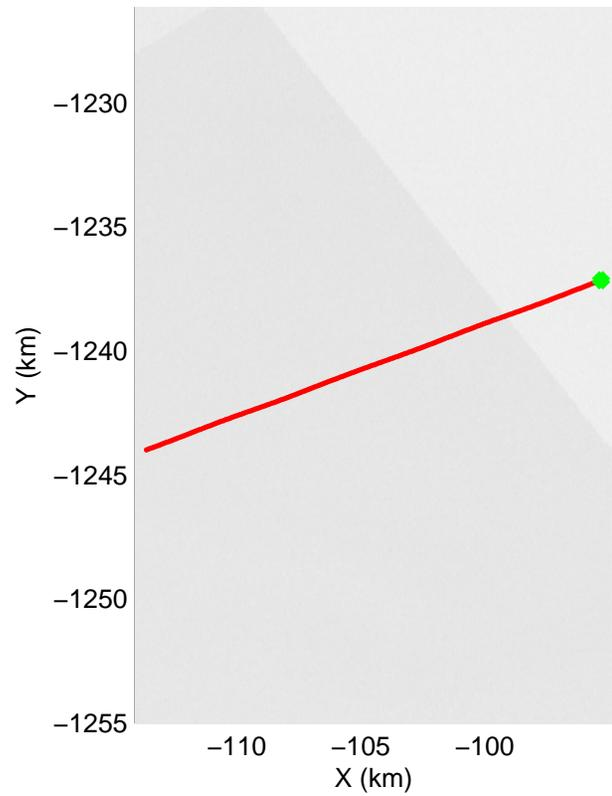
accum 2011_Greenland_P3: "NEIS 04" 20110502_01_147: 17:09:01.4 to 17:11:36.7 GPS






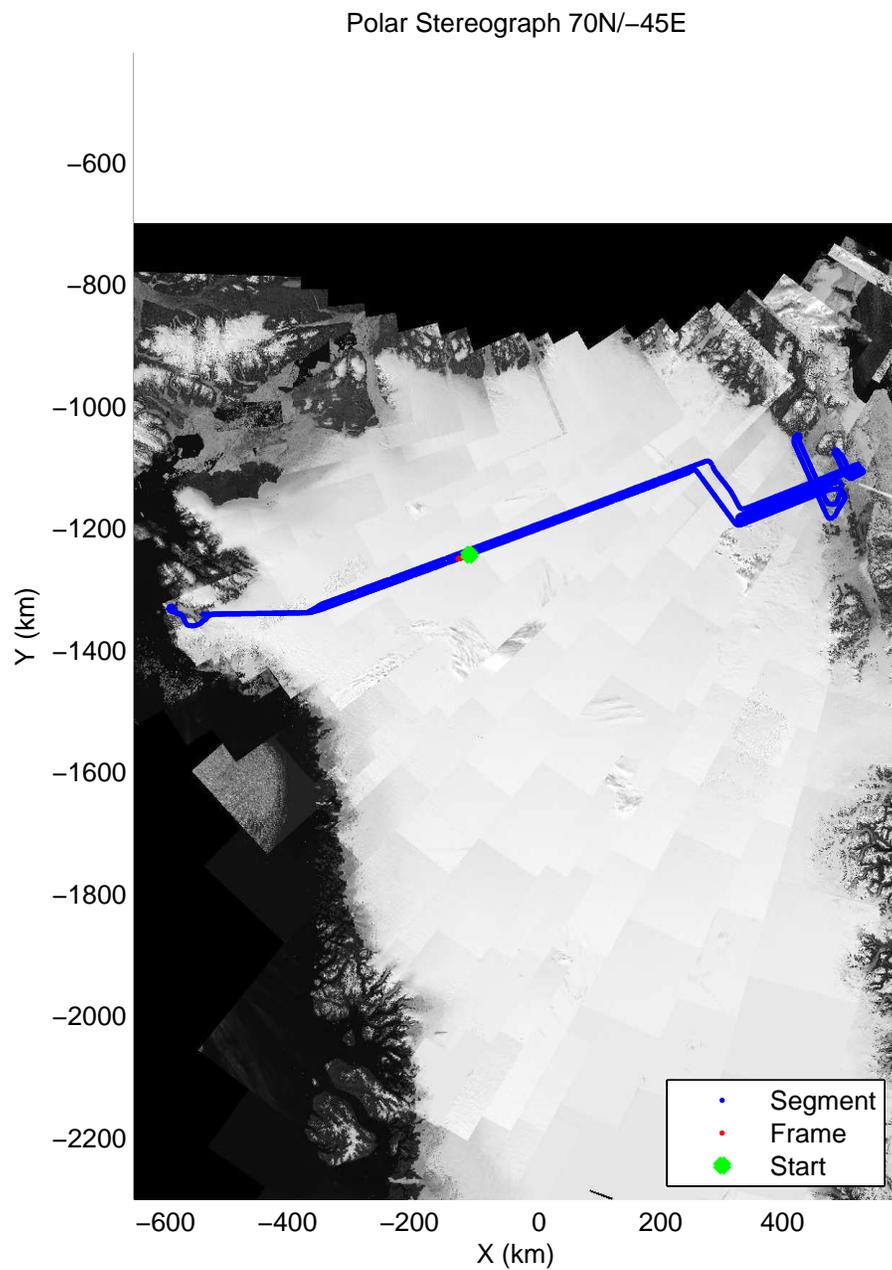
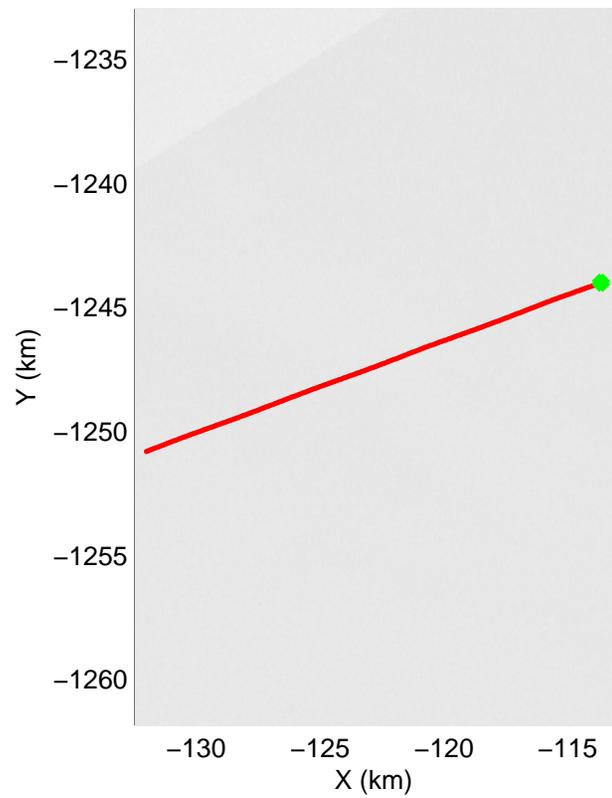
accum 2011_Greenland_P3: "NEIS 04" 20110502_01_148: 17:11:37.0 to 17:14:11.5 GPS






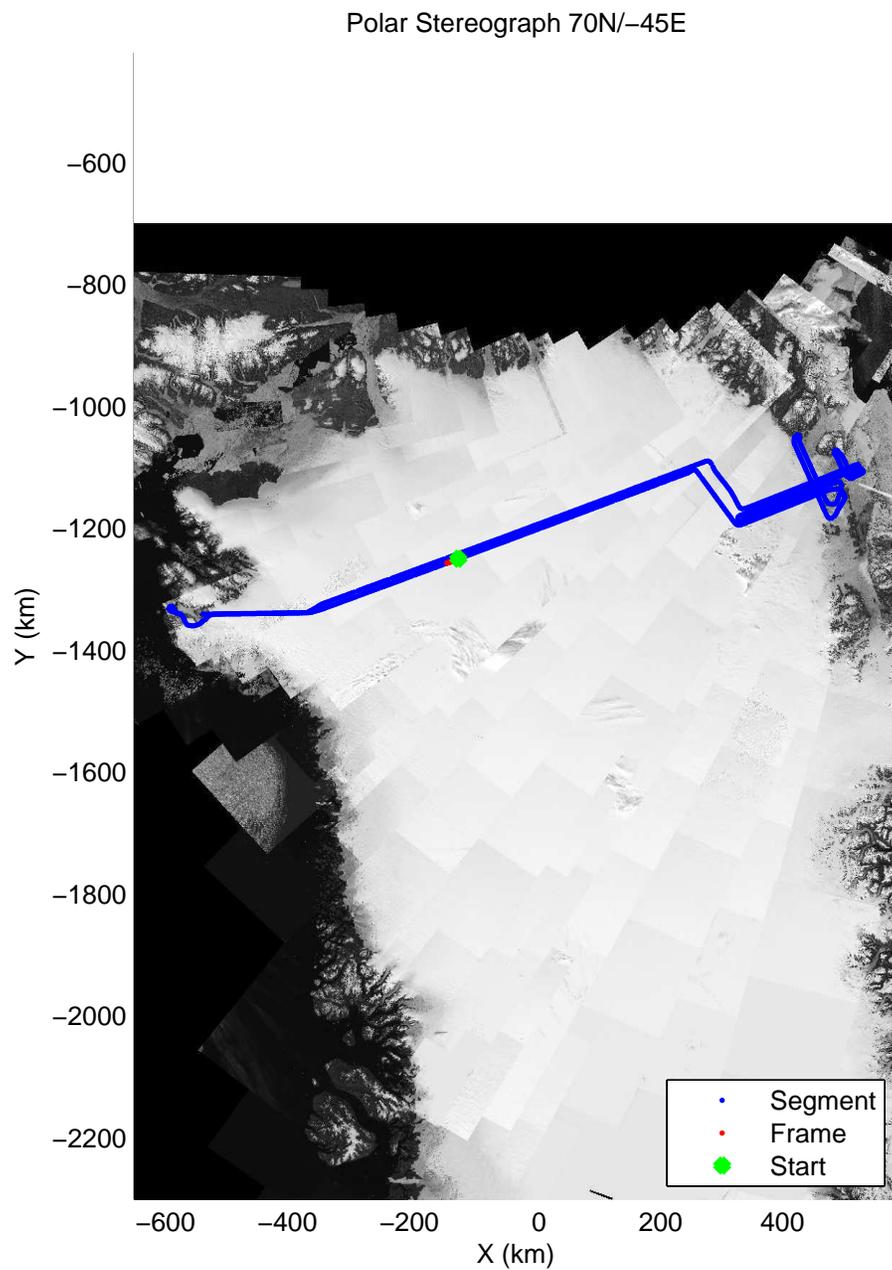
accum 2011_Greenland_P3: "NEIS 04" 20110502_01_149: 17:14:11.6 to 17:16:47.0 GPS






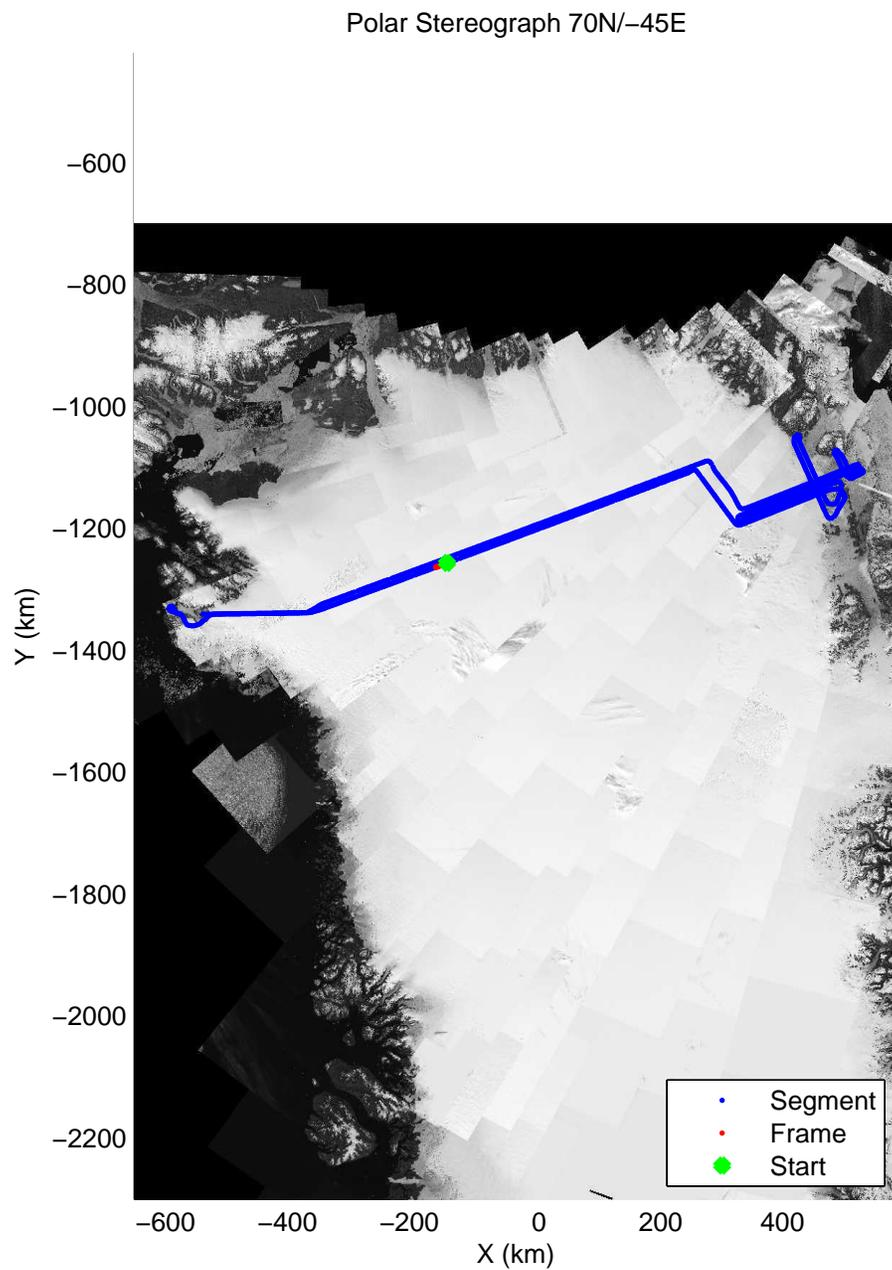
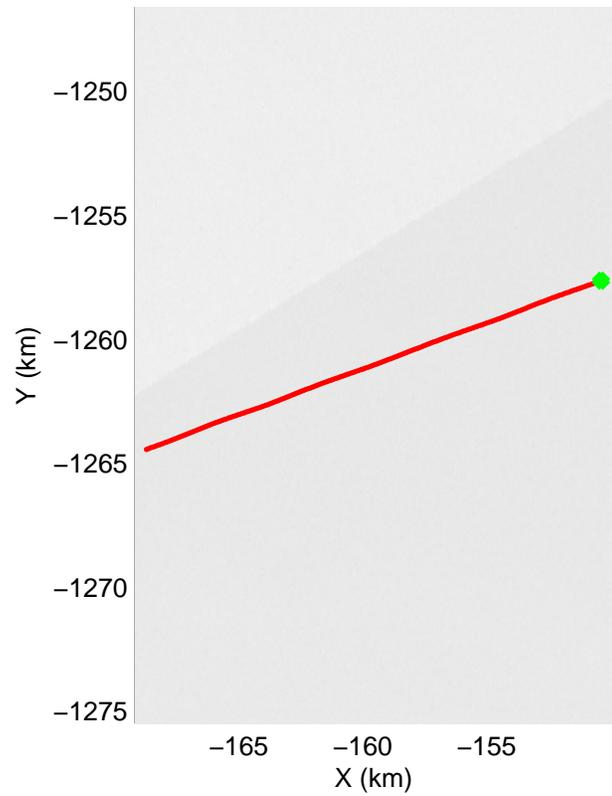
accum 2011_Greenland_P3: "NEIS 04" 20110502_01_150: 17:16:47.2 to 17:19:22.9 GPS






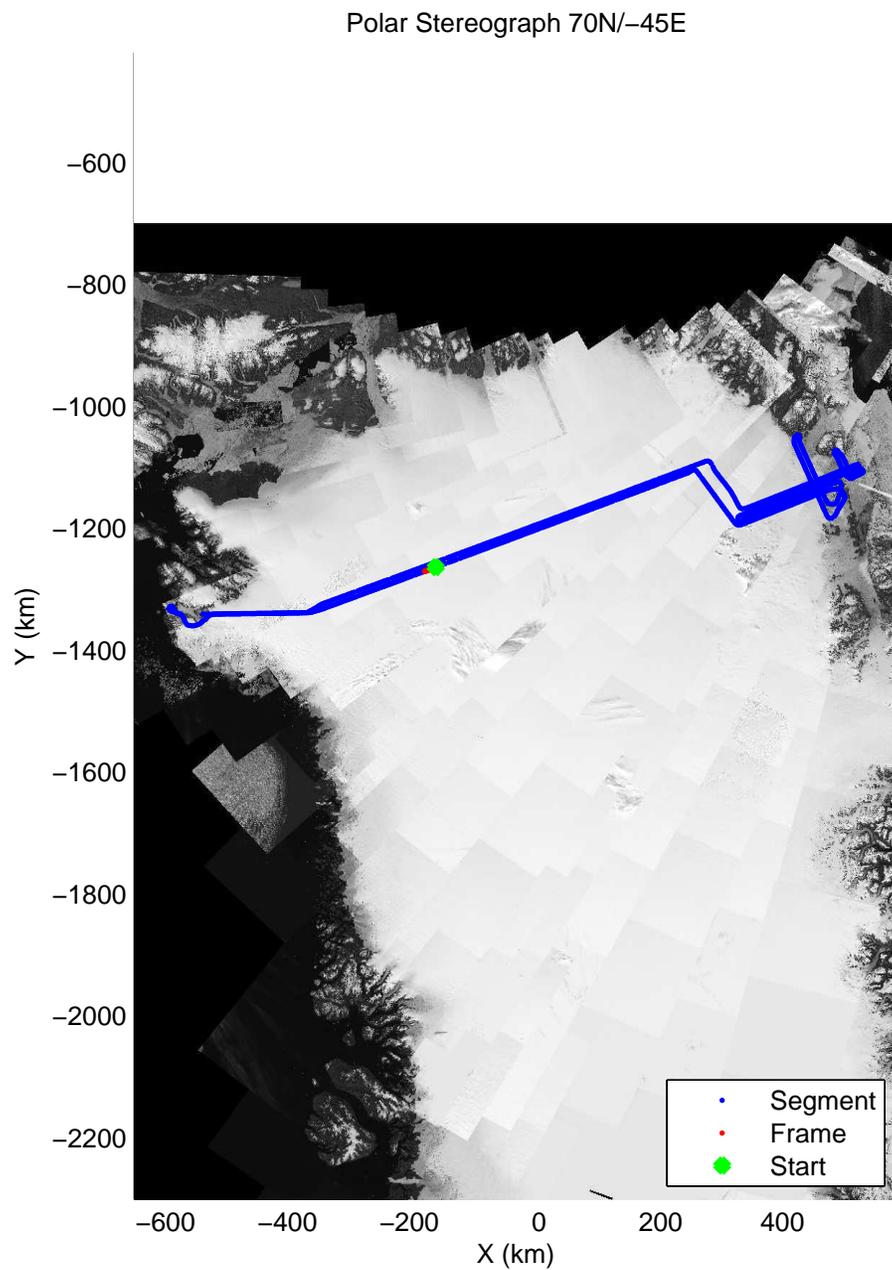
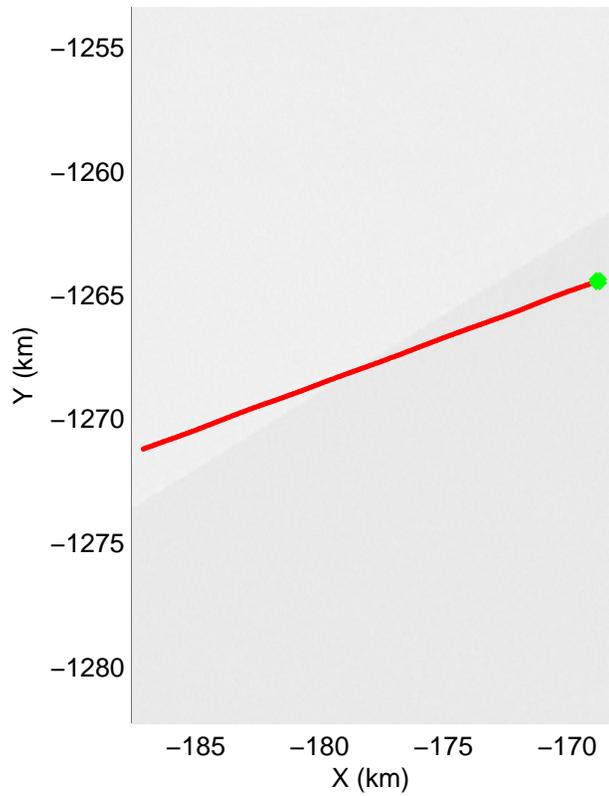
accum 2011_Greenland_P3: "NEIS 04" 20110502_01_151: 17:19:23.0 to 17:21:57.0 GPS






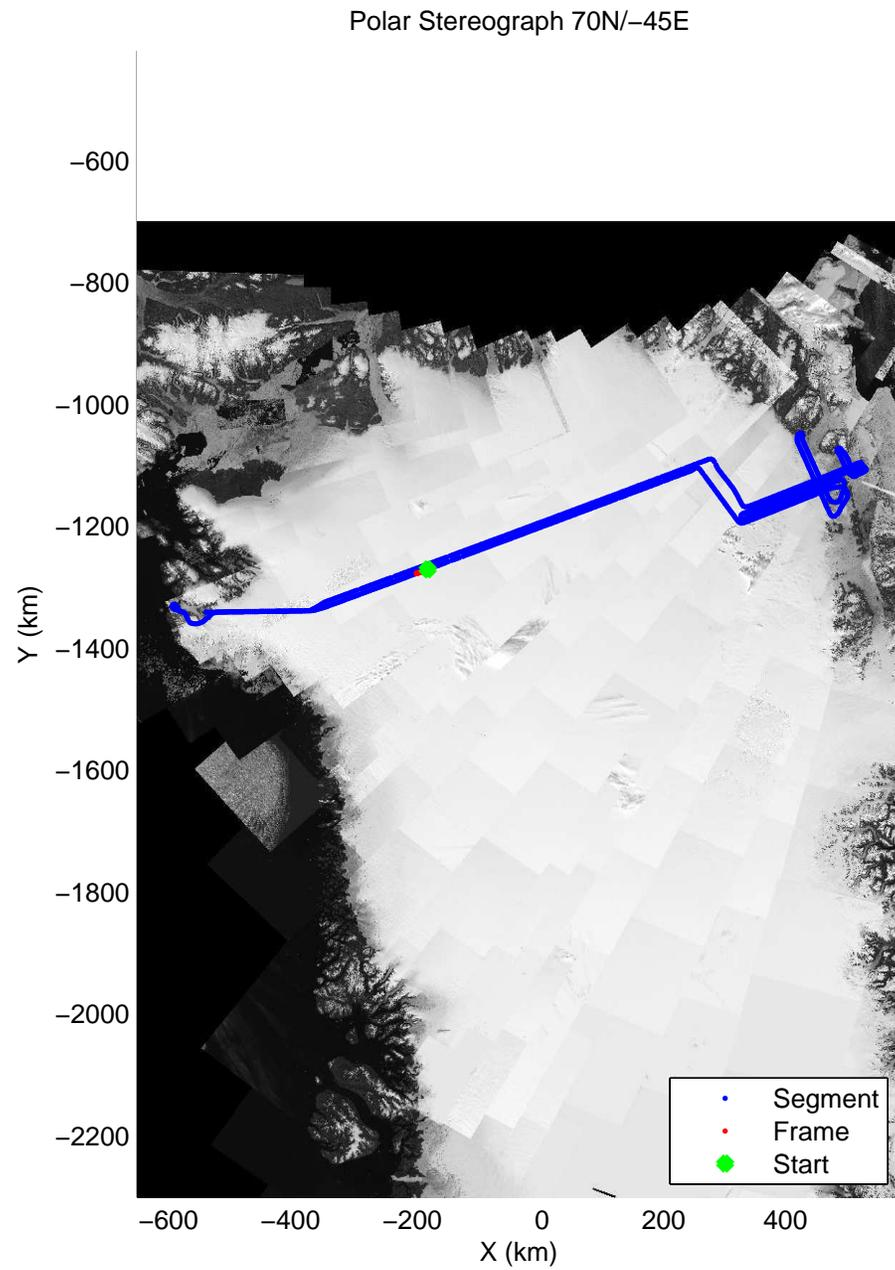
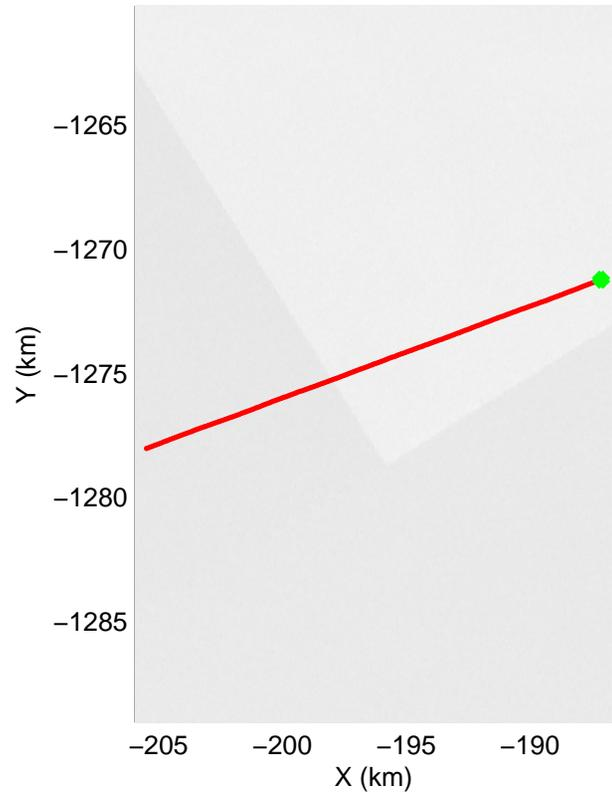

accum 2011_Greenland_P3: "NEIS 04" 20110502_01_152: 17:21:57.3 to 17:24:31.9 GPS






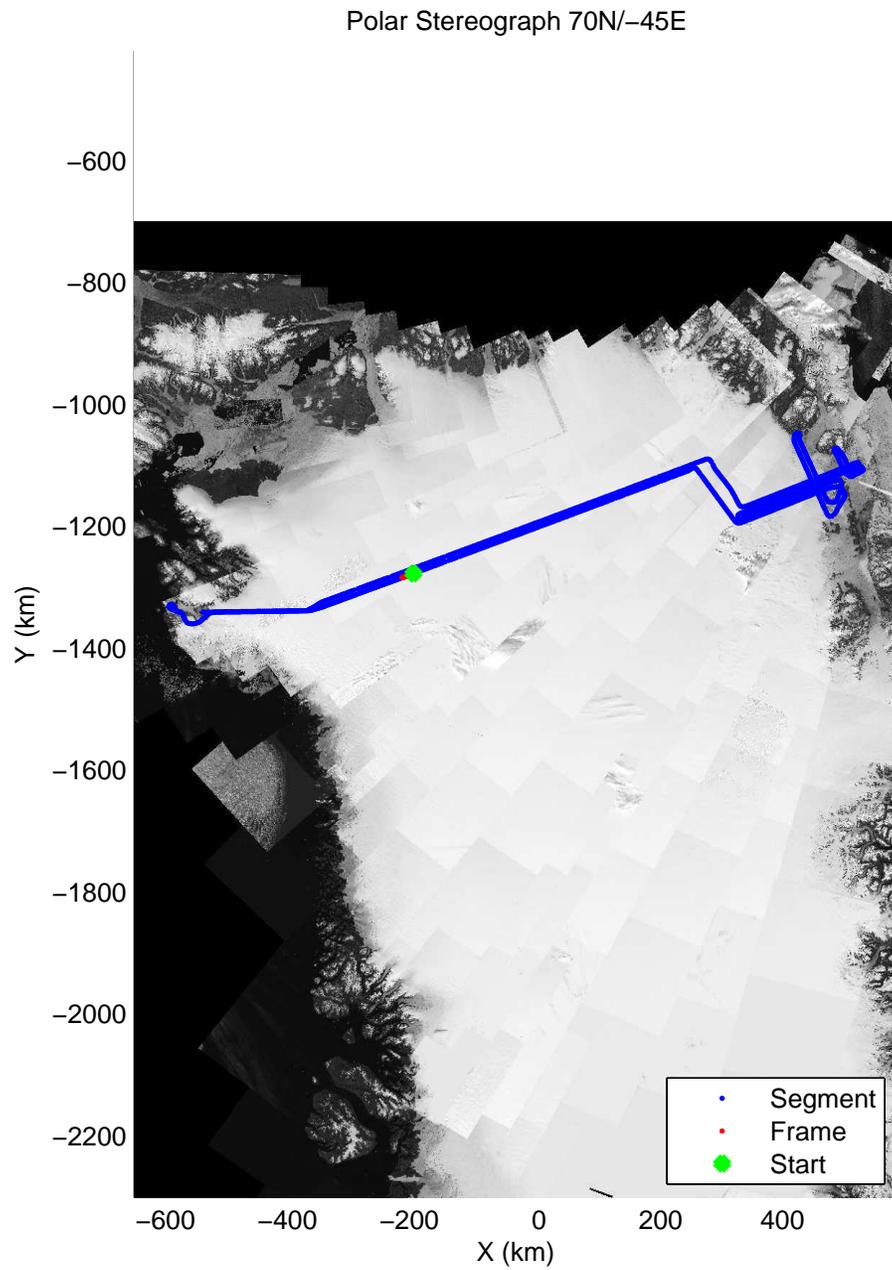
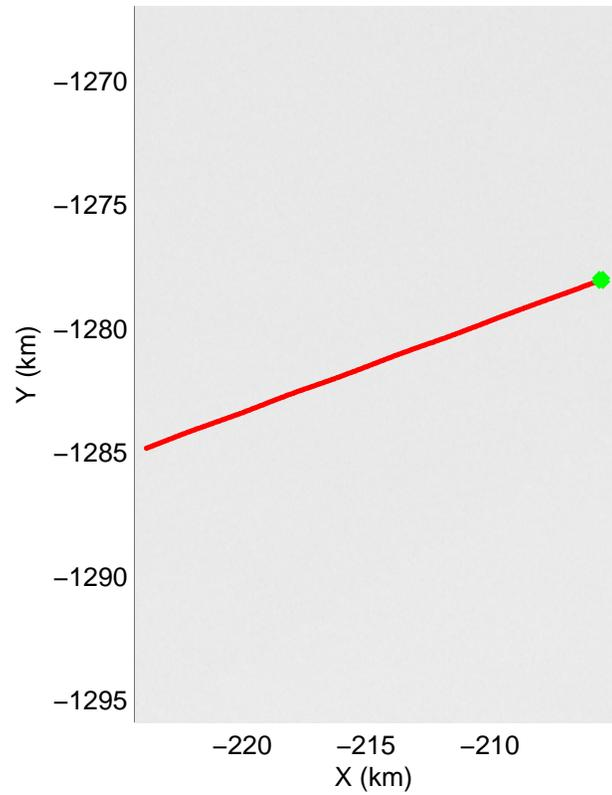

accum 2011_Greenland_P3: "NEIS 04" 20110502_01_153: 17:24:32.1 to 17:27:11.0 GPS






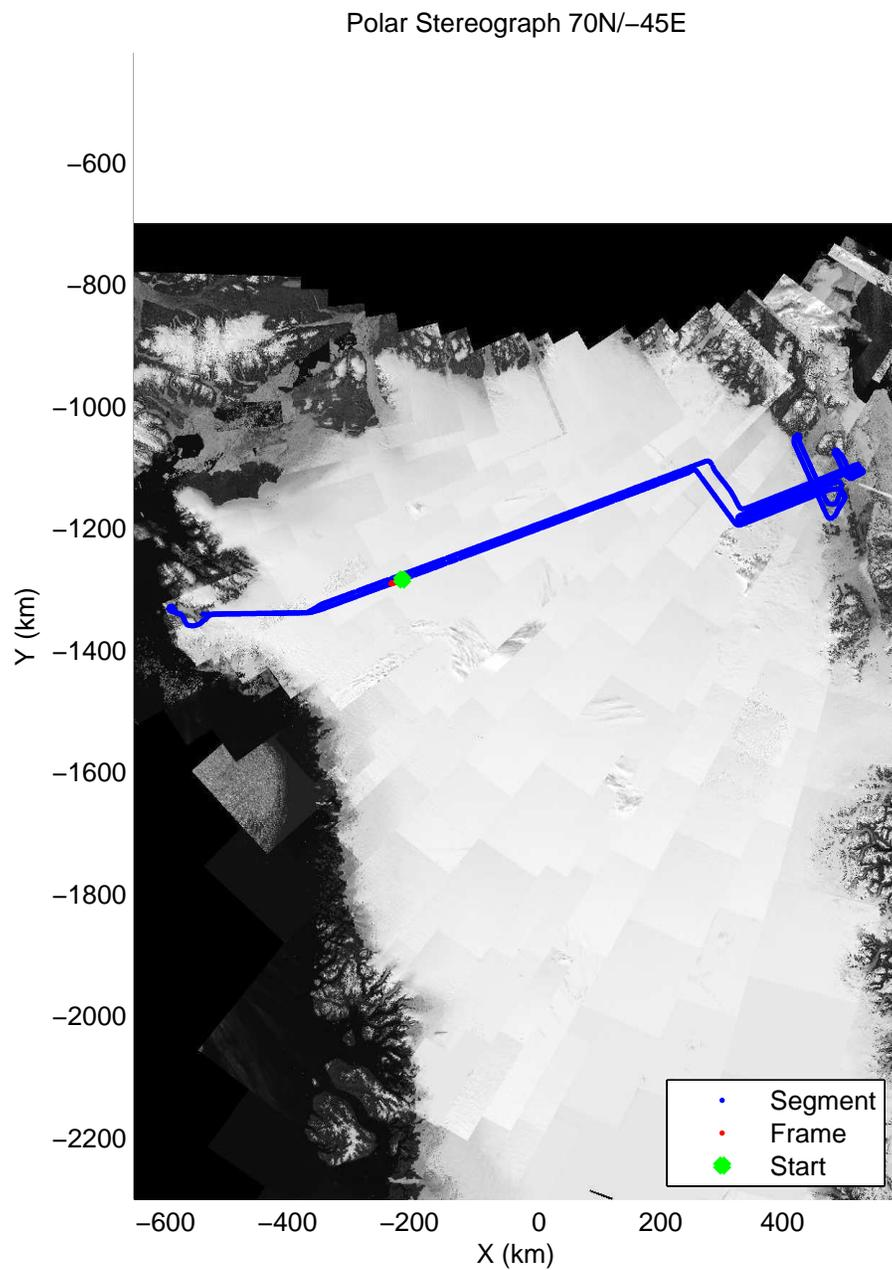
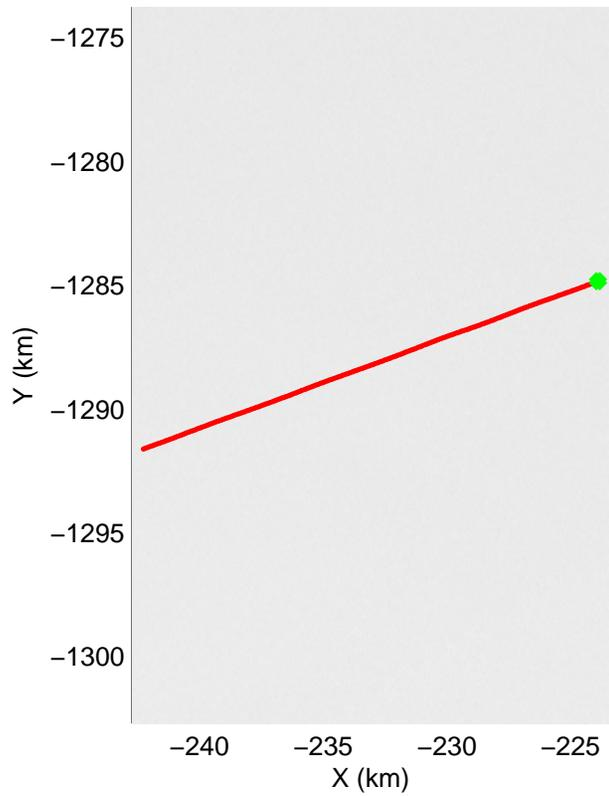
accum 2011_Greenland_P3: "NEIS 04" 20110502_01_154: 17:27:11.2 to 17:30:04.9 GPS






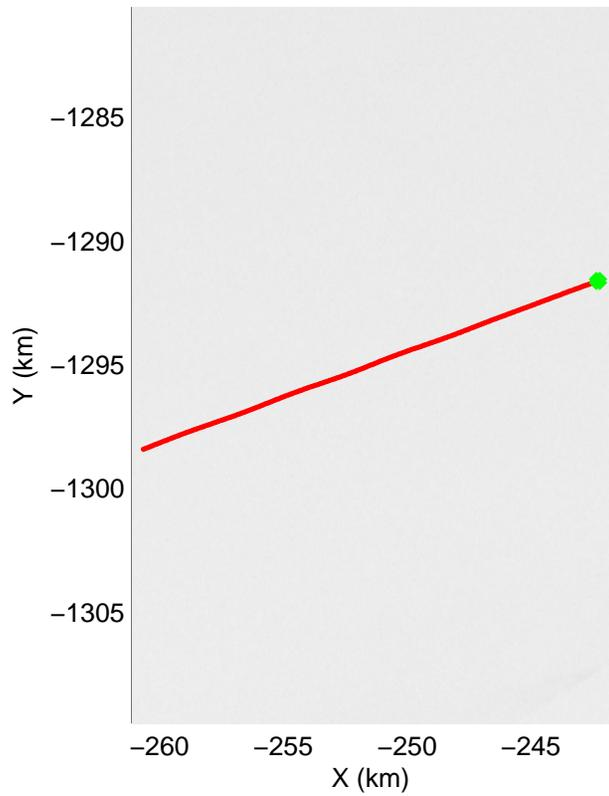
accum 2011_Greenland_P3: "NEIS 04" 20110502_01_155: 17:30:05.2 to 17:32:46.2 GPS



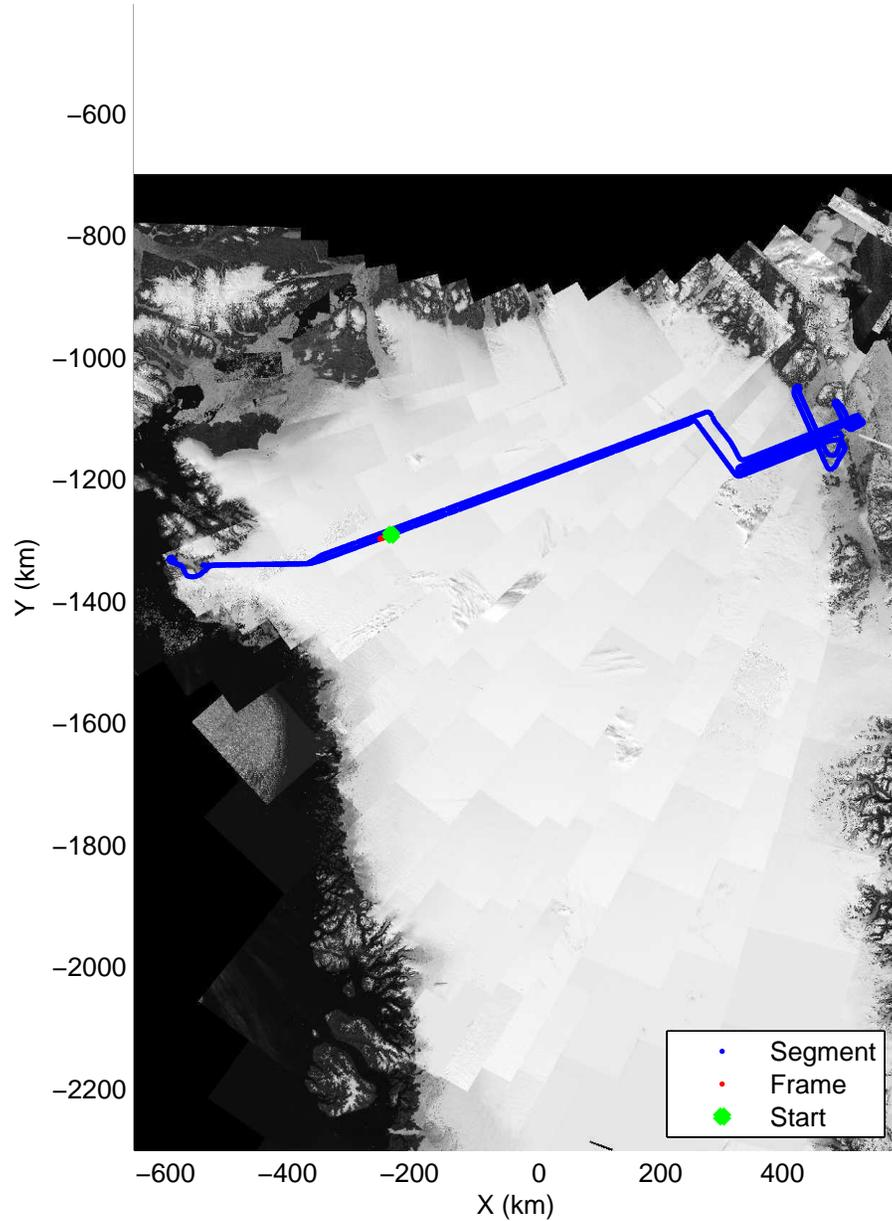


accum 2011_Greenland_P3: "NEIS 04" 20110502_01_156: 17:32:46.4 to 17:35:26.4 GPS




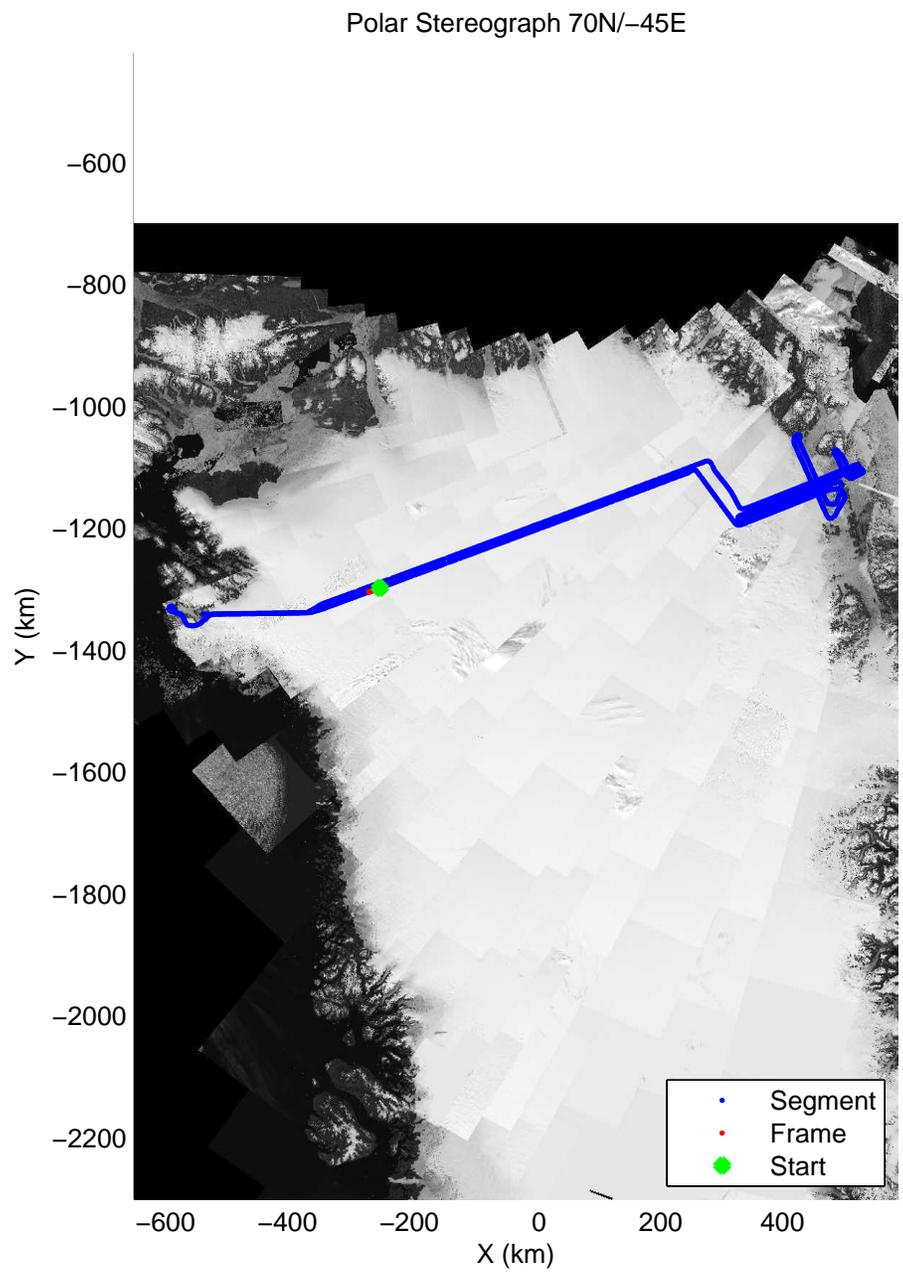
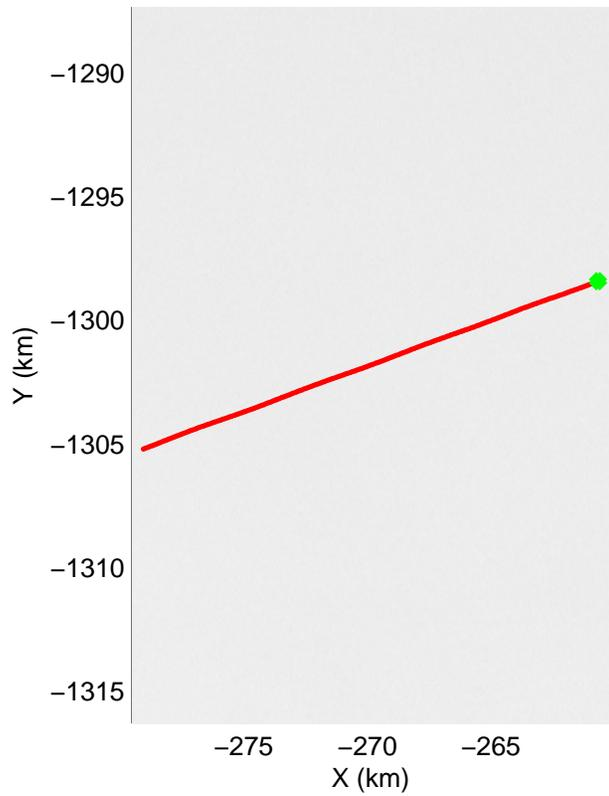


Polar Stereograph 70N/-45E




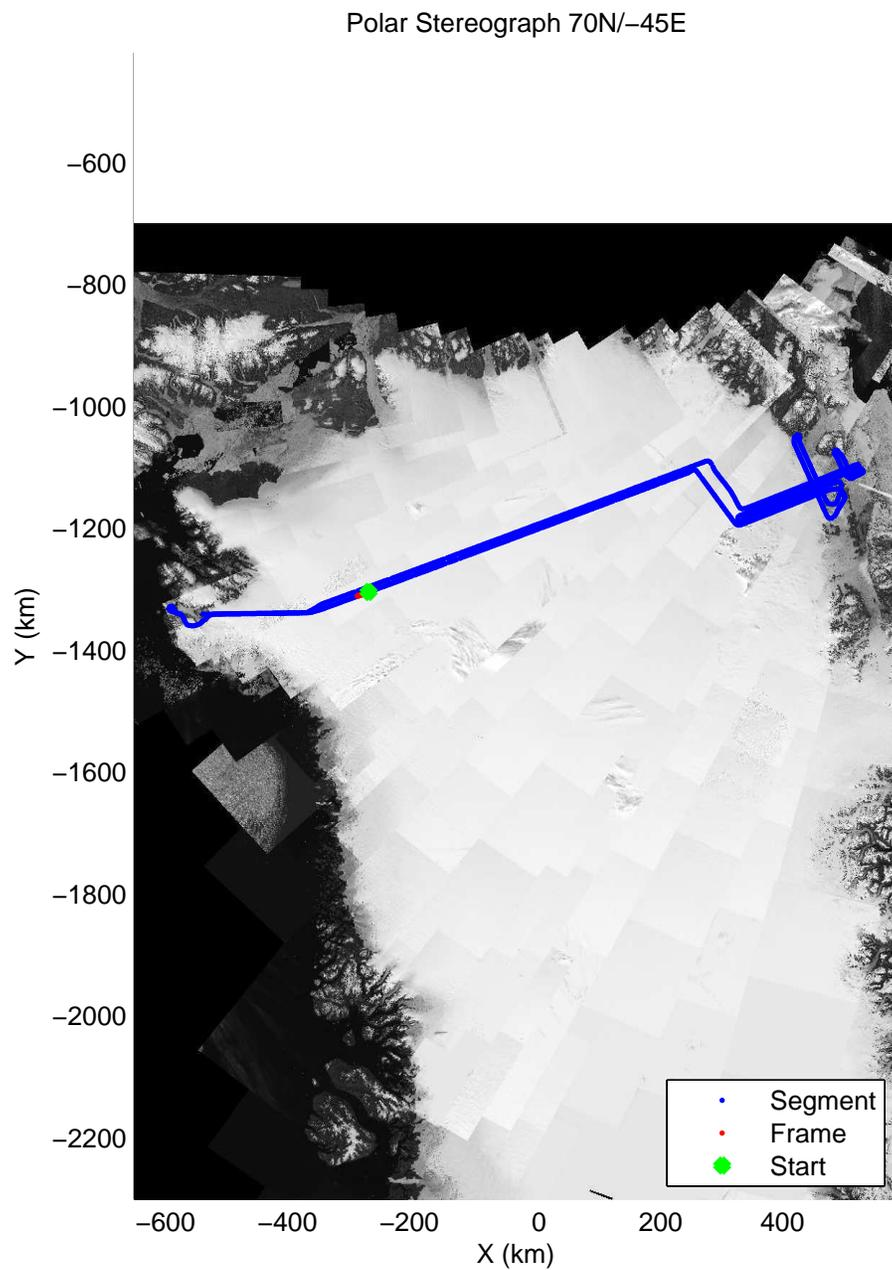
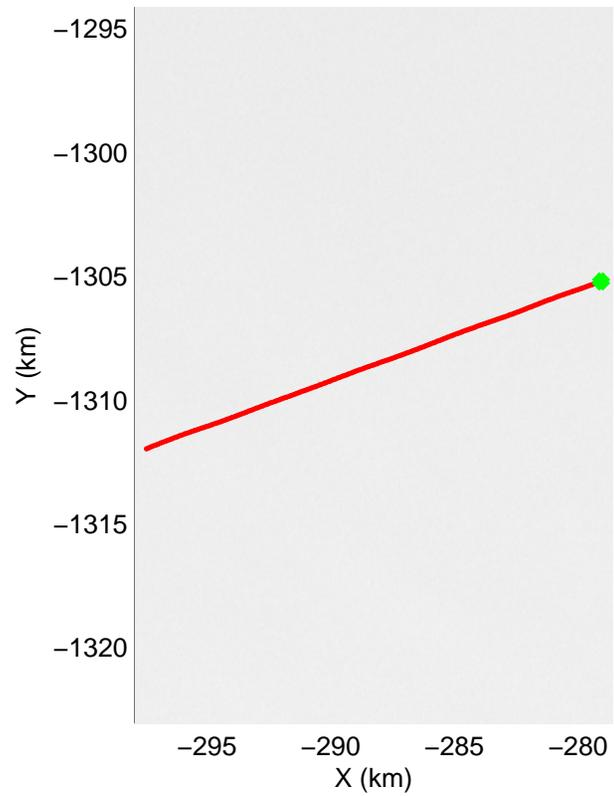
accum 2011_Greenland_P3: "NEIS 04" 20110502_01_157: 17:35:26.6 to 17:38:07.4 GPS






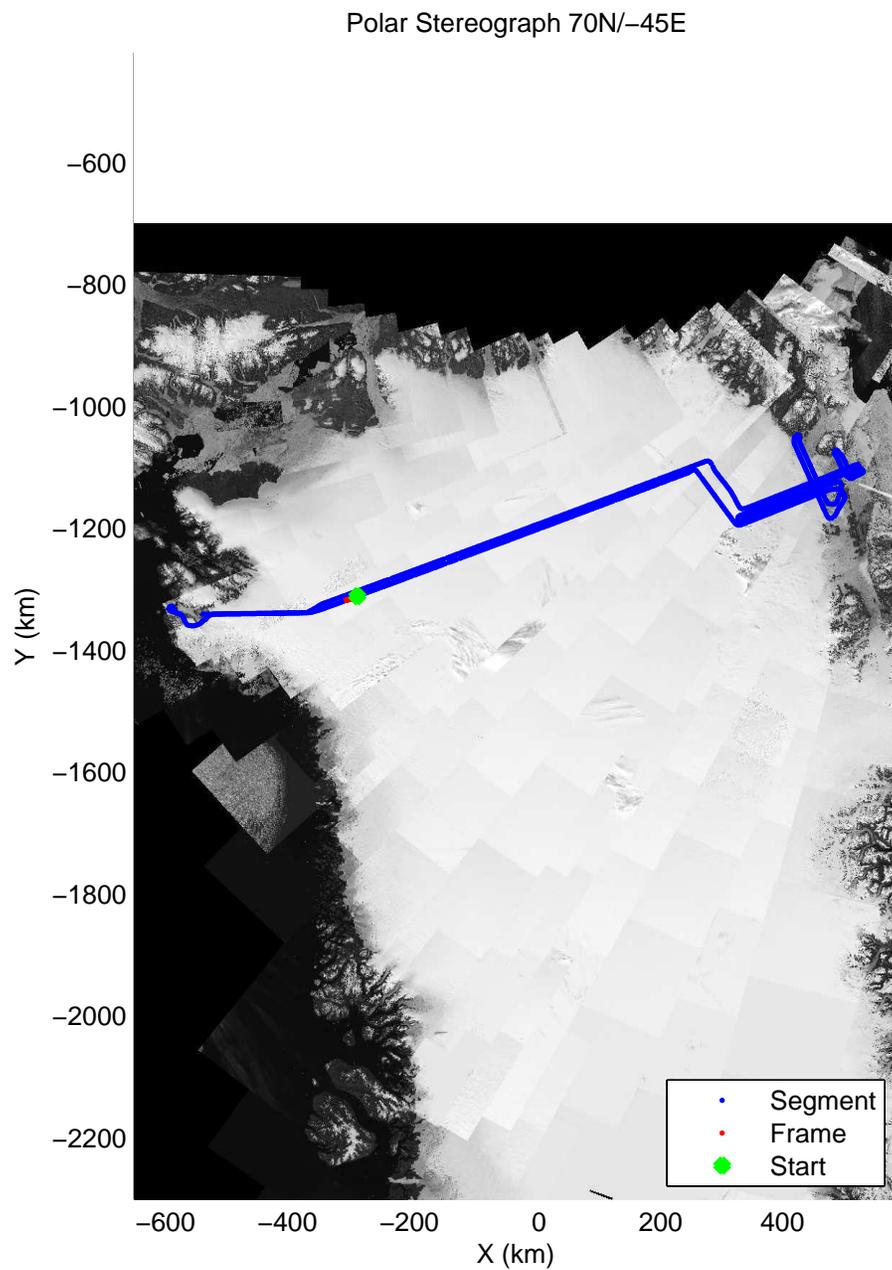
accum 2011_Greenland_P3: "NEIS 04" 20110502_01_158: 17:38:07.6 to 17:40:47.8 GPS






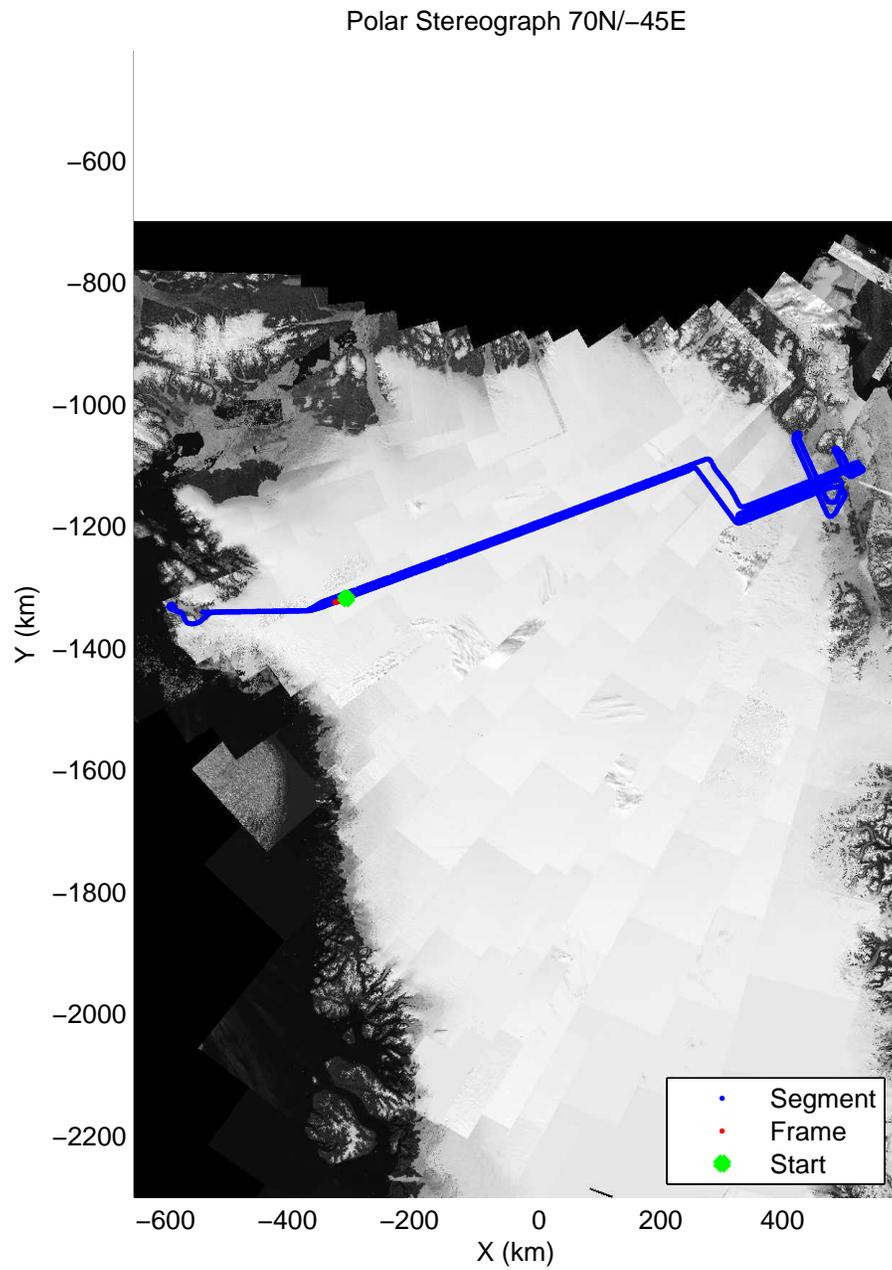
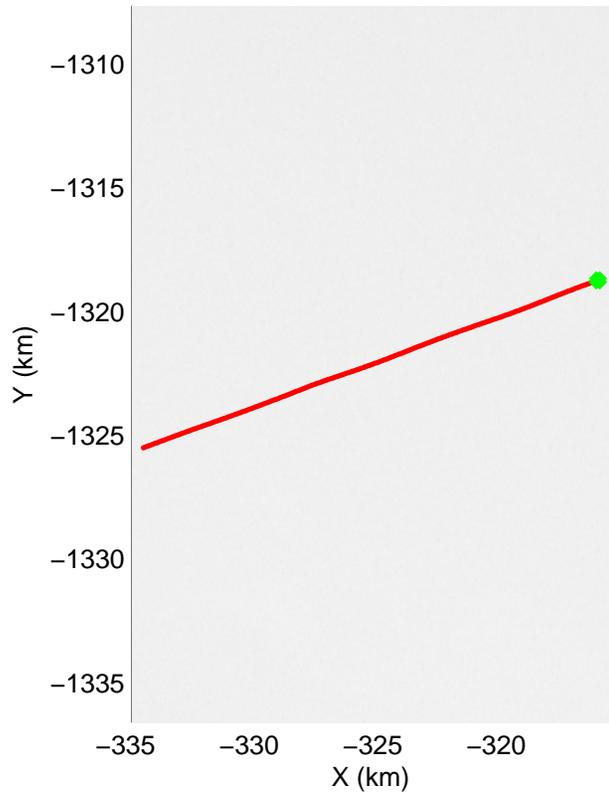

accum 2011_Greenland_P3: "NEIS 04" 20110502_01_159: 17:40:48.0 to 17:43:33.0 GPS






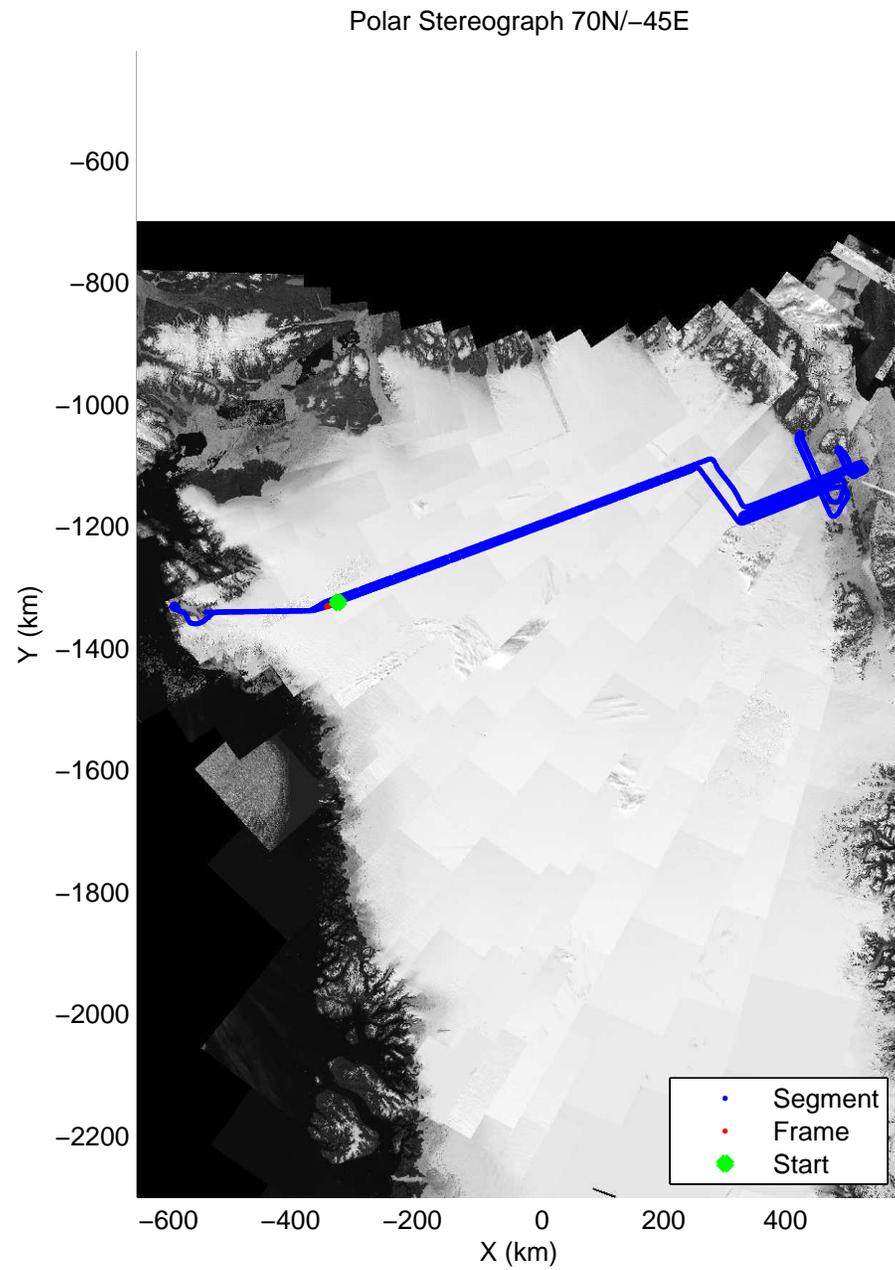
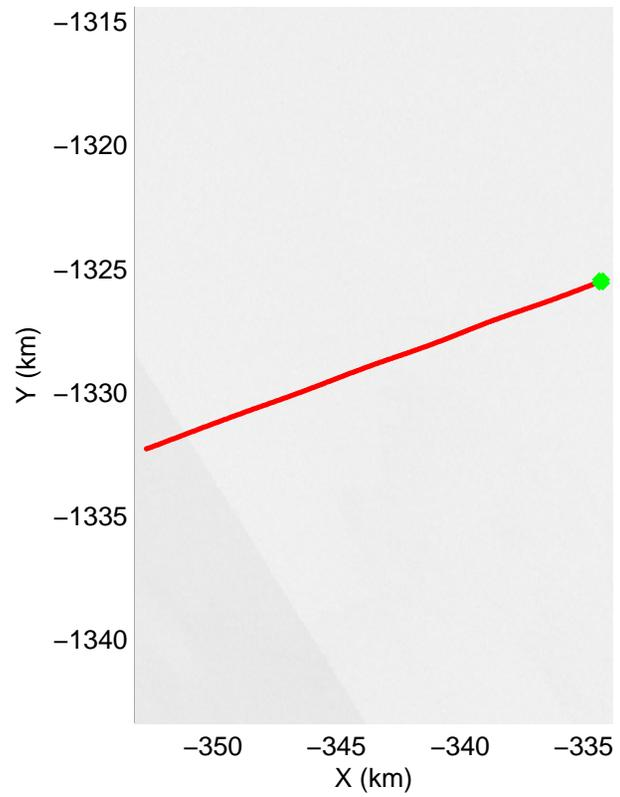

accum 2011_Greenland_P3: "NEIS 04" 20110502_01_160: 17:43:33.2 to 17:46:09.9 GPS






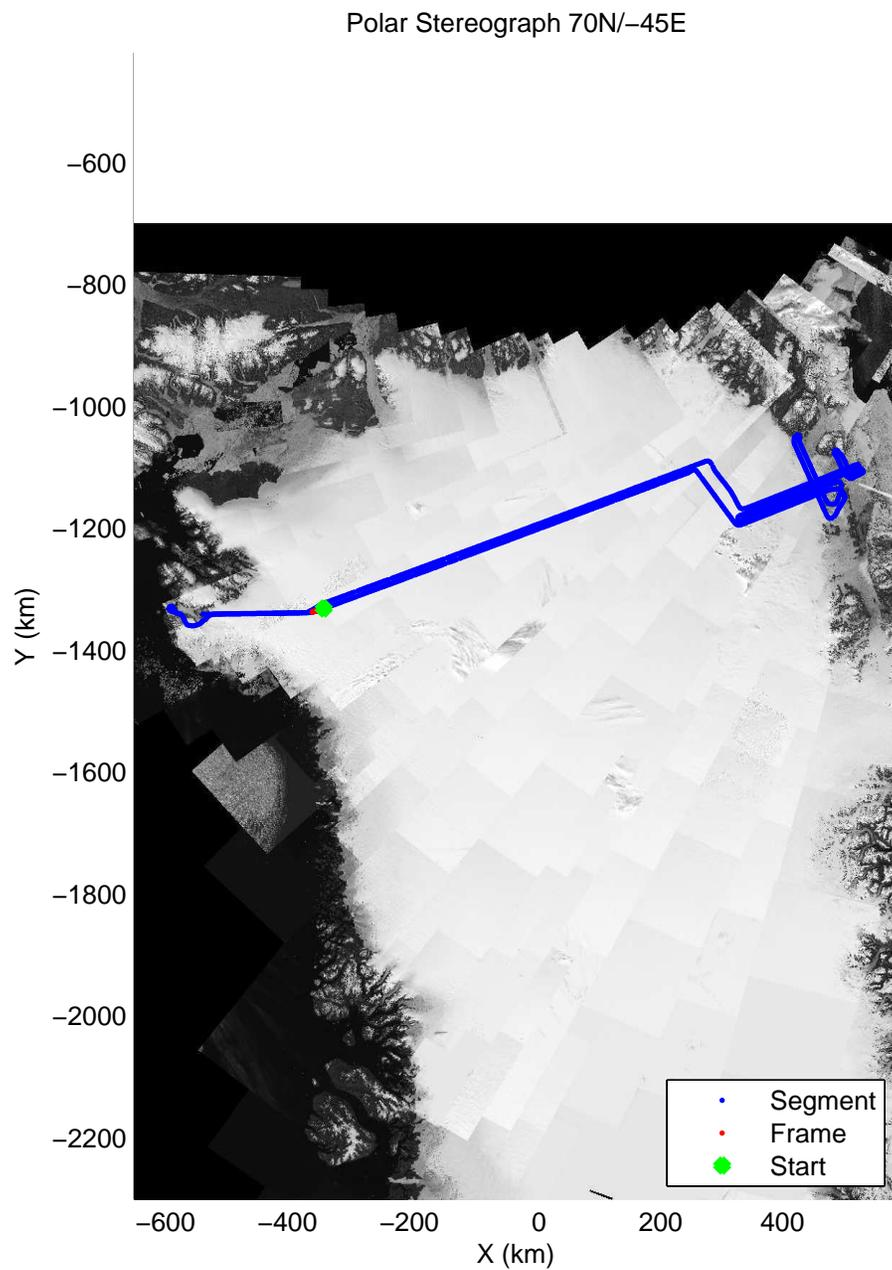
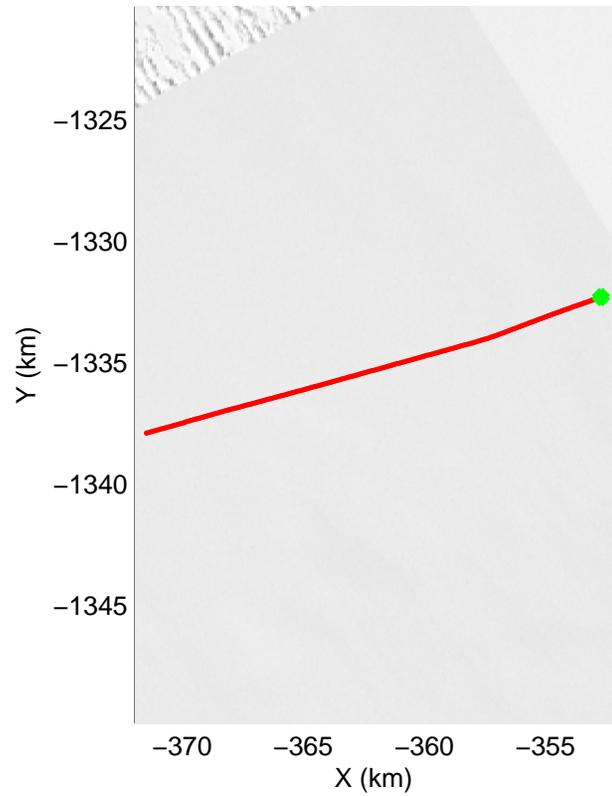
accum 2011_Greenland_P3: "NEIS 04" 20110502_01_161: 17:46:10.0 to 17:48:46.5 GPS






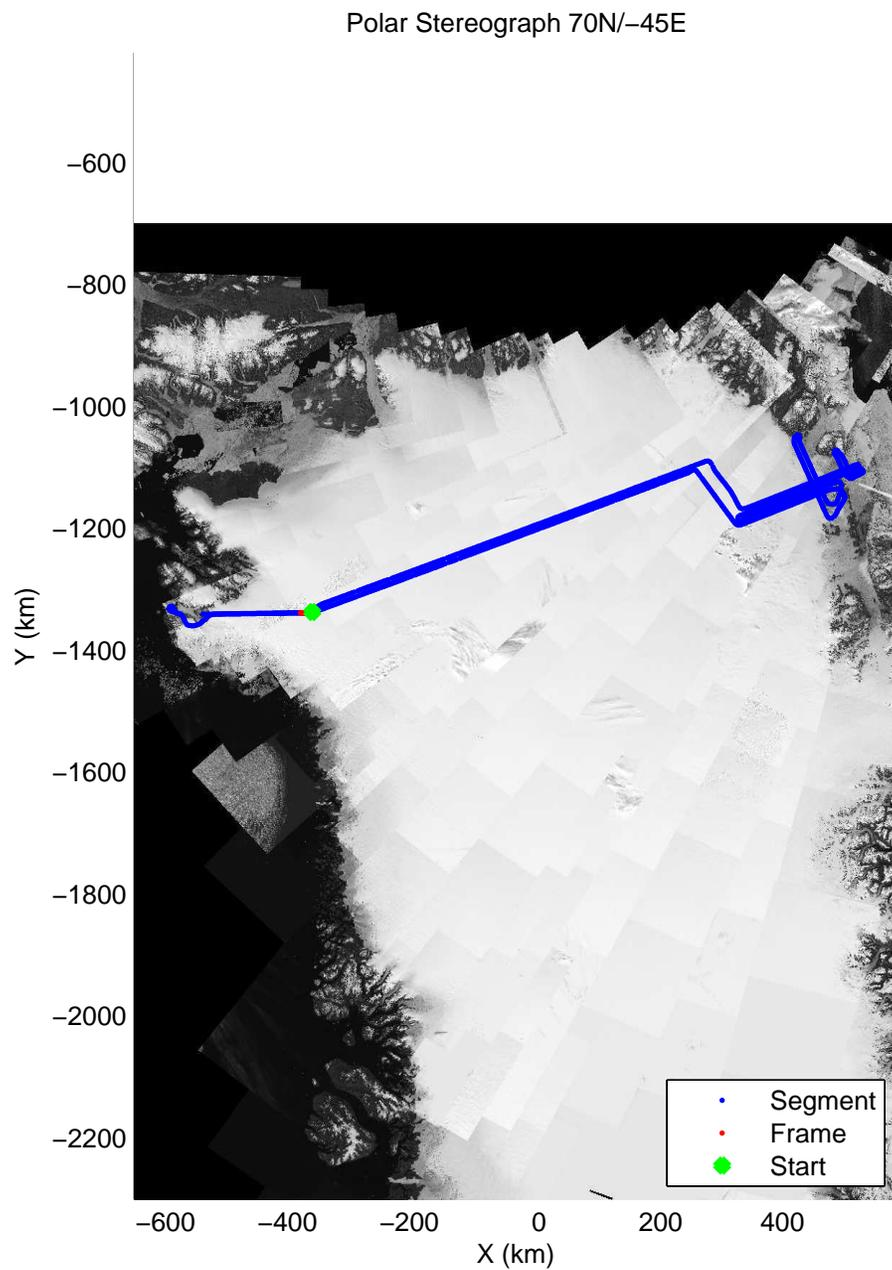
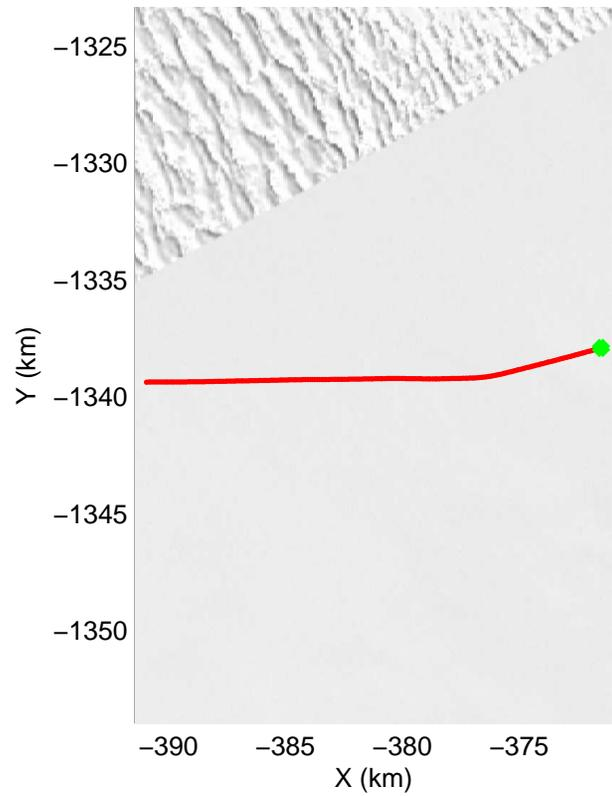
accum 2011_Greenland_P3: "NEIS 04" 20110502_01_162: 17:48:46.7 to 17:51:21.3 GPS






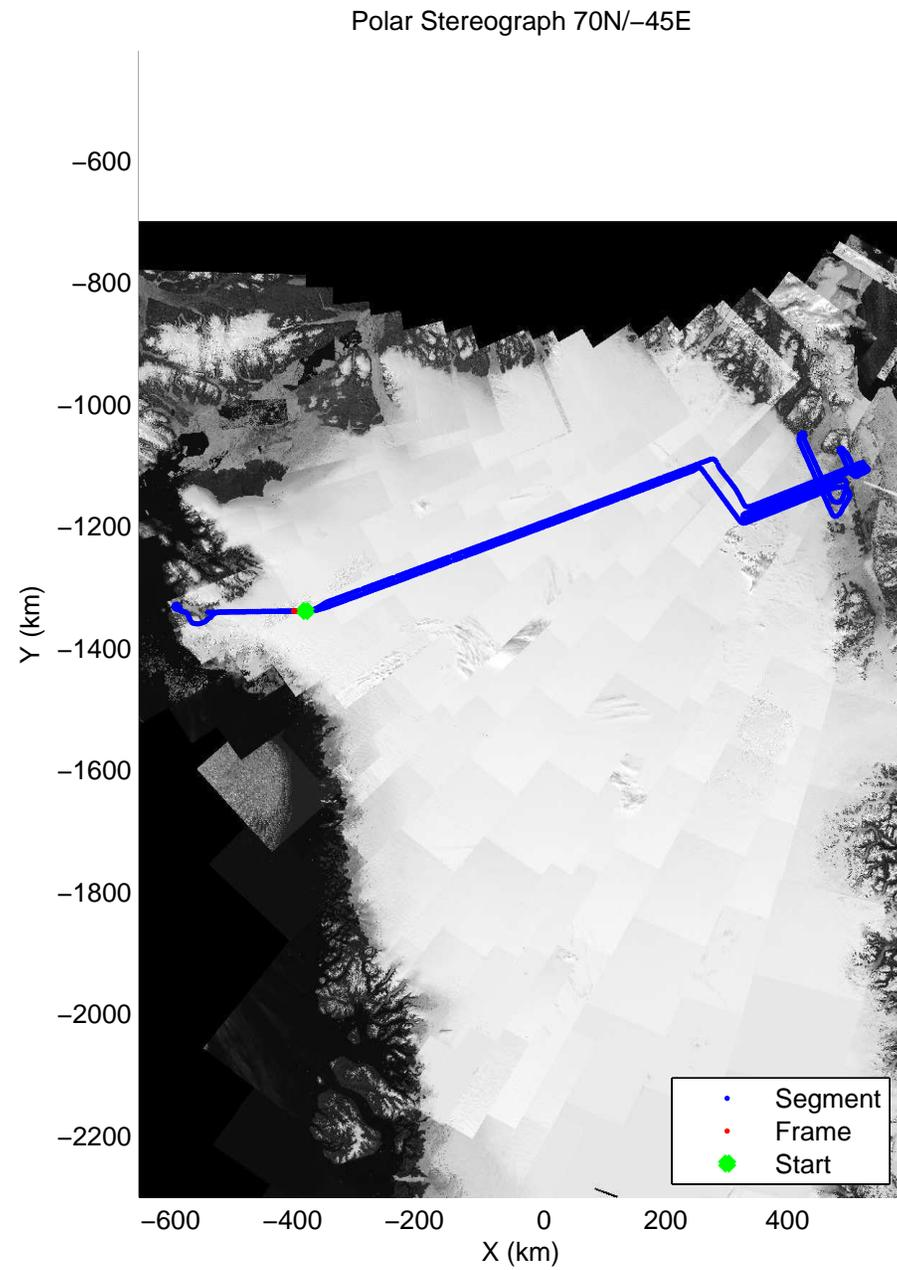
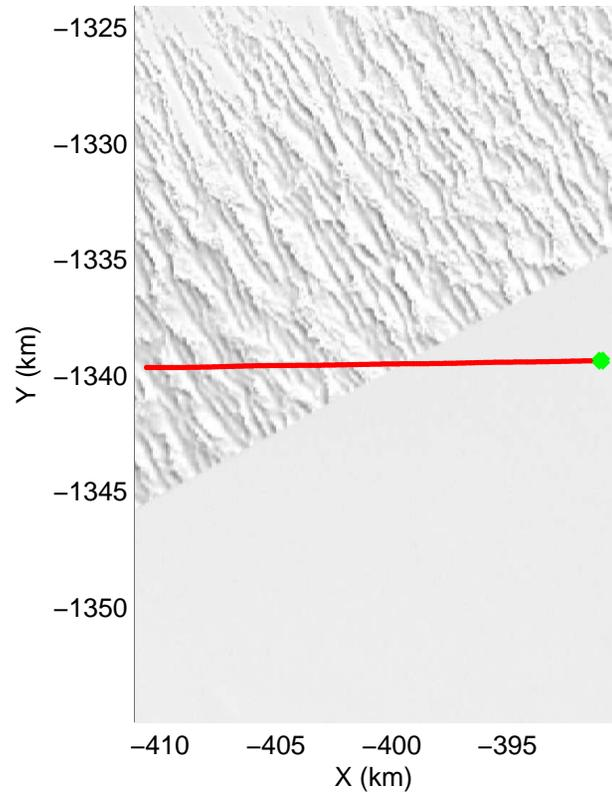

accum 2011_Greenland_P3: "NEIS 04" 20110502_01_163: 17:51:21.5 to 17:53:52.6 GPS






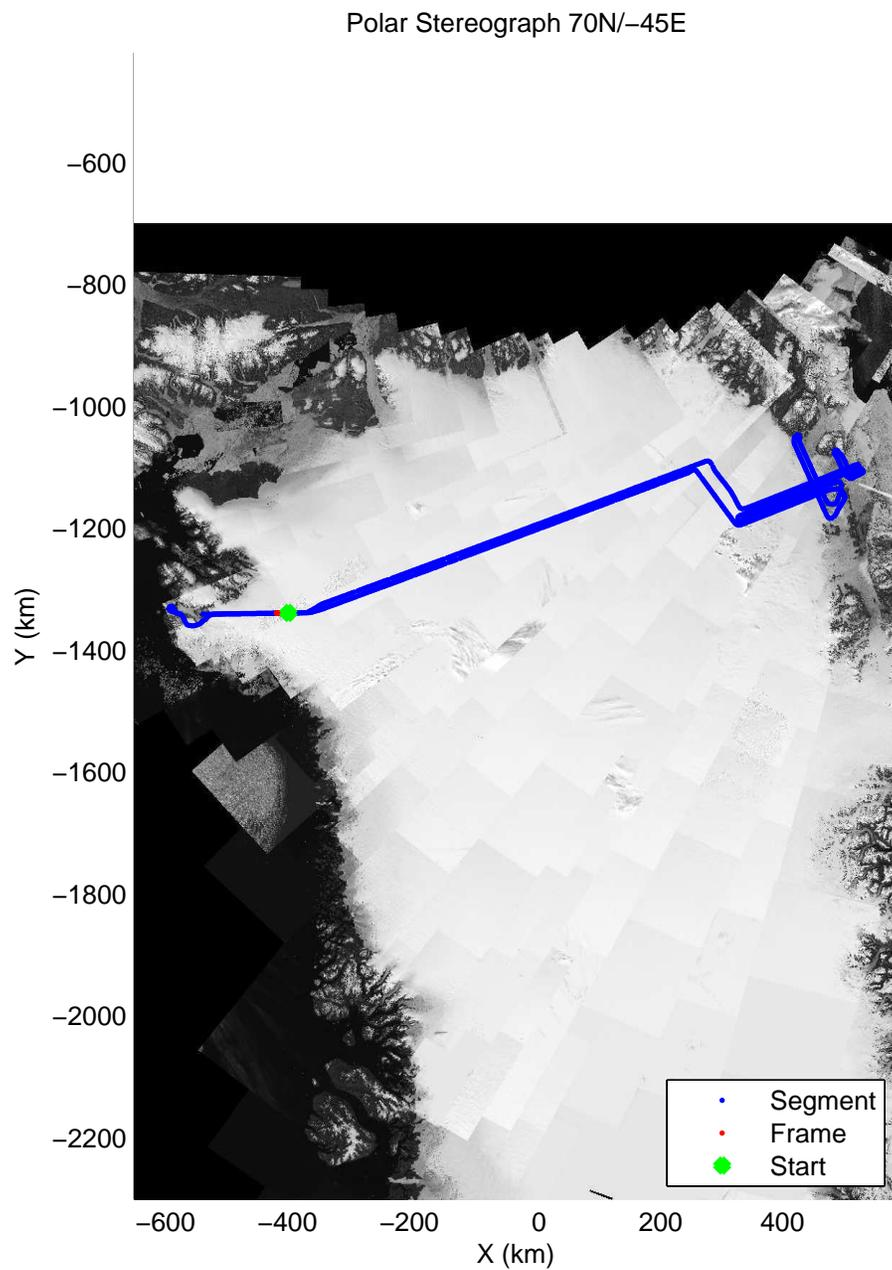
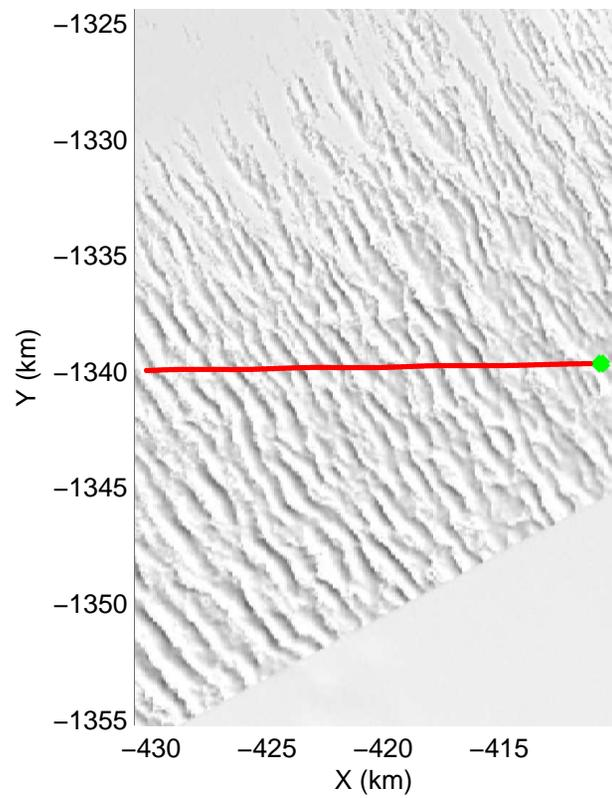
accum 2011_Greenland_P3: "NEIS 04" 20110502_01_164: 17:53:52.8 to 17:56:18.0 GPS






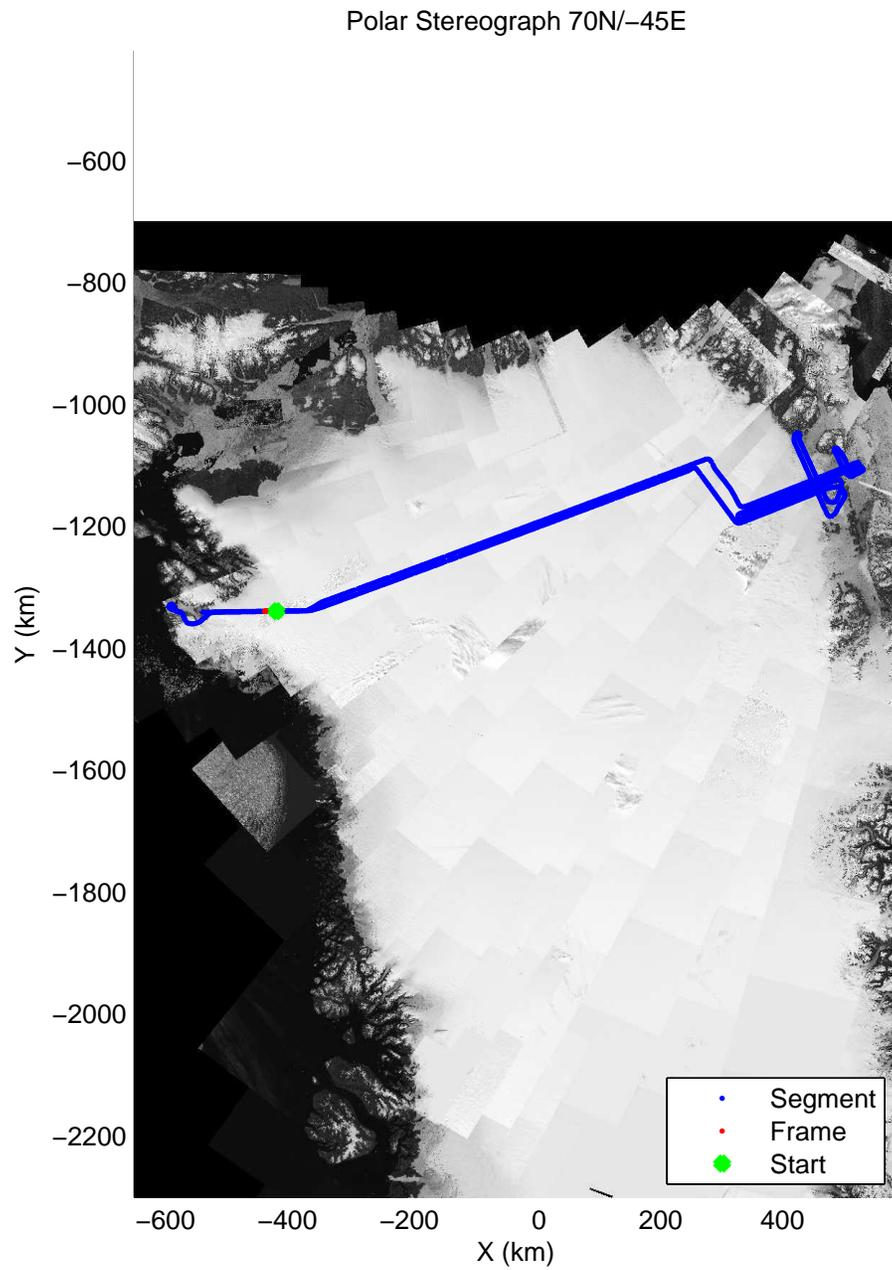


accum 2011_Greenland_P3: "NEIS 04" 20110502_01_165: 17:56:18.2 to 17:58:41.9 GPS






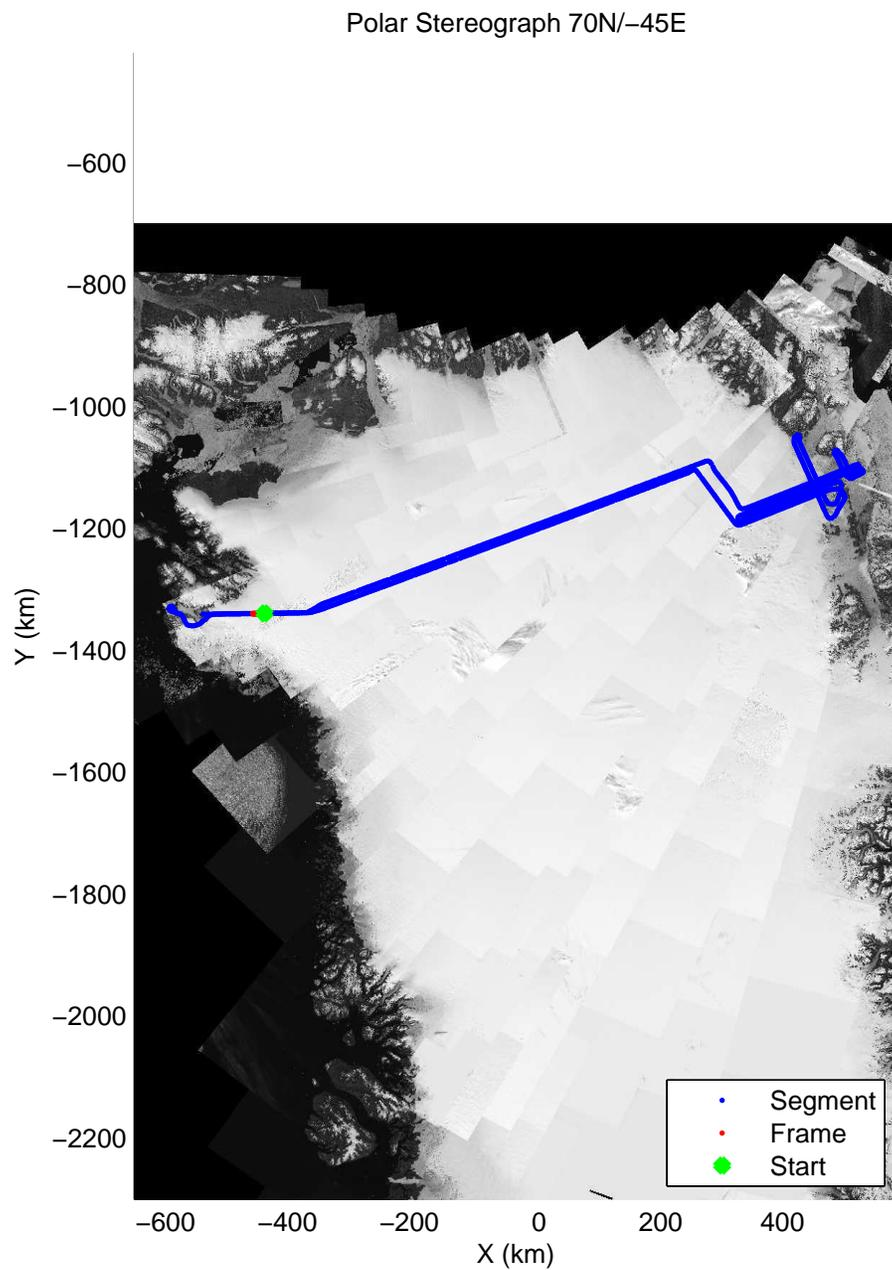
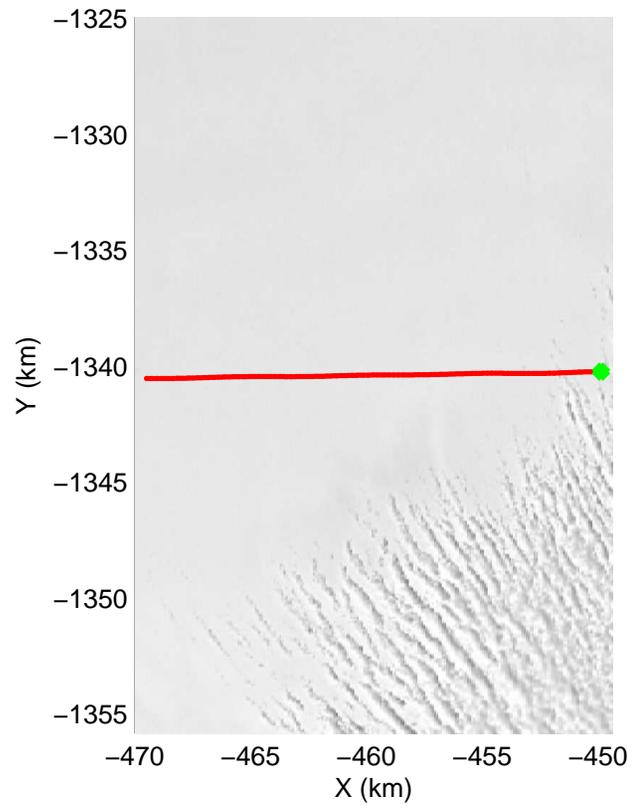
accum 2011_Greenland_P3: "NEIS 04" 20110502_01_166: 17:58:42.0 to 18:01:04.0 GPS






accum 2011_Greenland_P3: "NEIS 04" 20110502_01_167: 18:01:04.2 to 18:03:22.8 GPS




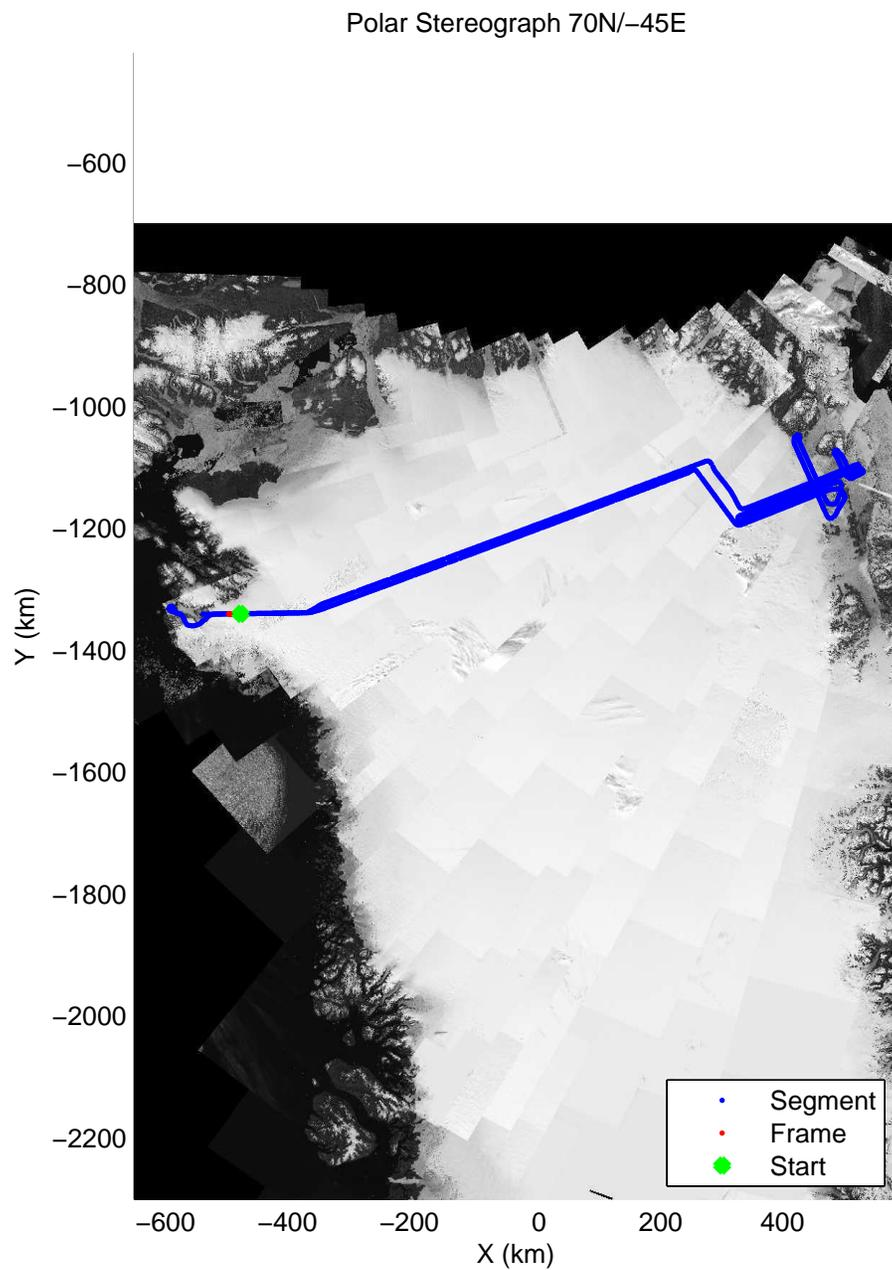
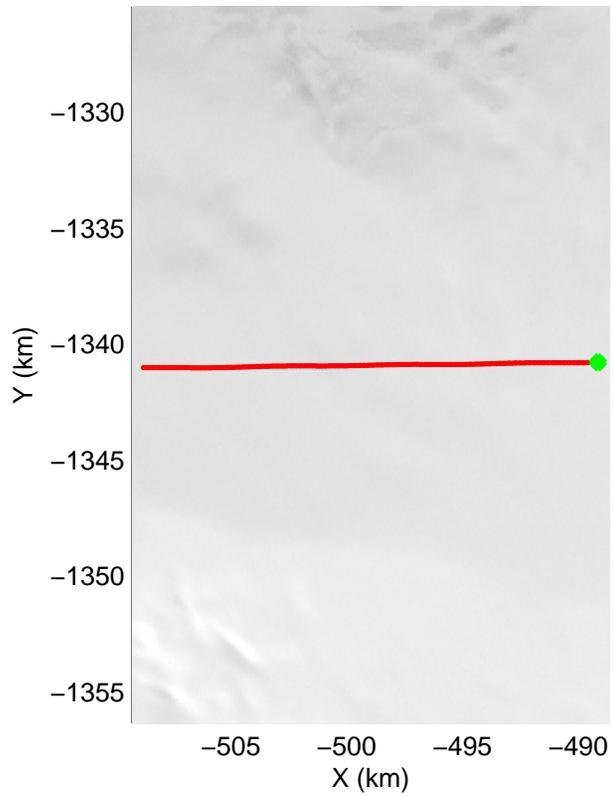


accum 2011_Greenland_P3: "NEIS 04" 20110502_01_168: 18:03:23.0 to 18:05:41.6 GPS





accum 2011_Greenland_P3: "NEIS 04" 20110502_01_169: 18:05:41.8 to 18:08:00.6 GPS



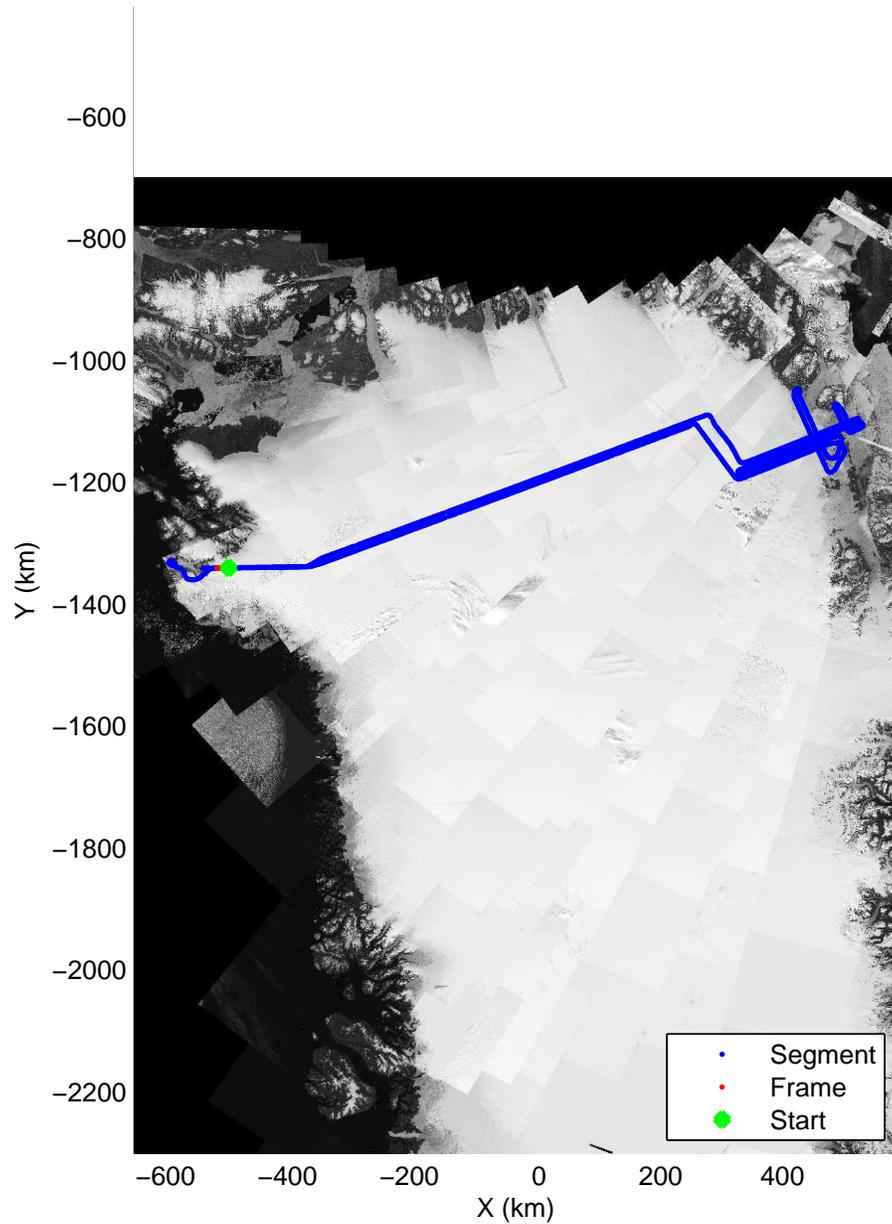


accum 2011_Greenland_P3: "NEIS 04" 20110502_01_170: 18:08:00.8 to 18:10:20.2 GPS




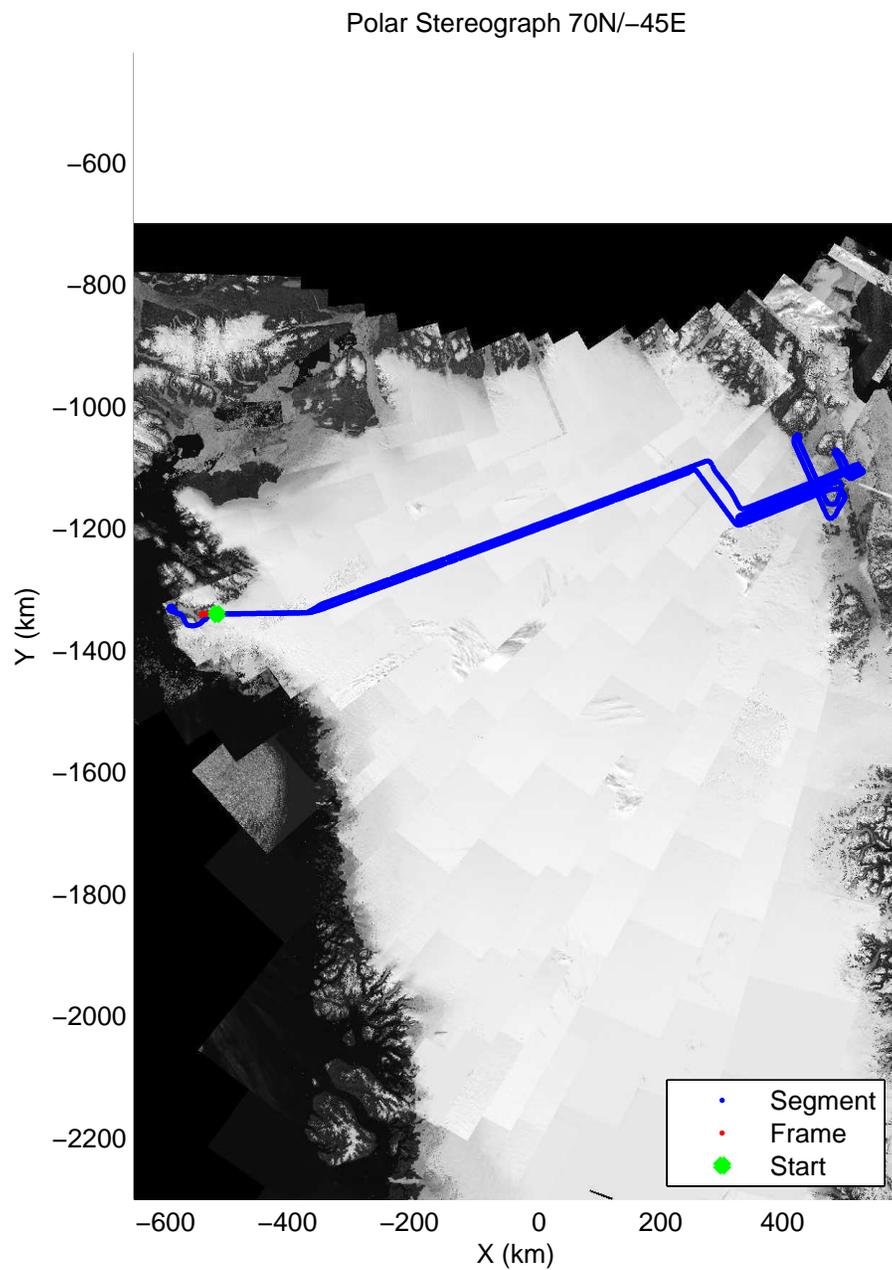



Polar Stereograph 70N/-45E



accum 2011_Greenland_P3: "NEIS 04" 20110502_01_171: 18:10:20.3 to 18:12:42.4 GPS





accum 2011_Greenland_P3: "NEIS 04" 20110502_01_172: 18:12:42.6 to 18:16:10.3 GPS

